

Caples Ecological Restoration





Rx/Wildfire

2019

SIERRA NEVADA 19-1565 A Nof 20^R V A N C Y

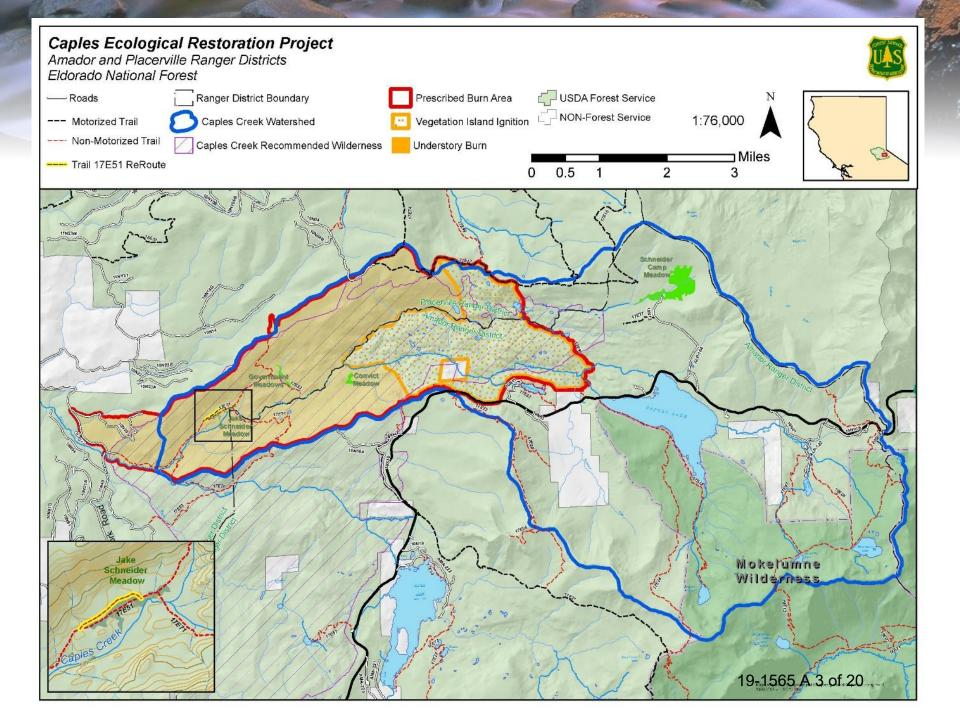
The Legacy of Fire Suppression

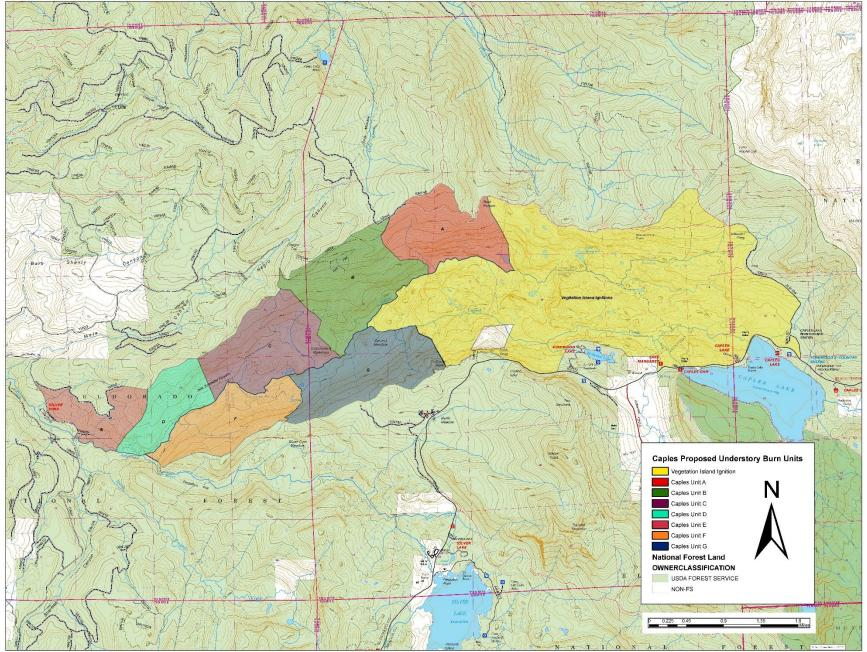


Caples Creek Watershed 1899 Historic (Desired) Conditions

Caples Creek Watershed 2014 Heavy Understory and Dense Timber








19-1565 A 4 of 20

Pre-Burn conditions

Abundant dead and downed trees, small trees and ladder fuels.





LEGACY TREES 400 -700 year old with > 40" dbh




7



Post Fire Conditions



9





Natural Condition Healthy Forest

19-1565 A 12 of 20

Post Fire Condition Area Thinned Before Burning

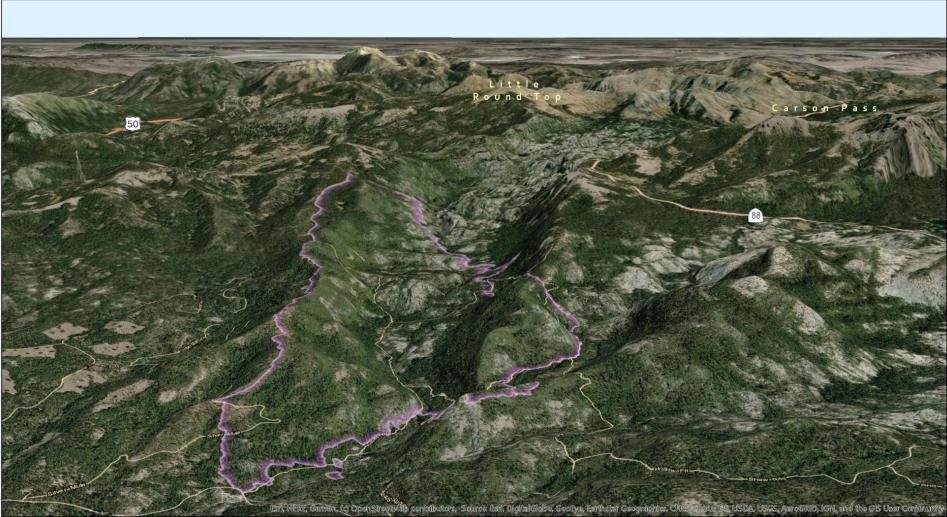


Legacy Trees Post Fire



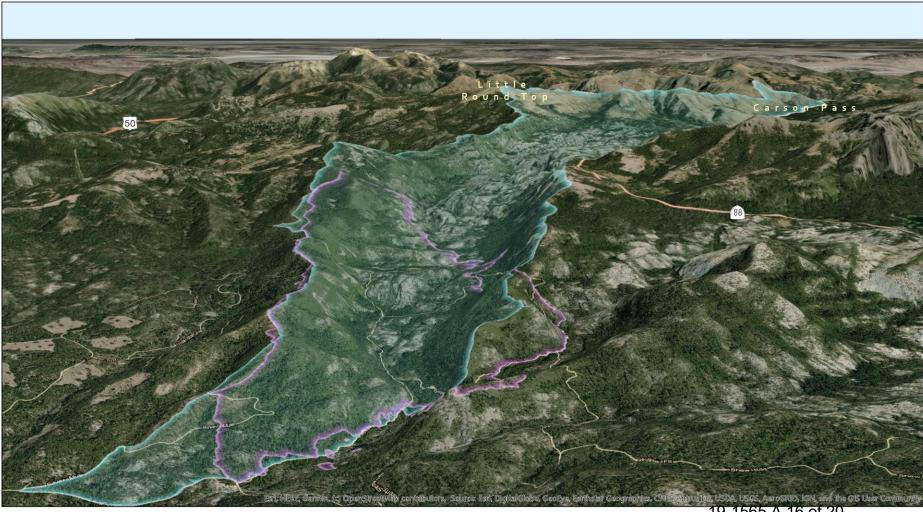


Fire Perimeter as of Oct 14, 2019

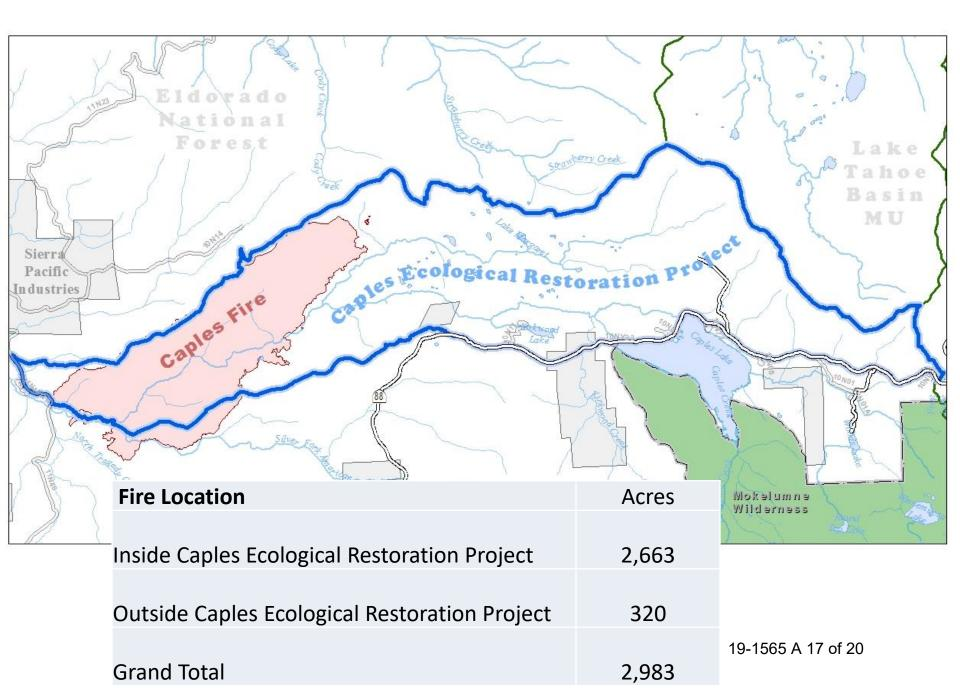


¹⁹⁻¹⁵⁶⁵ A 15 of 20

Fire Perimeter overlaid with Caples Ecological Restoration Project Boundary



¹⁹⁻¹⁵⁶⁵ A 16 of 20





THINKE PERIOTAUDIAL IOF UPUALES.

⇒ If you have health concerns contact: Teresa Riesenhuber at triesenhuber@fs.fed.us or (530) 621-5223 to be added to the Smoke Notification List. For questions about this project, call the Placerville Ranger District at (530) 644-2324.

USDA is an equal opportunity provider and employer.

Eldorado National Forest website: www.fs.usda.gov/eldorado Service There, I fixed it for 2019 owrite, Thank you forest service What a USDA **Caples Fire Update** October 12 2010 19-1565 A 19

QUESTIONS