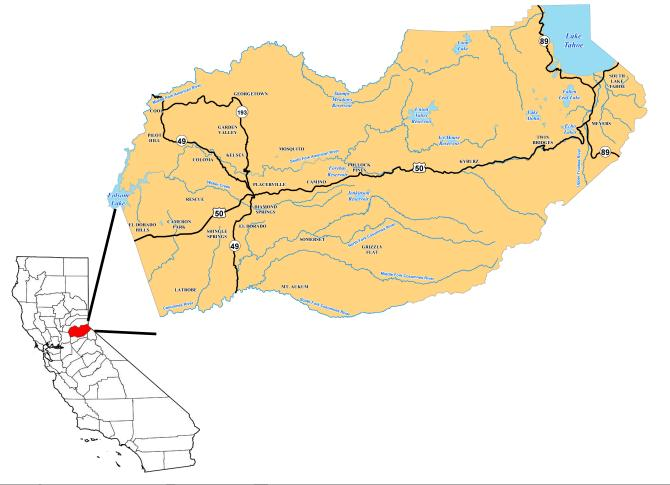
2019 GENERAL PLAN ANNUAL PROGRESS REPORT

El Dorado County







El Dorado County Planning & Building Dept.,

Long Range Planning

Board of Supervisors, March 24, 2020

20-0314 A 1 of 85



TABLE OF CONTENTS

1.	INTRODUCTION	3
2.	MAJOR PLANNING ACTIVITIES IN 2019	4
	Title 130 Zoning Ordinance Major Amendments	4
	Traffic Impact Mitigation (TIM) Fee Program Annual Update	4
	Capital Improvement Program (CIP) Annual Update	5
	Accessory Dwelling Unit Ordinance	5
3.	GENERAL PLAN OVERVIEW	6
	Background and History	6
	2019 General Plan Updates	6
	Upcoming General Plan Updates	7
	State General Plan Annual Progress Report Guidelines	8
	State General Plan Annual Progress Report General Content	9
4.	GENERAL PLAN ELEMENTS	15
	Land Use Element	15
	Transportation and Circulation Element	17
	Housing Element	18
	Public Services and Utilities Element	19
	Public Health, Safety, and Noise Element	19
	Conservation and Open Space Element	20
	Agriculture and Forestry Element	20
	Parks and Recreation Element	22
	Economic Development Element	23
5.	GENERAL PLAN IMPLEMENTATION PLAN	25
6.	PLANNING AND DEVELOPMENT ACTIVITIES	26
	General Plan Amendments	26
	Zoning Ordinance / Zoning Map Amendments	27
	Vacation Home Rental (VHR) Title 130 Minor Amendment	27
	Cannabis Regulation Program	27
	Parcel Rezones	28
	Discretionary Development Applications	29
7.	ADDITIONAL CONTENT	31



LIST OF FIGURES

Figure 1: 2019 General Plan Implementation Summary	9
Figure 2: 2019 Status of General Plan Implementation Measures By Element	10

LIST OF TABLES

Table 1: Summary of Discretionary Development Applications Filed in 2019 30

APPENDICES

- A. Growth Monitoring Charts (Population, Jobs, Housing, Land Development)
- B. General Plan Incomplete Implementation Measures
- C. 2019 Housing Element Implementation Annual Progress Report



1. INTRODUCTION

An annual progress report for General Plan implementation is required to be submitted to the County Board of Supervisors, the State Office of Planning and Research (OPR), and the State Department of Housing and Community Development (HCD). This report was presented to the El Dorado County Board of Supervisors on March 24, 2020. The item presented to the Board is available on the County's online <u>Agenda Calendar</u>, Board of Supervisors Agenda Date: 3/24/2020, Legistar File No. 20-0314). The annual report includes:

- Status of the General Plan and progress in its implementation;
- County's progress in meeting its share of the regional housing needs;
- Local efforts to remove governmental constraints to the maintenance, improvement and development of housing; and
- Degree to which the County's approved General Plan complies with the State General Plan Guidelines and the date of the last revision to the General Plan.

This report has been prepared pursuant to Government Code Section 65400(a), which requires that all counties shall "investigate and make recommendations to the legislative body regarding reasonable and practical means for implementing the General Plan or element of the General Plan, so that it will serve as an effective guide for orderly growth and development, preservation and conservation of open space land and natural resources, and the efficient expenditure of public funds relating to the subjects addressed in the General Plan." To further this goal, Government Code requires annual reporting of the status and progress of General Plan implementation (Section 65400(a)(2)) as well as the County's progress in meeting its share of regional housing needs (Section 65584).

This report supports General Plan Policy 2.9.1.1 which states that the County must "monitor, on an annual basis, the rate at which the land inventory is developed, the population and employment growth of the County, and other useful indicators of the County's growth." As directed by the General Plan (Policies 2.9.1.2, 2.9.1.3 and 2.9.1.4), the results of this monitoring process are to be examined at five-year intervals. If the monitoring results indicate that the distribution of growth varies significantly from the major assumptions of this Plan, the County may make appropriate adjustments to the Plan's development potential, including the adjustment of Community Region and Rural Center boundaries, as part of the five-year review process. The last General Plan five-year review was completed in October 2016. The next five-year review is anticipated to be completed by October 2021. This report also addresses compliance with County-specific monitoring requirements, such as General Plan Policy 2.9.1.5 (periodic review of Policies and Implementation Measures that may reduce environmental damage). Information from this report may be used for identification of necessary adjustments, if any, that should be made to further implement the General Plan. This report also helps identify emerging trends in housing, employment, land development, and population growth to ensure that the General Plan continues to adequately address and meet the needs of El Dorado County residents, businesses and visitors for the foreseeable future.



2. MAJOR PLANNING ACTIVITIES IN 2019

Major planning activities related to General Plan implementation either completed or ongoing during the 2019 calendar year are summarized below. General Plan implementation tasks are also discussed in detail under appropriate section(s) for each General Plan Element.



Title 130 Zoning Ordinance Major Amendments

During 2019, progress was made on the Zoning Ordinance Major Amendments Project (File OR17-0002). This project consists of changes to the zoning code including but not limited to: 1) expand the land uses of distillery, professional and

medical office, full service winery facility, vehicle sales and rentals, self-storage, drive-through facilities, and mobile services in commercial and/or industrial zones; 2) expand the allowable agricultural land uses for ranch marketing and full service winery facilities consistent with the intent of each respective agricultural zone; 3) modifications to planning permit processing, public notification, and temporary use permits; 4) conditional use permit requirements for aviaries and drive-through facilities for food and/or beverage uses with improved development standards; 5) minor text corrections and modifications for consistency with state law; and 6) modifications to eight (8) definitions in the Zoning Ordinance Glossary. The project requires environmental analysis in accordance with the California Environmental Quality Act (CEQA). A CEQA Addendum to the Targeted General Plan Amendment-Zoning Ordinance Update (TGPA) Environmental Impact Report has been prepared for this project. The Zoning Ordinance Major Amendments project is anticipated to be adopted by the Board of Supervisors by summer of 2020. Additional project information is available on the Title 130 Zoning Ordinance Updates project webpage at: https://www.edcgov.us/Government/longrangeplanning/Pages/2017-Zoning-Ordinance-Updates.aspx

Traffic Impact Mitigation (TIM) Fee Program Annual Update

On May 14, 2019, the Board adopted Resolution 072-2019 for the 2019 TIM Fee Schedule Update which included updating the TIM Fee Nexus Study. (Refer to the County's online Agenda Calendar, Board of Supervisors Agenda Date: 5/14/2019, Item 40, Legistar File: 19-0665). The TIM Fee Program is a funding source for the County to use to offset the costs of impacts to the county's transportation system created by new development. Fees collected by the TIM Fee Program are used to fund transportation improvements needed to accommodate growth anticipated by the County's General Plan. General Plan implementation Measure TC-B requires annual updates to the TIM Fee Program for changes in project costs. Improvements funded by the TIM Fee Program include, but are not limited to, new roadways, roadway widenings, roadway intersection improvements, and transit facilities.





Capital Improvement Program (CIP) Annual Update

On December 17, 2019, the Board adopted the 2019 Capital Improvement Program (CIP) Book. The CIP includes capital projects for the County's West Slope Road/Bridge Program, Tahoe Environmental Improvement Program, Airport Program, Transportation Facilities Improvement Program, and Capital Overlay and Rehabilitation Program. (Refer to the County's online <u>Agenda Calendar</u>, Board

of Supervisors Agenda Date: 12/17/19, Item 54, Legistar File: 19-1750). The initial Board workshop for the 2019 CIP was held on April 22, 2019 (Item 4) with the Planning Commission making a finding of General Plan Consistency on August 22, 2019 (Item2).

The CIP is the long-range plan for all individual capital improvement projects, including cost estimates, schedules, and funding sources. It provides strategic direction for capital projects over a current year, 5-, 10-, and 20-year horizon. The CIP is used as a planning tool and is updated annually as new information becomes available regarding Board priorities, funding sources, project cost estimates, and timing.

In order to ensure that growth is consistent with the General Plan and does not exceed available roadway capacity, the County is required to implement General Plan Policy TC-Xb and Implementation Measures TC-A and TC-B. General Plan Policy TC-Xb and Implementation Measure TC-A requires the County to prepare an annual CIP for the West Slope Road/Bridge Program specifying expenditures for roadway improvements within the next 10 years.

General Plan Policy TC-Xb and Implementation Measure TC-A also requires a Major CIP and Traffic Impact Mitigation (TIM) Fee Program update every five years, in line with the major review of the General Plan, specifying expenditures for roadway improvements within the next 20 years.

The 2019 CIP Book and additional project information are available on the County website: https://www.edcgov.us/Government/longrangeplanning/DOT/Pages/capitalimprovementprogram.aspx

Accessory Dwelling Unit Ordinance

On October 2, 2018, the County initiated an Accessory Dwelling Unit (ADU) Ordinance to replace existing Section 130.40.300 of the Zoning Ordinance (Secondary Dwellings) in Article 4 (Specific Use Regulations) and related Articles with an updated ordinance for consistency with 2017, 2018, and 2019 amendments to Govt. Code Section 65852.2 (Accessory Dwelling Units).

In 2019, legislative updates (AB68, AB881, and SB13), which defines the standard local jurisdictions for Accessory Dwelling Units and Junior Accessory Dwelling Units have further delayed the implementation of the County's Accessory Dwelling Unit Ordinance. The County's specific requirements will be examined in early 2020 for anticipated completion in 2020.



3. GENERAL PLAN OVERVIEW

Background and History

The El Dorado County General Plan was adopted on July 19, 2004 by the Board of Supervisors and ratified by public referendum on March 15, 2005. Prior to adoption of the 2004 General Plan, implementation of the previous 1996 General Plan was suspended in 1999 by a court order ("Writ of Mandate") from the Sacramento Superior Court (*El Dorado County Taxpayers for Quality Growth, et al. v. El Dorado County Board of Supervisors*) on grounds that the 1996 General Plan Environmental Impact Report (EIR) did not adequately analyze potential environmental impacts as required by the California Environmental Quality Act (CEQA). On September 1, 2005, the County requested that the Court re-review the case after the completion of a new EIR associated with the new 2004 General Plan. The Court ruled that the Court's ruling. However, on April 18, 2006, the County entered into a settlement agreement with the plaintiffs, allowing full implementation of the 2004 General Plan.

2019 General Plan Updates

On August 6, 2019, amendments were made to four General Plan policies in the Land Use Element, two policies in the Public Health, Safety, and Noise Element, and one policy in the Transportation and Circulation Element.

Land Use Element Policies 2.1.1.1 and 2.1.2.1 were amended to add approved amendments unintentionally omitted from Resolution 196-2015 adopted on December 15, 2015. "Camino/ Pollock Pines" was removed from Policy 2.1.1.1 and Policy 2.1.2.1 was amended to include Camino, Cedar Grove and Pollock Pines. Policy 2.2.5.11 was revised to clarify that outdoor recreation facilities (not activities) are subject to the Conditional Use Permit requirements. Policy 2.2.5.20 was an obsolete policy and was deleted. Table 2-4 (General Plan Land Use Designation and Zoning District Consistency Matrix) was updated to include approved amendments unintentionally omitted from Resolution 196-2015). Table 2-4 and the list of Land Use Designation and Zoning Districts were amended to include Public Facilities (PF) land use and Commercial, Rural (CRU) zone.

Public Health, Safety, and Noise Element Policy 6.2.2.2 was amended to replace "Registered Professional Forester (RPF)" with "Qualified Professional" as the individual who can prepare a Wildland-Urban Interface (WUI) Fire Safe Plan. Policy 6.8.1.1 was revised to add language that requires all development within the Airport Influence Area of the South Lake Tahoe Airport shall comply with the Airport Land Use Compatibility Plan for the areas around the South Lake Tahoe Airport.



Transportation and Circulation Element Policy TC-Xa3 became obsolete after it reached its sunset expiration date of December 31, 2018 and was deleted. It was replaced by Policy TC-Xc which continues the requirement for developer-paid traffic impact fees combined with any other available funds that fully pay for building all necessary road capacity improvements to fully offset and mitigate all direct and cumulative traffic impacts from new development.

In addition to these policy amendments, a definition of "Qualified Professional" was added to the General Plan Glossary.

Upcoming General Plan Updates

Updates to the Housing Element and Public Health, Safety, and Noise Element have been initiated. On September 18, 2018, the Board of Supervisors adopted Resolution 193-2018 authorizing staff to take steps to prepare a comprehensive update to the Housing Element. The 2021 Housing Element Update will cover the eight (8) year period from August 31, 2021 through August 31, 2029, and planned for adoption by May 2021.

On May 14, 2019, the Board adopted ROI 068-2019 to amend the Public Health, Safety, and Noise Element in accordance with Government Code Section 65302 (g)(3) which states: Upon the next revision of the housing element on or after January 1, 2014, the safety element shall be reviewed and updated as necessary to address the risk of fire for land classified as state responsibility areas, as defined in Section 4102 of the Public Resources Code, and land classified as very high fire hazard severity zones, as defined in Section 51177.

The Safety Element Update also requires addressing climate adaptation and resiliency strategies in accordance with Government Code Section 65302 (g)(4) which states: Upon the next revision of a local hazard mitigation plan, adopted in accordance with the federal Disaster Mitigation Act of 2000 (Public Law 106-390), on or after January 1, 2017, or, if a local jurisdiction has not adopted a local hazard mitigation plan (LHMP), beginning on or before January 1, 2022, the safety element shall be reviewed and updated as necessary to address climate adaptation and resiliency strategies applicable to the city or county.



State General Plan Annual Progress Report Guidelines

On April 25, 2019, the Governor's Office of Planning and Research released an updated *General Plan Annual Progress Report Guidance* document. The updated Guidance suggested that the General Plan Annual Progress Report (APR) should include the following general contents:

- 1. Introduction.
- 2. Table of Contents.
- 3. Date of presentation/acceptance by the local legislative body (agenda item or resolution).
- 4. Measures associated with the implementation of the General Plan with specific reference to individual element.
- 5. Housing Element Reporting Requirements Each jurisdiction is required to report certain housing information in accordance with state housing law (refer to Government Code Sections 65583 and 65584) and HCD's housing element guidelines.
- 6. The degree to which the General Plan complies with OPR's General Plan Guidelines, including environmental justice considerations, collaborative planning with the military lands and facilities, and consultation with Native American tribes.
- 7. The date of the last update to the General Plan.
- 8. Priorities for land use decision making established by the local legislative body (e.g., passage of moratoria or emergency ordinances).
- 9. Goals, policies, objectives, standards or other plan proposals that need to be added or were deleted, amended, or otherwise adjusted.
- 10. One or more lists of the following, including reference to the specific General Plan element or policy, status (i.e. approved/denied, initiated/ongoing/ completed, etc.) and brief comment on how each advanced the implementation of the General Plan during the past year: a) Planning activities initiated These may include, but are not limited to, master plans, specific plans, master environmental assessments, annexation studies, and other studies or plans, b) General Plan Amendments These may include agency-driven as well as applicant-driven amendments, and c) Major development applications processed.



State General Plan Annual Progress Report General Content

4. Measures associated with the implementation of the General Plan with specific reference to individual element.

The Board approved an Implementation Plan as part of the 2004 General Plan. Since adoption of the General Plan, the Board has approved some amendments to the Implementation Plan. The most recent amendments in 2017 included the removal of three implementation measures from the Conservation and Open Space Element: Measure CO-M (to reflect changes made to Policy 7.4.2.8), Measure CO-N (to reflect changes made to Policy 7.4.2.9), and Measure CO-U (to reflect changes made to Policy 7.4.2.8). The Implementation Plan, as amended in 2019, contains 229 implementation measures within nine General Plan Elements. Since full General Plan implementation began in 2006, 184 measures have been completed³, 37 measures are in progress², and 8 measures remain to be implemented.¹

A detailed discussion of the implementation measures still in progress or remaining to be implemented is included under each Element section in this report. The 2019 status of the General Plan Implementation Plan is summarized in Figures 1 and 2 below.

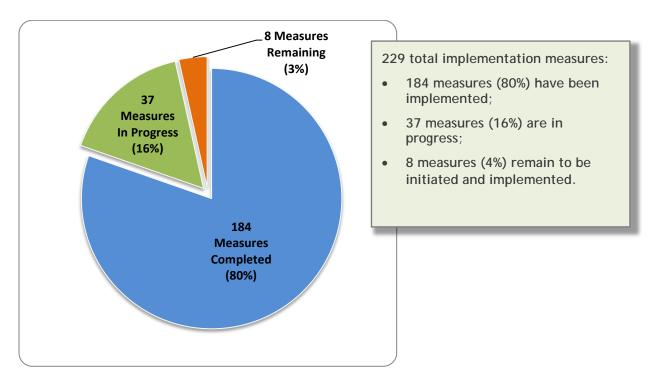


Figure 1: 2019 General Plan Implementation Summary



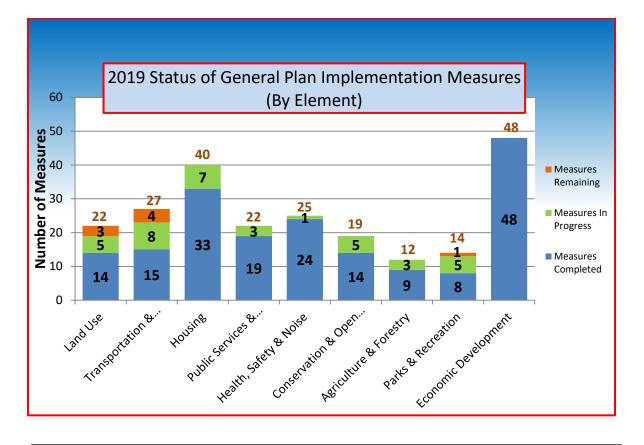




Figure 2 Notes:

- ¹ Measures shown as **"remaining"** means that no action(s) have been initiated for those identified measures as of the end of calendar year 2019.
- ² Measures shown as **"in progress"** means that initial action(s) required by specific implementation measures have been initiated, but not completed, by the end of calendar year 2019.
- ³ Measures shown as "completed" means that initial action(s) required as part of the adopted General Plan Implementation Plan have been completed for those item(s) as of the end of calendar year 2019. Note: Most General Plan implementation measures require ongoing action and/or monitoring at regular intervals; follow-up action(s) were considered "complete" for purposes of this report.



5. Housing Element Reporting Requirements – Each jurisdiction is required to report certain housing information in accordance with state housing law (refer to Government Code Sections 65583 and 65584) and HCD's housing element guidelines.

Government Code Section 65400 establishes the requirement that each city or county prepare an annual report on the status of the Housing Element of its General Plan and progress in its implementation using forms and definitions adopted by HCD.

The 2013-2021 Housing Element adopted on October 29, 2013, includes 40 Implementation Measures. The implementation status of each of these measures is provided in Table D of the 2019 Housing Element Annual Progress Report. The 2019 Housing Element Implementation Progress Report is included as Appendix C.

6. The degree to which the General Plan complies with OPR's General Plan Guidelines, including environmental justice considerations, collaborative planning with the military lands and facilities, and consultation with Native American tribes.

The El Dorado County General Plan was prepared using OPR's General Plan Guidelines (pursuant to Government Code Section 65040.2) as applicable at the time of original adoption in 2004. At that time, the OPR General Plan Guidelines required seven mandatory elements or topic categories. The 2004 El Dorado County General Plan is comprised of nine Elements, of which five address the seven mandatory topic categories: 1) Land Use, 2) Transportation and Circulation (Mobility), 3) Housing, 4) Conservation and Open Space, and 5) Public Health, Safety and Noise (Noise and Safety). The four additional elements included in the 2004 General Plan are: 6) Agriculture and Forestry, 7) Economic Development, 8) Parks and Recreation, and 9) Public Services and Utilities.

In July, 2017, OPR completed a comprehensive update to the General Plan Guidelines, the first comprehensive update since 2003. As part of OPR's 2017 revision to the General Plan Guidelines, two new general plan elements were added: 1) Environmental Justice and 2) Air Quality. A discussion of these new elements and their applicability to El Dorado County during calendar year 2019 is as follows.

Environmental Justice Element:

Government Code Section 65302(h) requires cities or counties with Disadvantaged Communities to include either an Environmental Justice Element or related goals, policies and objectives integrated into other elements of their general plans. "A city, county, or city and county subject to this subdivision shall adopt or review the environmental justice element, or the environmental justice goals, policies, and objectives in other elements, upon the adoption or next revision of two or more (general plan) elements concurrently on or after January 1, 2018." (Government Code Section 65302(h)(2))



"Disadvantaged Communities" are defined by the following criteria:

"(A) "Disadvantaged communities" means an area identified by the California Environmental Protection Agency pursuant to Section 39711 of the Health and Safety Code or an area that is a low-income area that is disproportionately affected by environmental pollution and other hazards that can lead to negative health effects, exposure, or environmental degradation."

"(C) "Low-income area" means an area with household incomes at or below 80 percent of the statewide median income or with household incomes at or below the threshold designated as low income by the Department of Housing and Community Development's list of state income limits adopted pursuant to Section 50093." (Government Code Sections 65302(h)(4)(A) and 65302(h)(4)(C))

In 2019, El Dorado County did not have any areas identified as "Disadvantaged Communities" or a "low-income area" as defined by the above criteria, and therefore, was not required to incorporate an Environmental Justice Element into the County General Plan.

Air Quality Element:

Similar to the Environmental Justice Element, the new Air Quality Element is mandated for cities and counties with Disadvantaged Communities. Cities and counties with Disadvantaged Communities, as defined by Government Code Sections 65302(h) (4) (A) and 65302(h) (4) (C)), must also incorporate an Air Quality Element into their general plans. In 2019, El Dorado County did not identify any Disadvantaged Communities as defined by the above criteria. Therefore, the County was not required to incorporate an Air Quality Element into its General Plan.

7. The date of the last update to the General Plan.

The El Dorado County General Plan was last updated on August 6, 2019. (Further information about this last update to the General Plan can be found in the subsection "2019 General Plan Updates" of the General Plan Overview section above in this report.)

8. Priorities for land use decision making established by the local legislative body (e.g., passage of moratoria or emergency ordinances).

On March 5, 2019, the Board of Supervisors endorsed a prioritized list of County-initiated long range land use planning projects for Fiscal Year (FY) 2019-20. (*Refer to the County's online <u>Agenda Calendar</u>*, Board of Supervisors Agenda Date: 3/5/2019, Item 20, Legistar File: 19-0311).



Tier One priorities for land use decision making included the following: 2019 Housing Element Annual Progress Report, 2019 General Plan Implementation Annual Program Report, 2021 Housing Element Comprehensive Update, Commercial/Multi-Family Residential Development Design Standards in Community Regions, Second Dwelling Unit Ordinance Update, and new Affordable Housing Ordinance. Second Tier Priorities included: General Plan Safety Element Update, General Plan Five-Year Review 2016-2020, and development of three new ordinances (Cultural Resources Ordinance, Infill Incentive Ordinance, and Scenic Corridor Ordinance). The Long Range Planning project prioritization matrix is updated annually to adapt to the Board's current project priorities and reflects the status of the Long Range Planning work program for each calendar year.

Another major priority for land use decision making established by the Board of Supervisors was the adoption of five ordinances on September 10, 2019 for the voter-enacted Measures N, P, Q, R, and S, which authorized the permitting and regulation of commercial cannabis activities in the County. *(Refer to the County's online <u>Agenda Calendar</u>, Board of Supervisors Agenda Date: 9/20/2019, Item 14, Legistar File: 19-1152).* The new commercial cannabis ordinances were codified as Chapter 130.41 (Commercial Cannabis) in Title 130 (Zoning) of the County's Code of Ordinances. (Municode:

https://library.municode.com/ca/el_dorado_county/codes/code_of_ordinances?nodeId=TIT1 30ZO_ART4SPUSRE_CH130.41COCA)

9. Goals, policies, objectives, standards or other plan proposals that need to be added or were deleted, amended, or otherwise adjusted.

On August 6, 2019, amendments were made to four General Plan policies in the Land Use Element, two policies in the Public Health, Safety, and Noise Element, and one policy in the Transportation and Circulation Element. (*Details about these amendments can be found in the subsection "2019 General Plan Updates" of the General Plan Overview section above in this report.*)

10. One or more lists of the following, including reference to the specific General Plan element or policy, status (i.e. approved/denied, initiated/ongoing/ completed, etc.) and brief comment on how each advanced the implementation of the General Plan during the past year: a) Planning activities initiated – These may include, but are not limited to, master plans, specific plans, master environmental assessments, annexation studies, and other studies or plans, b) General Plan Amendments – These may include agency-driven as well as applicant-driven amendments, and c) Major development applications processed.

A list of incomplete Implementation Measures, including those measures in either progress or remaining to be addressed as of calendar year 2019, is included in the discussion of each Element below in this report. Planning activities initiated, General Plan Amendments, and major development applications processed during the calendar year 2019 are included in Section 6 (Planning and Development Activities) of this report.



11. Additional Content: Relevant to General Plan Implementation or Long-Range Planning Efforts. OPR recommends that jurisdictions augment the above content by submitting additional information such as long-term planning projects, actions, or measures relevant to that jurisdiction's long-term strategic plan.

Discussions of the County's long-term planning projects, implementation measures, and General Plan implementation actions are included under the appropriate sections of this report.



4. GENERAL PLAN ELEMENTS

Following is a summary of each of the nine Elements included in the County's General Plan.

Land Use Element

The Land Use Element sets forth specific goals, objectives, policies and maps to guide the intensity, location and distribution of land uses. This Element highlights planning strategies to produce a land development pattern supporting several key principles to: 1) make the most efficient and feasible use of existing infrastructure and public services; 2) provide for new and existing development that promotes a sense of community; 3) define those characteristics which make the County "rural" and provide strategies for preserving these characteristics; 4) provide opportunities for positive economic growth in such areas including employment, tourism, increased retail sales and high-technology industries; and 5) provide guidelines for new development that maintains and enhances the quality of the County.

The General Plan Land Use Diagram (Figure LU-1 in the General Plan) is a map that delineates areas where future lower-density rural and agricultural uses are likely to continue and/or expand. The Land Use Map also identifies where higher density growth and urban/suburban activities are anticipated to occur.

The Land Use Map contains three primary regions for various types of land uses: 1) Community Regions, bounded by a limit line demarcating where urban/suburban uses will be developed; 2) Rural Centers, also bounded by a similar limit line, to identify existing defined places that provide goods and services to surrounding rural areas; and 3) Rural Regions which are lands not contained within the boundaries of Community Regions or Rural Centers. Rural Regions provide a land use pattern that maintains the open character of the County, preserves its natural resources, recognizes the constraints of the land and infrastructure, and preserves outlying agricultural and forest/timber resources for future generations.

Under the Land Use Element, an important component of the General Plan Implementation Plan also includes an annual monitoring of "useful" growth indicators during the previous calendar year (General Plan Policies 2.9.1.1 and 2.9.1.6) including: a) population growth; b) employment capacity; c) land development activity; d) new housing starts; and e) availability of future housing.

The results of this annual monitoring are analyzed to determine if housing and commercial inventory is adequate to meet General Plan goals and objectives. General Plan parcel monitoring includes tracking the number of residential parcels approved since 1999. Based on the results of regular monitoring since 1999, nearly all home construction in El Dorado County is derived from one of the following:



- 1. Existing entitlements for new tentative residential lots in place as of 1999, including Specific Plans and Development Agreements for the creation of new lots;
- 2. Developments for which a Tentative Subdivision or Parcel Map was approved prior to 1999;
- 3. Building permits issued before 1999; and
- 4. Legal lots existing prior to 1999.

Regular monitoring has found the following:

- As of calendar year 2019, no new Specific Plans (SP) had been approved prior to 1999.
- Less than 1,000 new tentative residential lots ("entitlements") have been approved countywide outside of SP areas since adoption of the General Plan. Out of the 1,000 lots, approximately 330 new residential parcels were created or entitled between January 1999 through December 2019.
- Recent monitoring of discretionary development between calendar years 2018 and 2019 noted changes in the number of requests for new residential lots as follows:
 - Requests for new residential lots via Tentative Subdivision Map substantially decreased. In calendar year 2019, no new residential lots were requested (zero Tentative Maps), compared to 535 new lots requested (four Tentative Maps) in 2018.
 - Applications for residential Tentative Parcel Maps increased. In calendar year 2019, 9 residential Tentative Parcel Maps were submitted (for 29 residential lots), compared to 2 residential Tentative Parcel Maps (for 8 residential lots) submitted in 2018.
- During the monitoring period from 2000–2019, a growth trend continued in various sectors of commercial, non-residential development including the following:
 - Approximately 878¹ total building permits were finaled (completed) with new employment-generating square footage; and
 - Approximately 6,312,971¹ new square feet of employment-generating commercial/ industrial/research and development space was created.
- During calendar year 2019:
 - 18 building permits were finaled (completed) with new employment-generating square footage; and
 - Approximately 332,000 new square feet of employment-generating capacity was created (approximately 218,000 more square footage than reported for 2018).



Notes:

¹For purposes of this report, non-residential building permit square footage excludes building permits deemed unlikely to generate permanent employment capacity (e.g. canopies, cell tower permits, decks, foundations, temporary commercial buildings, airplane hangars, misc. agricultural permits, etc.). *Sources: El Dorado County Planning/Building Department and El Dorado County Surveyor's Office (2019).*

Note: Numbers from monitoring period 2000-2019 are rounded.

As directed by General Plan Policies 2.9.1.2, 2.9.1.3 and 2.9.1.4, during the five-year review, if the monitoring results indicate that the distribution of growth varies significantly from the major assumptions of the General Plan, the County may make appropriate adjustments to the Plan's development potential, including:

- 1. Increasing or decreasing the capacity of one or more housing types (e.g. more multi-family vs. single-family; replacement of apartment lands with single-family small lot developments, etc.);
- 2. Changing the distribution of projected growth, including the adjustment of Community Region and Rural Center boundaries; and
- 3. Prioritizing infrastructure expenditures such as road improvements to direct new growth into opportunity areas.

A review of historic and forecasted population growth, new housing starts (issued single family and multi-family permits), forecasted housing supply, and new non-residential square footage (employment capacity) is found in Appendix A.

In 2019, the General Plan Implementation Plan for the Land Use Element continued to remain at 14 out of 22 implementation measures completed (64%). Five measures are in progress (23%) and three measures remain to be addressed (13%) as shown in Appendix B.

Transportation and Circulation Element

The Transportation and Circulation Element provides the framework for decisions in El Dorado County concerning the countywide transportation system as required by California Government Code Section 65032. The system includes facilities for various transportation modes, including roads, transit, non-motorized and aviation. This element provides for coordination with the incorporated cities within the county, El Dorado County Transportation Commission, Sacramento Area Council of Governments, Tahoe Regional Planning Agency, and state and federal agencies that fund and manage the county's transportation facilities. The Transportation and Circulation Element reflects the urban and rural diversity of the unincorporated areas of El Dorado County and establishes standards that guide the development and circulation maintenance of the



transportation system, including access to the road and highway system required by new development.

During 2019, the County continued to implement planning efforts to facilitate a safe, multi-modal road and trail network. During 2019, ongoing use of the County Travel Demand Model (TDM) assisted the County with projects such as the Annual Update to the TIM Fee Program and several site-specific development project analyses.

On August 6, 2019, the County deleted Policy TC-Xa(3), via Executed Resolution 125-2019, as it had been replaced in 2018 by Transportation and Circulation Element Policy TC-Xc. Policy TC-Xc continues the requirement for developer-paid traffic impact fees combined with any other available funds to fully pay for building all necessary road capacity improvements to fully offset and mitigate all direct and cumulative traffic impacts from new development.

In 2019, the General Plan Implementation Plan for the Transportation and Circulation Element continued to remain at 15 of 27 measures completed (55%). Eight measures (30%) are in progress and four measures (15%) remain to be addressed as shown in Appendix B.

Housing Element

The State of California identifies the provision of adequate and affordable housing for every Californian as a statewide goal. The Housing Element must meet the requirements of California Government Code Sections 65583 and 65584, which require local governments to adequately plan to meet the existing and projected housing needs of all economic segments of the county. State law requires the Housing Element to contain a program which sets forth a five-year action plan of the local government to implement the goals and objectives of the Housing Element. With the passage of Senate Bill 375 in 2008, Housing Element Law under Government Code Section 65588 was modified to align that time period to eight years for those governments located within a region covered by a regional transportation planning agency, such as the Sacramento Area Council of Governments (SACOG). The County's Housing Element, updated in 2013 and certified by HCD on November 13, 2013, is valid for the 2013-2021 planning period. The County's progress in meeting Housing Element goals is addressed in the County's 2019 Housing Element Implementation Annual Progress Report, included as Appendix C. This report details the County's progress in meeting regional housing needs, as well as removing governmental constraints to the development of affordable housing.

During calendar year 2019, 33 implementation measures (82%) were deemed complete and seven measures (18%) were in progress (40 measures total) as shown in Appendix B.

The 2013-2021 Housing Element is available on the County website at: <u>https://www.edcgov.us/government/planning/housing/documents/2013-2021%20Housing%20Element.pdf</u>



Public Services and Utilities Element

The purpose of the Public Services and Utilities Element is to promote a pattern of development which maximizes the use of existing services while minimizing the costs of providing new facilities and services. Although the Public Services and Utilities Element is not required by State law, the subjects addressed in this Element are critical to the County's future growth and development. The implementation of the Public Services and Utilities Element has largely been completed prior to calendar year 2013, with 19 implementation measures (86%) deemed complete and three implementation measures (14%) still in progress as shown in Appendix B.

Public Water Resources Planning

In 2019, County staff from the Planning and Building Department and the Agriculture Department collaborated with the El Dorado County Water Agency (EDCWA) and the water purveyors serving El Dorado County on a comprehensive update of the Water Resources Development and Management Plan (WRDMP). The primary goal of the WRDMP is to assist the County of El Dorado in realizing its General Plan through prudent and integrated water management. The WRDMP contains a land use plan for economic development and integrated natural resource protection and management. The updated WRDMP was completed and adopted by the EDCWA Board on October 21, 2019. The 2019 WRDMP is posted on the EDCWA website at: https://www.edcgov.us/Water/Documents/2019 WRDMP Final.pdf

Public Health, Safety, and Noise Element

The overall focus of the Public Health, Safety, and Noise Element is to provide guidelines for protecting El Dorado County residents and visitors from existing and potential health, safety or noise hazards in El Dorado County. This Element is consistent with the requirements in California Government Code Section 65302 and other applicable sections. Specifically, Section 65302(g) requires communities to identify "any reasonable risk associated with the effects of seismically induced surface rupture, ground shaking, ground failure, tsunami, seiches, and dam failure; slope instability leading to mudslides and landslides, subsidence and other geologic hazards known to the legislative body; flooding; and wildland and urban fires." The Public Health, Safety and Noise Element addresses community noise limitations, in accordance with Government Code Section 65302(f).

Recent legislation (AB 747, SB 379, and SB 1035) requires that the safety element of the General Plan be reviewed and updated if necessary, upon each revision of the housing element or local hazard mitigation plan, but not less than once every 8 years. On September 18, 2018, the Board adopted ROI 193-2018 to amend the County General Plan Housing Element in 2021. The 2021 Housing Element Update will cover the eight (8) year period from August 31, 2021 through August 31, 2029 and is targeting the Board's adoption by May 2021. On May 14, 2019, the Board adopted ROI 068-2019 to amend the County General Plan Public Health, Safety and Noise Element.



The safety element update also requires addressing climate adaptation and resiliency strategies in accordance with Government Code Section 65302 (g)(4). Assembly Bill 747 amends Section 65302.15 to require that the safety element identify evacuation routes and their capacity, safety, and viability under a range of emergency scenarios. Senate Bill 379 requires that the safety element update include a climate change vulnerability assessment, measures to address vulnerabilities, and comprehensive hazard mitigation and emergency response strategy. Senate Bill 1035 requires the safety element to be reviewed and revised as necessary to address climate adaption and resiliency strategies and after these revisions, the planning agency to review and if necessary, revise the safety element upon each revision of the housing element or local hazard mitigation plan, but not less than once every 8 years, to identify new information relating to flood and fire hazards and climate adaptation and resiliency strategies applicable to the city or county that was not available during the previous revision of the safety element. The Safety Element Update is targeted for completion in Fall 2021.

In 2019, the General Plan Implementation Plan for the Public Health, Safety and Noise Element continued to remain at 24 out of 25 implementation measures completed (96%). Only one measure is remaining and in progress (4%) as shown in Appendix B.

Conservation and Open Space Element

The purpose of the Conservation and Open Space Element of the General Plan is to address the management, preservation, and conservation of natural resources and open space of El Dorado County. Management of the County's resources assures the availability of those resources to future generations and the realization of their full economic potential. Pursuant to Government Code Section 65302, both a conservation and an open space element must be included in a General Plan. The El Dorado County General Plan combines these two elements into the Conservation and Open Space Element and satisfies the legal requirements for the Conservation and Open Space Elements defined in the Government Code, Sections 65302(d) and 65560, respectively.

During 2019, implementation of the Conservation and Open Space Element remained at 14 of 19 Implementation Measures completed (74%). Five measures are in progress (26%) as shown in Appendix B.

Agriculture and Forestry Element

The Agriculture and Forestry Element addresses the conservation, management, and utilization of the County's agricultural and forest lands. Prudent management of the County's agriculture and forestry resources is needed to provide future generations with opportunities to experience both the economic benefits and rural lifestyle residents now enjoy. This current management strategy involves maintenance of large parcel sizes and minimization of incompatible land use encroachment into these resource rich lands.



The County's Implementation Plan for the Agriculture and Forestry Element is fully consistent with state law requirements regarding the following:

- 1. Distribution, location and use of agricultural lands;
- 2. Conservation, development and utilization of natural resources; and
- 3. Creating and maintaining open space for managed production of agricultural resources.

During calendar year 2019, implementation of the Agriculture and Forestry Element remained at nine out of 12 Implementation Measures completed (75%). The remaining three measures (25%) are still in progress as shown in Appendix B. Key planning efforts to implement this Element included an ongoing agricultural and forest lands suitability evaluation (Implementation Measure AF-C) and development of a program to mitigate for loss of agricultural land (Implementation Measure AF-F) as discussed under the Agricultural Lands Evaluation and Mitigation For Loss of Agricultural Lands sections below.

Agricultural Lands Evaluation



Land Use Element Implementation Measure AF-C requires development and implementation of procedures to evaluate the suitability of land for both agricultural and forest production uses. In July of 2009, the County Agriculture Department inventoried parcels in close proximity to existing Agricultural Districts and analyzed those parcels using the following criteria: General Plan land use designations, parcel size, soil type, elevation, present land use, current Williamson Act contracts, and slope. Between July

2009 and June 2010, the Agricultural Commission notified over 580 property owners and held 10 public meetings to address 17,000 acres of proposed additions. This analysis was received by the Board of Supervisors through a Resolution in January 2011, which directed the Development Services Department to proceed with the recommendations of the Agricultural Commission and prepare a draft revision to the Agricultural District boundaries. Agricultural District boundary amendments were incorporated into the Targeted General Plan Amendment and Zoning Ordinance Update (TGPA-ZOU) project, completed in December 2015. Additional agricultural lands evaluation was completed in 2018 as part of the Agricultural Department's ongoing assessment of suitable vineyard soils. This project is anticipated to be completed by 2021.

Mitigation for Loss of Agricultural Lands

Agricultural and Forestry Element Implementation Measure AF-F (parts 1 and 2) requires development of a threshold of significance for the loss of agricultural land related to development projects and a means to mitigate for this loss. On November 20, 2018, the Agriculture Department, in consultation with the Agricultural Commission, presented a conceptual proposal to the Board of Supervisors for an agricultural conservation easement program to be implemented by either a Board of Supervisors policy, resolution and/or ordinance that would create voluntary conservation easements to protect agricultural lands in perpetuity in association with new applications for



subdivision maps or rezones. In 2019, over multiple meetings of the Agricultural Commission, criteria were developed to create conservation easement program guidelines for evaluating suitable parcels. The project will be brought back to the Board of Supervisors in 2020.

Parks and Recreation Element

The Parks and Recreation Element establishes goals and policies that address the long range provision and maintenance of parks and recreation facilities needed to improve the quality of life of existing and future El Dorado County residents. The overall focus of the Parks and Recreation Element is on providing recreational opportunities and facilities on a regional scale, including trails and waterways; securing adequate funding sources; and increasing tourism and recreation-based businesses. The Element also addresses the location, demand, management, and provision of parks and recreation facilities.

For calendar year 2019, implementation of the Parks and Recreation Element remained at 8 of 14 implementation measures completed (57%). Five measures are in progress (36%) and one measure remains to be addressed (7%) as shown in Appendix B. Below is a list of significant accomplishments from the Parks and Trails Division during calendar year 2019.

- Began development of the sanitation removal program for the Rubicon with the assistance of the volunteers and user community for the Rubicon Trail;
- Entered into a Memorandum of Understanding with Placer County and the Forest Service for the Rubicon Trail;
- Received funding from the State of California, Parks and Recreation Off-Highway Motor Vehicle Recreation (OHMVR) grant program for: Operations and Maintenance of the Rubicon Trail (\$745,763); Education and Safety (\$101,908); Planning (\$140,965); Restoration (\$51,120); and
- Received \$88,265 in funding (three year grant) from the State of California, Parks and Recreation OHMVR grant program for restoration of the Sacramento Placerville Transportation Corridor (SPTC);
- Received a grant from the California Conservation Corps for fuel reduction on the SPTC;
- With the assistance from volunteers, 2 bridges were installed on the SPTC natural trail for a 10-mile natural trail from Latrobe to the western County Line;
- Completed natural trail design for the El Dorado Trail/SPTC, currently in the permit phase;
- Completed extensive maintenance work on the Rubicon Trail;
- Completed the 2018 Annual Rubicon Trail Report;
- Completed the 2018 River Management Plan Update;
- Continued ADA improvements at Forebay Park in Pollock Pines;
- Public process and planning for the Old Depot Road for a proposed bike park; and
- Entered into negotiations with the El Dorado Hills CSD for the Bass Lake Parks Property.



Economic Development Element



Although an economic development element is not a required element under state law, California Planning law states that "the General Plan may include any element(s) or address any subject(s) which relate to the physical development of the county (Government Code Section 65303)." The Economic Development Element has been included in the County's General Plan to strengthen community development activities, enhance

economic growth and reinforce the planning process as a positive part of economic development. In addition, this Element seeks to improve local business climate by recognizing sub-regional constraints and opportunities, expanding the local tax base and enhancing employment opportunities throughout the County.

Prior to 2019, implementation of the Economic Development Element remained at 48 of 48 implementation measures completed (100%); therefore, the Economic Development Element is considered fully implemented.

The Office of Economic Development accomplishments during 2019 are highlighted below:

- Continued collaboration with the Chief Administrative Office for a system-wide approach to Economic Development objectives that involve multiple County departments while strengthening partnerships with the El Dorado County Office of Education and local Chambers of Commerce;
- In 2019, the Office of Economic Development added resources to the department by adding several new positions; which are continuing to build a County-wide Economic Team and Culture;
- In lieu of pursuing a 90-day Permit Processing time frame, a County-wide Economic Development Project Team was created to provide timely, professional, and accurate business liaison services to businesses looking to expand or locate in the County;
- Between 2017 and 2019, the three-year small business loan approvals have increased 13.8% for El Dorado County;
- Improved communication, outreach and image development by routinely updating the Elevate to El Dorado Website that includes the County Promotional Video, Updated County Profile, County Economic and Demographic Profile, Demographic Snapshot, Site Selection Tools and Interactive Business Park Story Map;
- Marketing efforts were increased with the use of social media outlets, sponsorship of Greater Sacramento Economic Council and Tahoe Prosperity events, and a 'Shop Local' banner was hung over Main Street, Placerville;
- Economic Development, in collaboration with John Krueger dba National Real Estate Market Advisors, is reaching out to businesses County-wide through Outreach Surveys to improve communication and knowledge of business retention and expansion;



- In November of 2019, the County initiated an effort with Economic and Planning Systems, Inc. (EPS) to identify leading areas in the County that could be prioritized to accommodate future nonresidential development. Following the identification of top opportunity areas, EPS will prepare a real estate market analysis to evaluate support for nonresidential development in the identified opportunity areas, as well as any barriers that may preclude development, including requisite infrastructure improvements. This effort is the first step in the process to implement Land Use Element Measure LU-P which is: "Establish a program including appropriate criteria for designating Opportunity Areas; program shall include setting priorities for public infrastructure and funding support."
- Continued countywide discussion regarding Broadband, which is now considered critical infrastructure for economic development;
- Focused efforts on workforce housing is a high priority component for Economic Development;
- Provided small business technical assistance training programs to new and existing businesses on the Western Slope and in the Tahoe Basin with the Golden Sierra Job Training Agency, the U.S. Small Business Association, and Community Development Block Grant (CDBG) funding;
- Continued collaboration with the Board of Supervisors to establish a County-wide Strategic Plan for Economic Development, providing regular updates in the form of emails, memos and Board presentations in March, October and November;
- Maintained partnership with the Greater Sacramento Economic Council (GSEC) for Economic Development business resources and recruitment support; and
- Sponsored and attended the 2019 Tri-County Job Fair.



5. GENERAL PLAN IMPLEMENTATION PLAN

The General Plan Implementation Plan includes County activities, processes, reports, programs, assessments, plans and timeframes that are necessary to achieve the General Plan's goals and policies. Since General Plan adoption, the Implementation Plan has been periodically amended by the Board in association with several General Plan amendments.

The Implementation Plan is organized into nine categories, grouped by Element: 1) Land Use, 2) Transportation and Circulation, 3) Housing, 4) Public Services and Utilities, 5) Health, Safety and Noise, 6) Conservation and Open Space, 7) Agriculture and Forestry, 8) Parks and Recreation, and 9) Economic Development. Each category provides program-level strategies to implement each Element. Within each Element category, specific implementation measures are described, along with references to General Plan policies supporting each individual measure. In many cases, implementation measures may implement multiple General Plan policies. In some instances, changes to the Zoning Ordinance or other County codes may be necessary before additional progress can be made to accomplish implementation actions. One example is the requirement to comprehensively regulate noise by adopting a Noise Ordinance (Measure HS-I) where revisions to the existing Zoning Ordinance (or a new Noise Ordinance) are necessary in order to limit noise-generating activities.

Each General Plan policy includes one or more implementation measures or programs as a mechanism for its implementation.

As part of the General Plan implementation process, the County is also required by state law to implement a Mitigation Monitoring Program, or MMP. The MMP is a valuable tool to regularly review and assess the progress of specific mitigation measures incorporated into the General Plan to reduce environmental damage [*Public Resources Code Sections 21081.6 and 21081.6(b); Government Code Section 65400; and CEQA Guidelines Sections 15091.d and 15097, 15097(b)*]. In addition to state law requirements, the General Plan also requires regular reviews of these same (environmental) mitigation measures [General Plan Policy 2.9.1.5]. As all mitigation measures have been incorporated into the Implementation Plan, the General Plan is deemed "self-mitigating." Therefore, all mitigation measures are included in the Implementation Plan, with the status of many implementation measures directly affecting the completion of the MMP.



6. PLANNING AND DEVELOPMENT ACTIVITIES

Other planning and development activities in 2019 included three General Plan Amendments, six Zoning Ordinance Amendments, and 166 Discretionary Development Applications that were approved.

General Plan Amendments

New development projects that do not conform to the General Plan may request General Plan Amendments ("GPAs") that might alter specific aspects of the General Plan when such a change is found to be consistent with the General Plan's overarching goals, strategies and objectives. The following three General Plan Amendments were initiated during calendar year 2019.

General Plan Amendments Initiated in 2019

Privately-Initiated

El Mirage Plaza (GPA19-0003)

On September 16, 2019, a request was submitted to amend the General Plan Land Use Designation from Multifamily Residential (MFR) to Commercial (C) for Assessor's Parcel Number 327-150-003. This request is also associated with both a tentative map TM17-1531 (12 lots), and a proposed rezone (Z19-0006) from split zoning of Community Commercial-Planned Development (CC-PD) and Multi-Unit Residential-Planned Development (RM-PD) to Community Commercial-Planned Development (CC-PD) in the El Dorado area.

County-Initiated

General Plan Amendment (GPA19-0001) and Rezone (Z19-0003)

On August 6, 2019, the County amended General Plan Land Use Designations for portions of two parcels and rezoned 25 parcels to correct documented mapping errors via Executed Resolution 126-2019 (GPA19-0001) and Executed Ordinance 5106 (Z19-0003).

General Plan Amendment (GPA19-0002)

On August 6, 2019, the County amended three General Plan Elements with text updates (Land Use Element; Public Health, Safety, and Noise Element; and Transportation and Circulation Element) via Executed Resolution 124-2019 and Executed Resolution 125-2019. (Additional information about these amendments can be found in the subsection "2019 General Plan Updates" of the General Plan Overview section above in this report.)



Zoning Ordinance / Zoning Map Amendments

The Zoning Ordinance is the primary tool for administering the General Plan. While the General Plan identifies broad land use designations, the Zoning Ordinance identifies parcel-specific uses and development standards. As mandated by the State, the Zoning Ordinance must be consistent with the General Plan. For consistency purposes, changes made to the General Plan may also require a corresponding update to the Zoning Ordinance. New Zoning Ordinance text and map amendments processed by the County in calendar year 2019 are noted below.

In 2019, the County initiated two Zoning Ordinance amendments as noted below.

Vacation Home Rental (VHR) Title 130 Minor Amendment

On November 27, 2018, the County-initiated a Title 130 Zoning Ordinance minor amendment to remove and relocate provisions for Vacation Home Rentals (VHR) from Title 130 to Title 5 (Business Taxes, Licenses and Regulations) of the County Ordinance Code to consolidate regulations for VHR uses (File OR18-0002). The minor changes included but were not limited to: 1) Revisions to three Matrices of Allowed Uses (Sections 130.21.020, 130.22.020, and 130.24.020) to remove the requirement for an Administrative Permit (A) for Vacation Home Rentals; 2) Removal of the Vacation Home Rental Heading from Section 130.40.370; and 3) Corrections to inaccurate or obsolete code and document references. The Board of Supervisors approved this amendment to the Zoning Ordinance via Ordinance 5097 executed on January 8, 2019.

Cannabis Regulation Program

On September 10, 2019, the Board of Supervisors adopted five ordinances for the voter-enacted Measures N, P, Q, R, and S, which authorized the permitting and regulation of commercial cannabis activities in the County. (*Refer to the County's online <u>Agenda Calendar</u>, Board of Supervisors Agenda Date: 9/20/2019, Item 14, Legistar File: 19-1152).* The new commercial cannabis ordinances were codified as Chapter 130.41 (Commercial Cannabis) in Title 130 (Zoning) of the County's Code of Ordinances. "Taxation of Commercial Cannabis Activities" was renumbered with amendments in Chapter 22 of Title 3, entitled "Revenue and Finance." Municode link:

https://library.municode.com/ca/el_dorado_county/codes/code_of_ordinances?nodeId=PTAGECO OR_TIT3REFI_CH3.22TACOCAAC

Additional information on the County's cannabis regulation program can be found at the cannabis webpage: <u>https://www.edcgov.us/Government/planning/Cannabis/Pages/Cannabis-Information-Home-Page.aspx</u>



Parcel Rezones

Six amendments to the Zoning Map were initiated during calendar year 2019 as summarized below.

County-Initiated

Rezone (Z19-0003): On August 6, 2019, the County rezoned 25 parcels to correct documented mapping errors via Executed Ordinance 5106. This rezone is also associated with General Plan Amendment GPA19-0001 as indicated in "General Plan Amendments Initiated in 2019" section above.

Privately-Initiated

Paye Rezone (Z19-0001): Submitted on February 12, 2019, this project (File Z19-0001) consists of a request for zone change from Open Space (OS) to Residential Estates-5 (RE-5). This request is also associated with Tentative Parcel Map application P19-0001.

Navion Court Rezone (Z19-0002): Submitted on May 7, 2019, this project (File Z19-0002) consists of a request for a rezone change to add the Planned Development (-PD) Combining Zone to the existing Multi-unit Residential (RM) Zone.

Meadow Oak Townhomes Rezone (Z19-0004): Submitted on June 14, 2019, this project (File Z19-0004) consists of a request for a rezone change add the Planned Development (-PD) Combining Zone to the existing Multi-unit Residential (RM) Zone. This request is also associated with tentative parcel map application P19-0006 and planned development application PD19-0004.

Dorado Oaks Rezone (Z19-0005): Submitted on June 14, 2019, this project (File Z19-0005) consists of a request for a rezone change of an 8.94-acre portion of the 142.4-acre project site to add the Planned Development (-PD) Combining Zone to the existing Multi-unit Residential (RM) Zone. This request is also associated with tentative subdivision map application TM18-1538 and planned development application PD19-0005.

El Mirage Plaza Rezone (Z19-0006) : Submitted on September 13, 2019, this project (File Z19-0006) consists of a request for a rezone change to revise the project site zoning designations from split zoning of Community Commercial-Planned Development (CC-PD) and Multi-Unit Residential-Planned Development (RM-PD) to Community Commercial-Planned Development (CC-PD), and also remove the Transportation Corridor (TC) Zones from portions of the project site. This request is also associated with Tentative Subdivision Map application TM17-1533 and General Plan Amendment GPA19-0003.



Discretionary Development Applications

In 2019, 166 discretionary development applications were submitted to the County. Discretionary development applications are subject to conditions of approval that require consistency with General Plan goals and objectives. A series of discretionary development applications for Commercial Cannabis were made available to the public for the first time on November 18, 2019. The series of discretionary development applications for Commercial Cannabis Pre-Applications, Commercial Cannabis Use Permits, and Commercial Cannabis Annual Operating Permits. The discretionary development applications received by the Planning and Building Department during calendar year 2019, including Commercial Cannabis applications are summarized in Table 1 below (on the next page).



 Table 1: Summary of Discretionary Development Applications Filed in 2019

	Applications Submitted in 2019				
Application Types	New Request	Approved	Denied/ Withdrawn/ Unpaid/Hold	Still in Process	
Commercial Cannabis	23			23	
Conditional Use Permits	38	21	6	11	
Design Review Permits	12	4	1	7	
Development Agreements					
Development Plans	10	1	1	8	
Discretionary Certificates of Compliance	4	1	0	3	
General Plan Amendments ₁	1			1	
Minor Use Permits	2	1	1		
Parcel Maps	18	3	2	13	
Pre-Applications	17	5	2	10	
Rezones1	6	1		5	
Specific Plans	1			1	
Subdivision Maps	12	2		10	
Temporary Use Permits	16	15		1	
Variances	6		1	5	
Williamson Act Contracts					
Totals	166	54	14	98	

Table 1 Notes:

1. Table only identifies applications initiated in 2019.

2. County-initiated projects [("Gov") files, County-initiated General Plan Policy Amendments, Zoning Ordinance revisions] and administrative projects [Lot Line Adjustments, Vacation Home Rentals, and Site Plan Reviews] are not included.

3. Multiple discretionary development applications may be filed for the same project. For application details, refer to the Planning Services "eTRAKiT" webpage below: <u>https://edcgov.trakit.net/eTRAKiT/Search/project.aspx</u>



7. ADDITIONAL CONTENT

A. Review of: Interagency or intergovernmental coordination efforts and identify areas for improvement. This may include participation in a regional blueprint or partnerships with State or Federal programs.

During 2019, the County continued ongoing intergovernmental coordination with the City of Placerville regarding City/County housing programs and various opportunities to streamline delivery of public services and programs. The County also coordinated regional transportation planning efforts with the El Dorado County Transportation Commission (EDCTC) including participation in monthly meetings with EDCTC staff, stakeholder and technical advisory committees for various grant funded projects, the SB 743 Implementation Project, the Regional Transportation Plan (RTP) Update, and the Active Transportation Plan (ATP) Update. The County also coordinated with the Sacramento Area Council of Governments (SACOG) by participating in meetings with SACOG's Regional Planning Partnership, Planners Committee, SB743 Implementation Working Group, Model Update Working Group, and Regional Smart Region ITS Partnership. Ongoing coordination efforts included providing input in the updates to the region's long-range Metropolitan Transportation Plan/Sustainable Communities Strategy (MTP/SCS), distribution of affordable housing in the region, Regional Housing Needs Assessment (RHNA) and planning efforts related to land use, transportation, and air quality. During 2019, the County also participated with Caltrans on Caltrans District 3 Region Managed Lanes Working Group, Broadband coordination, Caltrans Hot Spots study and began coordination efforts with the Tahoe Regional Planning Agency (TRPA) on the update to their travel demand model and implementation of SB 743.

B. Review of: The implementation of mitigation measures from the General Plan Final Environmental Impact Report or Negative Declaration.

The review of the implementation of the mitigation measures is addressed in the "General Plan Implementation" section of this report.

C. Review of: Equity planning considerations of the General Plan, such as impacts on particular ethnic or socioeconomic population groups (i.e., environmental justice issues).

The review of the equity planning consideration of the General Plan, such as impacts on particular ethnic or socioeconomic population groups (environmental justice) were not analyzed or addressed as a separate element component of the 2004 General Plan. The California Environmental Protection Agency (EPA) created an Environmental Justice Task Force in 2016. The Environmental Justice Task Force's mission is to facilitate the use of environmental justice considerations in compliance and enforcement programs and enhance communications with community members to maximize benefits in disproportionately impacted areas. The Environmental Justice Task Force has conducted separate initiatives in parts of Fresno and Los Angeles with the goal of



increasing compliance with environmental laws in these areas. The EPA has developed "CalEnvironScreen Version 3.0," which is a screening tool used to help identify California communities that are disproportionately burdened by multiple sources of pollution. In 2019, according to this data source, El Dorado County continues to rank between the lowest 20% of California communities with multiple sources of pollution; therefore, making El Dorado County a low risk for environmental justice issues. Additional information can be found at the California EPA website at https://calepa.ca.gov/envjustice/. Further analysis will be required to identify Disadvantaged Unincorporated Communities (DUCs), ethnic, or socioeconomic population groups in El Dorado County. If these disadvantaged communities are identified, then it will trigger the need to create a scope of work to adopt an environmental justice element, or environmental justice goals, policies, and objectives integrated into other elements such as the Land Use and Housing Element of the General Plan.

D. Summarize efforts to: Promote infill development, reuse, and redevelopment particularly in underserved areas while preserving cultural and historic resources.

The County's Mixed Use Design Manual, adopted in December 2015, was developed to provide a framework for good design that promotes economic and cultural revitalization while respecting historical foundations, including El Dorado County's historic Gold Rush heritage. For excellence in design, the Mixed Use Design Manual won the 2017 Award of Excellence in Urban Design from the California Chapter of the American Planning Association, Sacramento Valley Section. The Mixed Use Design Manual is available on the County website:

https://www.edcgov.us/government/longrangeplanning/landuse/supportingdocumen ts/feirjuly2015/documents/Mixed-Use-Design-Manual-Final-12-15-2015.pdf

As of calendar year 2019, two developers are considering mixed-use projects but have not yet submitted complete applications.

E. Summarize efforts to: Protect environmental and agricultural resources and other natural resources.

In 2019, the efforts to protect environmental, agricultural resources, and other natural resources were ongoing implementation of the existing implementation measures. The County of El Dorado does not have anything further to declare that was not already addressed in other sections of this report.

F. Summarize efforts to: Encourage efficient development patterns.

The 2004 General Plan includes vision statements, goals and objectives that encourage efficient development patterns. The development of these visions and strategies serves to provide for the underlying approach of the General Plan. This approach is the identification of distinct planning concept areas where growth will be directed as a



means of providing for a more manageable land use pattern. The concepts of the Plan also recognize that differing levels of service will occur within community and rural areas, as noted below:

- 1. Community Regions where growth will be directed and facilitated;
- 2. Rural Centers where growth and commercial activities will be directed to serve the larger Rural Regions; and
- 3. Rural Regions where resource-based activities are located will be enhanced while accommodating reasonable growth.

In 2019, 166 Discretionary Development Applications (see Table 1 on page 30) were submitted to the County. Conditions of approval require a finding of consistency with the General Plan Vision, Goals and Objectives supporting efficient development patterns.

G. Describe the jurisdiction's strategy for: Economic development - Depending on the needs of your jurisdiction, this analysis could include information on the ratio of jobs to dwelling units, tax revenues, demographics, census information, etc.

The Office of Economic Development, under the Chief Administrative Office, was established to implement the County's economic development strategy. The Office of Economic Development was reassigned from the Chief Administrative Office to the Planning and Building Department on January 29, 2019 by Board of Supervisors Executed Resolution 012-2019 (Refer to the County's online <u>Agenda Calendar</u>, Board of Supervisors Agenda Date: 1/29/2019, Item 31, Legistar file: 19-0033). In calendar year 2019, the Office of Economic Development accomplished several key activities to further the County's economic development goals. These details are discussed in the Economic Development Element section of this report.

H. Describe the jurisdiction's strategy for: Monitoring long-term growth - For example: population growth, employment growth, land use development, and the provision of adequate supporting public services and infrastructure.

General Plan Policies 2.9.1.1 and 2.9.1.2 direct that the County shall monitor on an annual basis and every five years, the rate at which the land inventory is developed, the population and employment growth of the County, and other useful indicators of the County's growth. If the results of this monitoring process indicate that the distribution of growth varies significantly from the major assumptions of this Plan, the County shall make appropriate adjustments to the Plan's development potential by General Plan amendment. In addition to the annual reporting and monitoring data found in this report, the next five-year review for 2016-2020 is anticipated to be completed in October 2021.



I. Outline department goals, objectives, and responsibilities, as they relate to land use planning.

The Planning and Building Department, Planning Services Division, Long Range Planning (LRP) unit is responsible for assisting the Board of Supervisors in developing policies, plans, ordinances, and programs that support the goals and objectives of the County's General Plan. Long range planning involves highly complex and diverse land use and transportation decisions that require a careful balancing of competing economic, environmental, and social interests. Long Range Planning's Mission Statement is to "Serve the needs of El Dorado County's current and future residents, businesses and visitors by providing accurate information, impartial analysis and forums for stakeholder discussions to support well-informed long range planning decisions, and facilitating implementation of Board-adopted plans, policies and ordinances."

On March 5, 2019, the Board endorsed the "Long Range Planning Project Prioritization Matrix for Fiscal Year 2019-20. (Refer to the County's online <u>Agenda Calendar</u>, Board of Supervisors Agenda Date: 3/5/2019, Legistar file: 19-0311)." This matrix prioritized all major County-initiated land use, housing, and stormwater management projects managed by LRP staff. It also included a list of other LRP projects and ongoing responsibilities. On March 17, 2020, an updated Long Range Planning Project Prioritization Matrix for Fiscal Year 2020-21 was presented to the Board of Supervisors for review and direction on new projects to be prioritized and allocation of funding and resources. (Refer to the County's online <u>Agenda Calendar</u>, Board of Supervisors Agenda Date: 3/17/2020, Legistar file: 20-0314).

J. Perform a regional or sub-regional outlook of population growth, housing, job generation, and other socioeconomic trends.

In 2019, Sacramento Area Council of Government (SACOG) staff reached out to El Dorado County long range planning land use and transportation staff early in the planning process for the 2020 Metropolitan Transportation Plan/Sustainable Communities Strategy (MTP/SCS) for input on the growth projections for housing units and jobs from 2016 to 2035 and 2016 to 2040. In March 2019, County planning staff approved, in concept, the draft growth projections for unincorporated area of El Dorado County for the 2020 MTP/SCS. Staff reviewed the final growth projections and found them to be substantially consistent with the draft growth projections. The SACOG Board adopted the 2020 MTP/SCS on November 18, 2019. Additional information can be found on the SACOG website at: https://www.sacog.org/2020-metropolitan-transportation-plansustainable-communities-strategy-update



K. Summarize the comments of other boards and commissions on the general plan implementation.

In 2019, staff did not receive any comments from the Board of Supervisors or the Planning Commission regarding the general plan implementation.

L. Identify and monitor customer service improvements and methods to encourage public involvement in planning activities.

In 2019, the Planning and Building Department's focus was to enhance customer service by providing more accurate and timely responses to customers, streamlining procedures, and accepting applications. The Economic Development Division took the lead on implementation of various efforts to improve customer service and to develop corresponding performance measures:

- Establish a baseline (e.g., develop and conduct a survey to discover deficiencies in customer service);
- Post the Ombudsman at the door to interview customers as they exit the Planning and Building Department;
- Determine analytical approach to gauge average amount of staff time to process a discretionary permit;
- Conduct studies to analyze the number of permits processed, the number of referrals to the Ombudsman, the number of referrals to Code Enforcement, the number of appeals, and other data points;
- Use "staple me to a process" method (i.e., follow random applications through the process) to determine where there are inefficiencies in current processes; and
- Develop customer-focused procedures, including more user-friendly applications, which make it easier to apply for permits.

In addition, the County of El Dorado continues to make the "California Public Records Act (PRA) Request Submission and Retrieval System" available online. http://eldoradocountyca.mycusthelp.com/WEBAPP/ rs/(S(urs2lhsit4vyq1dt5pr2ns0c))/supporthome.aspx

M. Review and summarize grant administration for land use planning activities.

The County administers various grant-funded projects for advancing land use planning activities and support implementation of the General Plan. Below is a summary of the grants administered during the 2019 calendar year.



Long Range Planning Program Summary

On December 10, 2019, the County was conditionally awarded \$310,000 in Senate Bill 2 (SB2) state grant funding. The SB2 funding is for housing-related activities that include design standards for multi-family residential development and pre-approved Accessory Dwelling Unit (ADU) Plan Program. The ADU plan program is projected to encourage the construction of ADUs by offering property owners a pre-approved ADU building plan and optional facades.

Economic Development Program Summary

During 2019, the Office of Economic Development continued the ongoing collaborative project with the El Dorado County Transportation Commission (EDCTC) on the El Dorado Hills Business Park Community Transportation Plan, which will address current and future transportation needs while developing a unified vision for the future development of the El Dorado Hills Business Park. The Office of Economic Development allocated \$18,000 in matching funds towards the overall project grant of \$144,000 dollars, which was awarded on August 13, 2018, as part of the Federal Highway Administration State Planning and Research Part 1 program. The EDCTC is collaborating with the County and other agencies as needed to create a plan for the business park that is supported by and effectively serves stakeholders, tenants, patrons, and the general public. The vision for future development of the business park may require rezoning and general plan amendments to allow additional uses that will complement the vision.

Department of Transportation Program Summary for Grant Funded Projects

During 2019, the Department of Transportation completed several roadway, bridge, active transportation, storm damage repair and erosion control projects for both the West Slope and the Lake Tahoe Basin utilizing a variety of grant funding sources. The projects and funding sources are summarized below.

West Slope:

<u>Airport Road Storm Drainage</u>: Approximately 30-feet of slope adjacent the roadway had slipped out due to the uprooting of a large oak tree. This left a steep vertical at the edge of pavement. Geotechnical investigation of subsurface material was necessary with complex permanent repairs. The project utilized Federal Disaster Funding, State Disaster Relief, and Road Funds.

Blair Road at EID Canal – Bridge Replacement: The project included replacement of the bridge with culverts at the EID canal crossing, widening and minor alignment at the bridge approaches. The project utilized Highway Bridge Program (HBP) federal funds, Caltrans Regional Surface Transportation Program (RSTP) exchange funds, and Road Funds.



Bucks Bar Road Storm Drainage: An existing culvert under Bucks Bar Road was failing. A sinkhole opened up in line with an existing culvert at the pavement elevation. Permanent repairs required a full road closure and included a full culvert replacement. The project utilized Federal Disaster Funding, State Disaster Relief, and Road Funds.

<u>Cable Road Storm Damage</u>: High volumes of water caused a significant amount of erosion around the culvert and the adjacent slopes. Permanent repairs included replacement of the existing culvert and slope repairs. The project utilized Federal Disaster Funding, State Disaster Relief, and Road Funds.

<u>**Consumnes Mine Road Bridge Storm Damage</u>**: The open space behind the open abutment face had been filled with large boulders and finer rock. During heavy rains, the water levels rose, washing out the rock and finer materials leaving the abutment wall unsupported. The permanent repairs were complex and required significant structural work. The project utilized Federal Disaster Funding, State Disaster Relief, and Road Funds.</u>

<u>**Consumnes Mine Road Bridge Storm Damage (Location 1)</u></u>: Approximately 110-feet of roadway slid out, resulting in a loss of 15-feet of roadway/shoulder width. The permanent repairs were complex and required structural and drainage work. The project utilized Federal Disaster Funding, State Disaster Relief, and Road Funds.</u>**

<u>**Consumnes Mine Road Bridge Storm Damage (Location 2)**</u>: Approximately 100-feet of roadway slid out, resulting in a loss of 10 feet of roadway/shoulder width. The permanent repairs were complex and required structural and drainage work. The project utilized Federal Disaster Funding, State Disaster Relief, and Road Funds.

<u>El Dorado Trail – Los Trampas to Halcon</u>: The project included the design and construction of an extension of the El Dorado Trail from the terminus at Los Trampas Drive to Halcon Road. The project utilized Congestion Mitigation Air Quality (CMAQ), State Park Recreation Trail Program (RTP), Transportation Development Act (TDA), and Pollock Pines/Camino Park Zone of Benefit (ZOB) funds.

Fort Jim Road Storm Damage: The 10-foot diameter culvert under Fort Jim at Weber Creek failed, resulting in sinkholes and roadway failures. The permanent repairs are complex and required structural and drainage work. The project utilized Federal Disaster Funding, State Disaster Relief, and Road Funds.

Francisco Drive ADA Improvements Project: The Project consisted of Americans with Disabilities Act (ADA) improvements at two locations adjacent to Lake Forest Elementary School (School) and Windsor Point Park (Park) in El Dorado Hills. At the Francisco and Schooner Drive intersection, the Project entailed relocating the crosswalk on Francisco Drive to the other side of the Schooner Drive intersection (creating a more



direct route to the School, Park and existing sidewalks). The crosswalk on Schooner was improved with a new delineation. New ADA compliant curbs were installed where warranted to accommodate crosswalks. At the Francisco Drive and Kensington Drive intersection, the Project entailed improving the existing crosswalk delineation, installing new ADA compliant curb ramps and replacing approximately 200 feet of concrete sidewalk. The Project utilized Federal Hazard Elimination funds and Rural Regional Surface Transportation Program (RSTP) funds.

Happy Valley Road Storm Damage: Roadside slip out approximately one mile from the intersection of Happy Valley Road and Mount Aukum Road. The repairs included repairing the roadway to allow one lane in each direction. The project utilized Federal Disaster Funding, State Disaster Relief, and Road Funds.

Happy Valley Road at EID Canal Bridge: The project included replacement of the bridge at the EID canal crossing, widening and minor improvements at the bridge approaches. The project utilized Highway Bridge Program (HBP) federal funds with Road Fund local funding.

<u>Ice House Road at Jones Fork Silver Creek Bridge Maintenance</u>: The project included joint and paint maintenance work and replacement of the bridge bearings. The project utilized Highway Bridge Program (HBP) and SMUD Upper American River Project Cooperative Agreement funds.

Kyburz Drive Storm Damage: The project permanent repairs included replacement of the existing culver, reconstruction of the damaged roadway and debris cleanup. The project utilized Federal Disaster Funding, State Disaster Relief, and Road Funds.

<u>Mt. Aukum Road Storm Damage</u>: The project permanent repairs included replacing the existing culvert that varied in depth from 34-feet to 54-feet, under Mt. Aukum. The project utilized Federal Disaster Funding, State Disaster Relief, and Road Funds.

Newtown Road Storm Damage: Approximately 120-feet of roadway slip out adjacent to the westbound shoulder of Newtown Road near the eastern entrance to Fort Jim Road, leaving a near vertical at the edge of pavement. Subsequent to the initial slide the pavement on the westbound lane had been compromised. Permanent repairs were complex, including significant structural work. The project utilized Federal Disaster Funding, State Disaster Relief, and Road Funds.

Pony Express Trail Storm Damage: The project included repair of a slip on the north side of the roadway 0.6 mile east of Sly Park Road. The project utilized Federal Disaster Funding, State Disaster Relief, and Road Funds.



<u>Silver Fork Road at South Fork American River – Bridge Rehabilitation</u>: The Project included the rehabilitation of the bridge at the South Fork American River, including replacing the deck with a wider deck. The Project utilized Highway Bridge Program (HBP) federal funds.

<u>Starkes Grade Road Storm Damage</u>: The project repaired the pavement that had slipped several feet northwest of the roadway. Permanent repairs were complex with structure work. The project utilized Federal Disaster Funding, State Disaster Relief, and Road Funds.

Tahoe Basin:

<u>Elks Club Drive Road Storm Damage</u>: A sinkhole appeared in the roadway due to a failed pipe with oversaturated road base. The project included replacement of the existing culvert and reconstruction of the roadway. The project utilized Federal Disaster Funding, State Disaster Relief, and Road Funds.

Fallen Leaf/Tahoe Mountain Roads Storm Damage: The project repaired the washout between Marina and Glen Alpine Road. The seasonal stream overtopped the bank and washed out the road in two locations. The project anticipated utilizing Federal Disaster Funding, State Disaster Relief, and Road Funds.

Lakeview Avenue Storm Damage: High flows between Silvertip and Saturn caused slope failure, roadway failure, and curb and gutter failure. The project anticipated utilizing Federal Disaster Funding, State Disaster Relief, and Road Funds.

Montgomery Estates Area 2 Erosion Control Project: The project is bounded by Pioneer Trail to the south, Trout Creek to the east and Cold Creek to the west. The project reduces the transport of fine sediment by constructing water quality best management practices (BMPs) prior to reaching Cold Creek and Trout Creek to the maximum extent practicable. The project utilized State Water Resources Control Board funding, Tahoe Regional Planning Agency (TRPA) Water Quality funding, United States Forest Service planning grant, and United States Forest Service Site Improvement grant.

Montgomery Estates Area 3 Erosion Control Project: Trout Creek bound the project to the west, and Cold Creek to the north, and Pioneer Trail to the south. The project reduces the transport of fine sediment by constructing water quality best management practices (BMPs) prior to reaching Cold Creek and Trout Creek to the maximum extent practicable. The project utilized TRPA Water Quality funding, United States Forest Service planning grant, and United States Forest Service Site Improvement grant.



Tahoe Hills Erosion Control Project: The project is within the Tahoe Hills subdivision which is bordered by Highway 89 to the north and south, and by Lake Tahoe to the east. The project area encompasses County ROW, Caltrans ROW, California Tahoe Conservancy, United States Forest Service, and privately owned property. The main goal is to reduce the very fine and fine sediment from the Tahoe Hills subdivision which will ultimately improve the clarity of Lake Tahoe. The project utilized a California Tahoe Conservancy planning grant, TRPA Water Quality grant, United States Forest Service planning grant, and United States Forest Service Site Improvement grant.

N. Provide a technology review such as implementation of Geographic Information Systems (GIS) or establishment of websites.

In 2019, the County continues with ongoing implementation of two new electronic land management tools launched in 2018. The Planning and Building Department developed a new "TRAKiT" planning, permitting, and parcel management system that replaced the antiquated Land Management Information System (LMIS). The public has access to



discretionary applications, building permits, the ability to schedule building permit inspections, and research existing code enforcement cases via the following hyperlink: <u>https://edcgov.trakit.net/eTRAKiT/Search/project.aspx</u>. In addition, the public can pay for certain building permit fees online via credit card payment.

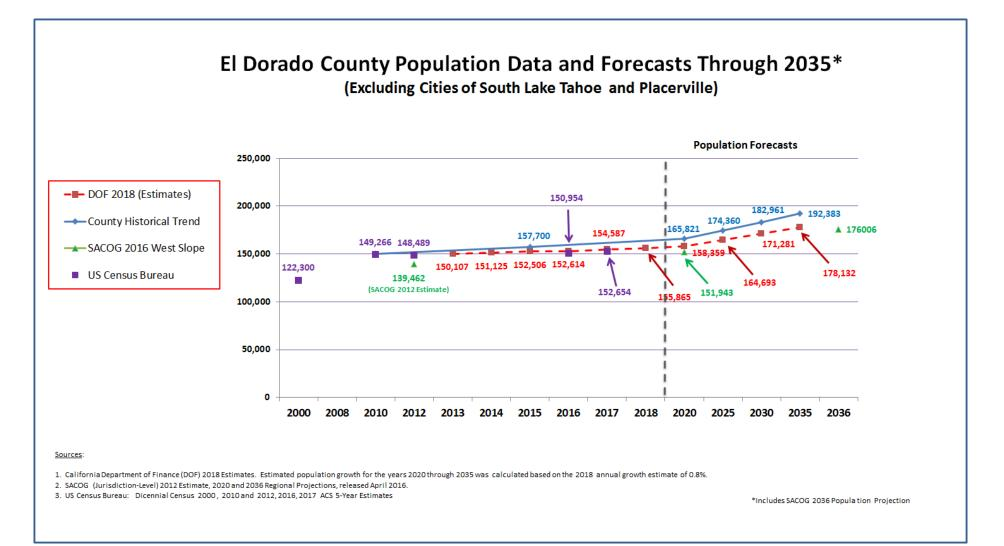
The Assessor's Office implemented a new "Megabyte" property tax management system that replaced their aging mainframe based system. The new system, purchased from Megabyte Property Tax Systems of Rocklin, CA, was part of the County's transition away from an old, costly mainframe system to more current, cost-effective, server-based system for many of its internal processes. The new Megabyte system provides a fully

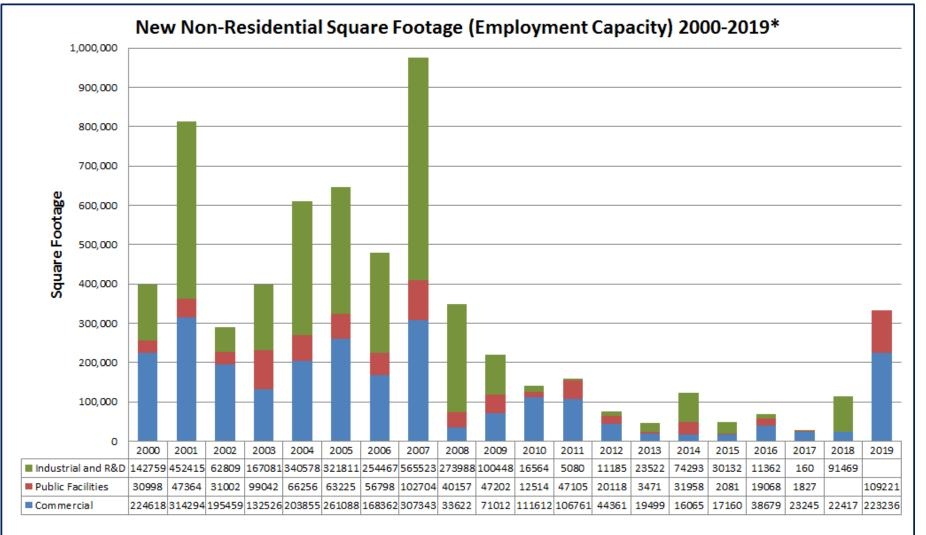
integrated functionality the County has been missing among the County Assessor, Auditor-Controller, and Treasurer-Tax Collector, which all have a hand in the administration of property taxes. The unified system leads to internal efficiencies and cost savings to the County.

fyo				Q, Quick Search	₩ Cart (S
EI D	orado County California				
Tax Deta To pay an item, ac debit card fees du	d it to the cart. Multiple	cart items can be	paid at once to avoid multiple		
D TAXS 1ASS	ESSMENT INFO * TAXCODE	INFO		Quick Menu	
ASMT 099-170-077-000	PARCEL 099-170-077-000	YEAR 2018	VIEW TAX BILL	SEARCH VIEW/PRINT TAX	9ILL

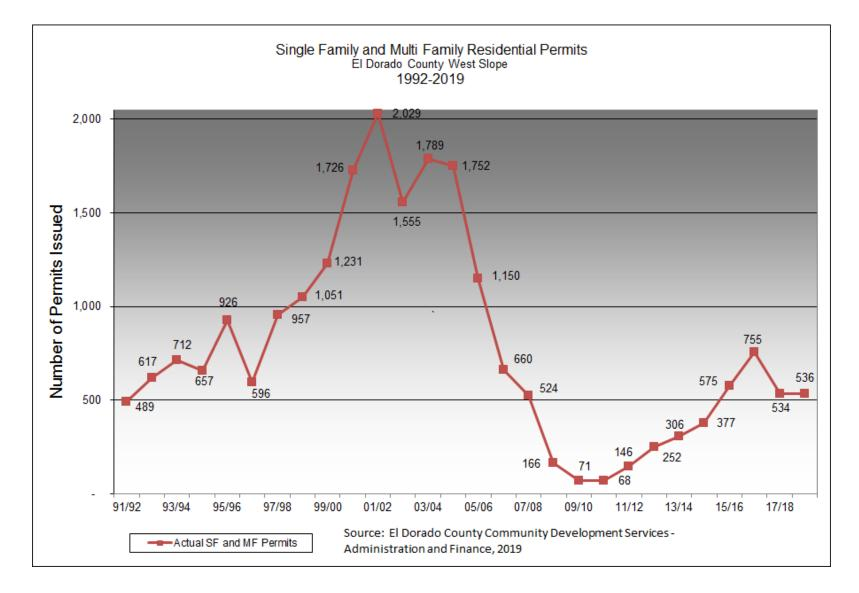
The Megabyte system has a research tool that provides the public with property information online and is available at: <u>https://parcel.edcgov.us/</u>.

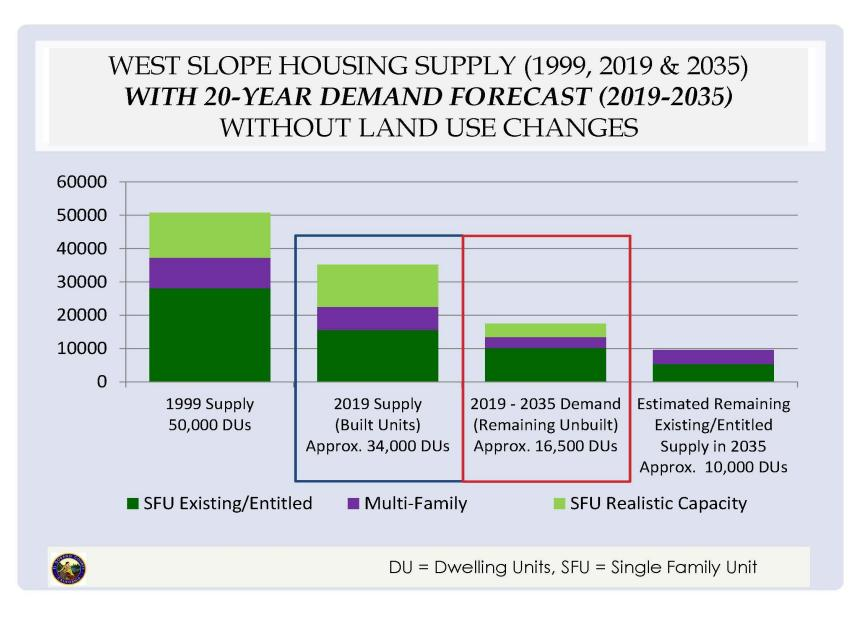
In 2019, both land management tools have undergone implementation troubleshooting in their rolling out phase, which is expected to occur with the implementation of any new technology database.





*Square footage/employment capacity is based on the 2002 EPS Land Use Forecasts for the Draft 2004 General Plan. <u>Sources:</u> El Dorado County Planning/Building Department and Surveyor's office , 2019.





	Incomplete Implementation Measure Summary* 2019 Sta							
	*This is a summary of General Plan Implementation Measures and should be used for reference purposes only. For the full text of these measures, see the 2004 General Plan posted on the County website at: https://www.edcgov.us/Government/Planning/pages/Adopted_General_Plan.aspx							
	AGRICULTURE AND FORESTRY ELEMENT (12 Total; 9 Complete [75%]; 3 In Progress [25%])							
1	AF-C	Develop and implement a procedure for evaluating suitability of land for forest production uses; a process to review and update The Procedure for Evaluating the Suitability of Land for Agricultural Use (1993); and to implement recommendations.	In Progress					
2	AF-F(1)	Establish a threshold of significance for loss of agricultural land, a procedure for evaluating a project's contribution to the loss, and means to mitigate losses so that the established threshold is not exceeded. Establish threshold within five years of General Plan adoption.	In Progress					
3	AF-F(2)	See Measure AF-F1 above. Establish procedure for review and mitigation within eight years of General Plan adoption.	In Progress					
	CONSERVATION	AND OPEN SPACE ELEMENT (19 Total; 14 Complete [74%]; 5 In Progress [26%])						
1	CO-Q	Develop and adopt a Cultural Resources Preservation Ordinance, consistent with Policy 7.5.1.1.	In Progress					
2	CO-R	Maintain a confidential cultural resources database of prehistoric and historic resources, including location and condition of pioneer cemetery sites. Information may be made available consistent with state and federal law.	In Progress					
3	CO-S	Investigate becoming a Certified Local Government through the State Office of Historic Preservation.	In Progress					
4	CO-T(1)	Work with State Department of Parks and Recreation to identify viewshed of Marshall Gold Discovery State Historic Park (Coloma) and establish guidelines for development within that viewshed. Identify viewshed within four years of General Plan adoption.	In Progress					
5	CO-T(2)	See Measure CO-T1 above. Adopt standards within six years of General Plan adoption.	In Progress					

	Incomplete Measure Implementation Measure Summary*							
	*This is a summary of General Plan Implementation Measures and should be used for reference purposes only. For the full text of these measures, see the 2004 General Plan posted on the County website at: https://www.edcgov.us/Government/Planning/pages/Adopted_General_Plan.aspx							
	ECONOMIC DEVELOPMENT ELEMENT (48 Total; 48 Complete [100%])							
	HOUSING ELEM	ENT (40 Total; 33 Complete [82%]; 7 In Progress [18%])						
1	HO-2013-13	Identify additional opportunities to further streamline the procedures for affordable housing projects while maintaining adequate levels of public review (300 units). (Government Code Section 65583 and Government Code Section 65920 et seq.) [Policies HO-1.3, HO-1.7, HO-1.16 and HO-1.18]	In Progress					
2	HO-2013-14	Assist developers with incentives addressing barriers to infill development. (150 units) [Policy HO-1.5]	In Progress					
3	HO-2013-17	Track the approval and status of employee housing, including farm worker housing. [Policies HO-1.9 and HO-1.21]	In Progress					
4	HO-2013-23	Adopt measures to encourage retention of mobile home and manufactured home housing, aid in relocation and provide compensation to owners and residents. [Policies HO-2.5, HO-3.3 and HO-3.4]	In Progress					
5	HO-2013-27	Explore models to encourage the creation of housing for persons with special needs, including developmental disabilities. Government Code Section 65583(e),[Policies HO-4.2 and HO-4.3]	In Progress					
6	HO-2013-36	Explore options to expand the TIM Fee Offset for Developments with Affordable Housing policy to include developments of less than five units along with incentives for affordable workforce housing, including agricultural employee housing. [Policy HO-1.25]	In Progress					
7	HO-2013-37	Explore options that will encourage and assist in the retention and rehabilitation of rental housing stock to conserve the rental stock. [Policies HO-2.3 and HO-2.4]	In Progress					

	Incomplete Measure	Implementation Measure Summary*	2019 Status						
	*This is a summary of General Plan Implementation Measures and should be used for reference purposes only. For the full text of these measures, see the 2004 General Plan posted on the County website at: https://www.edcgov.us/Government/Planning/pages/Adopted_General_Plan.aspx								
	LAND USE ELEMENT (22 Total; 14 Complete [64%]; 5 In Progress [23%]; 3 Remaining [13%])								
1	LU-E	Review and identify needed revisions to the County Design and Improvements Standards Manual	In Progress						
2	LU-H[1]	Develop and implement a program that addresses preservation of community separation, as outlined in Policy 2.5.1.3 [2004 General Plan EIR Mitigation Measure 5.1-2]. Program shall address provisions for a parcel analysis and parcel consolidation/transfer of development rights.	Remaining						
3	LU-H[2]	See LU-H (1) above. Complete parcel analysis and make recommendation(s) to the Board of Supervisors within five years of General Plan adoption.	Remaining						
4	LU-I	Inventory potential scenic corridors and prepare a Scenic Corridor Ordinance; should include development standards, provisions for avoidance of ridgeline development, and off-premise sign amortization.	In Progress						
5	LU-J	Review State Route 49 for possible State Scenic Highway status; prepare documentation for identified segments	In Progress						
6	LU-O	Coordinate with the Tahoe Regional Planning Agency (TRPA) and other agencies in the Tahoe Basin: 1) Prepare and adopt Community Plan for Tahoma/Meeks Bay area; 2) Identify additional affordable housing opportunities; 3) Modify County's Zoning Ordinance to be consistent with TRPA Code of Ordinances and Plan Area Statements; 4) Implement actions recommended in TRPA's periodic threshold evaluation reports.	In Progress						
7	LU-P	Establish a program including appropriate criteria for designating Opportunity Areas; program shall include setting priorities for public infrastructure and funding support.	In Progress						
8	LU-Q	Promote Infill Development; program shall link to land-use, housing, air quality, transportation and circulation strategies that support development within existing communities, reduce vehicle miles traveled, increase energy efficiency, and encourage development of affordable housing. (See General Plan page 52 for list of program components).	Remaining						

	Incomplete Measure	Implementation Measure Summary*	2019 Status					
	*This is a summary of General Plan Implementation Measures and should be used for reference purposes only. For the full text of these measures, see the 2004 General Plan posted on the County website at: https://www.edcgov.us/Government/Planning/pages/Adopted_General_Plan.aspx							
	PARKS AND RECREATION ELEMENT (14 Total; 8 Complete [57%]; 5 In Progress [36%]; 1 Remaining [7%])							
1	PR-B	Develop and implement a program to identify and pursue alternative methods to fund and/or support acquisition and operation of parks and recreation facilities, including raw land.	In Progress					
2	PR-D	Plan for and develop interpretive centers for historical trails and sites.	In Progress					
3	PR-H	Develop and implement a parks and recreation fee program that addresses: (A) For projects subject to Quimby Act requirements, additional fees for actual construction and maintenance of parks and recreation facilities; (B) For projects not subject to Quimby Act requirements, fees for acquisition of parkland and for construction and maintenance of parks and recreation facilities; (C) Coordination with local parks and recreation recreation providers regarding fee collection and disbursement to those providers.	In Progress					
4	PR-J(1)	Establish a working group or formal contacts to coordinate actions of County agencies and resource-based recreation providers in the county.	In Progress					
5	PR-J(2)	See Measure PR-J1 above. Develop plan to address planning and project review within three years thereafter. Coordination will be ongoing.	In Progress					
6	PR-M	Identify a suitable location and work with the El Dorado County Fair to move the fairgrounds from its existing site.	Remaining					
	PUBLIC HEALTH	, SAFETY AND NOISE ELEMENT (25 Total; 24 Complete [96%]; 1 In Progress [4%])						
1	HS-J	Establish a working group to address cross-jurisdictional noise issues (see General Plan page 130 for list of jurisdictions to be included.)	In Progress					
	PUBLIC SERVICE	S AND UTILITIES ELEMENT (22 Total; 19 Complete [86%]; 3 In Progress [14%])						
1	PS-N	Establish a formal means to coordinate long-term planning process with private utility providers regarding the location and types of future utility delivery facilities including: undergrounding of utilities; reservation of rights-of-way; use of open space/greenbelts for transmission lines; appropriate distances from school sites.	In Progress					
2	PS-R	Develop a program for attracting a four-year college or university to the county.	In Progress					
3	PS-S	Provide support for development of a performing arts center.	In Progress					

	Incomplete Measure	Implementation Measure Summary*	2019 Status
	*Th	is is a summary of General Plan Implementation Measures and should be used for reference purposes onl For the full text of these measures, see the 2004 General Plan posted on the County website at: https://www.edcgov.us/Government/Planning/pages/Adopted_General_Plan.aspx	у.
	TRANSPORTATI	ON AND CIRCULATION ELEMENT (27 Total; 15 Complete [55%]; 8 In Progress [30%]; 4 Remaining [15%])	
1	TC-C	Revise and update the Design and Improvement Standards Manual (See General Plan page 79 for details)	In Progress
2	TC-E	Develop and adopt an ordinance to protect rights-of-way for future road improvements from encroachment by new development.	In Progress
3	TC-G	Work with the cities of Placerville and South Lake Tahoe to establish a system of designated truck routes through urban areas.	In Progress
4	TC-J	Work with the El Dorado County Transportation Commission (EDCTC), Tahoe Transportation District, Tahoe Regional Planning Agency and other agencies to identify rights-of-way needs within designated transit corridors and to acquire needed rights-of-way.	Remaining
5	TC-Q	Work with El Dorado County Transportation Commission (EDCTC), Sacramento Area Council of Governments (SACOG), City of Folsom and Sacramento Regional Transit to support expansion of rail service in El Dorado County.	Remaining
6	TC-R	Participate with EDCTC, EI Dorado County Transit Authority (EDCTA), SACOG, City of Folsom and Sacramento Regional Transit to support identification and designation of Transit Corridors.	Remaining
7	TC-U	Revise the County Design and Improvement Standards Manual to allow for narrower streets and roadways [2004 General Plan EIR Mitigation Measure 5.3-2]; standards should recognize need to minimize visual impacts, preserve rural character, and ensure neighborhood quality consistent with emergency access needs;on-street parking, and vehicular and pedestrian safety.	In Progress
8	TC-V(2)	Implement a mechanism for all new discretionary and ministerial development that would access Latrobe Road or White Rock Road, designed to ensure 2025 p.m. peak hour volumes on El Dorado Hills Blvd., Latrobe Road, and White Rock Road do not exceed minimum acceptable LOS thresholds. (See General Plan page 84 for more details.)	In Progress
9	TC-V(3)	Identify right-of-way needed for potential establishment of a frequent transit service operating on exclusive right-of-way to the El Dorado Hills Business Park from residential communities in El Dorado County and from the City of Folsom.	In Progress
10	TC-W	Develop a procedure to review truck routes associated with discretionary projects to ensure project-related heavy truck traffic noise impacts are minimized. [2004 General Plan EIR Mitigation Measure 5.10-1(b)]	Remaining
11	TC-X	Develop and adopt a formal program to review signalized intersections that may benefit from synchronization. Include synchronization of intersections that could benefit in the Capital Improvement Program. [2004 General Plan EIR Mitigation Measure 5.11-4]	In Progress
12	TC-Y	Update the Land Development Manual (County Design and Improvements Standards Manual) to incorporate elements in support of all users, including but not limited to Complete Streets design where appropriate for new higher-density developments.	In Progress

APPENDIX C – 2019 Housing Element Implementation Annual Progress Report

Jurisdiction	Unincorporated]	ANNU	JAL ELEME	ENT PRO	GRESS F	REPORT			Note: "+" in	ndicates an o	optional field	d					
Reporting Year	2019	(Jan. 1 - Dec. 31)		н	ousing Ele	ment Im	plementa		CR Title 25 §	6203)	Cells in grey co	ontain auto-calcu	ulation formulas						
r									-	-									
									Table A										
							Housin	ng Develop	ment App	lications S	ubmitted								
		Project Ident	ifier		Unit Ty		Date Application Submitted		F	Proposed Ur		bility by Ho	usehold Inco	omes		Total Approved Units by Project	Total Disapproved Units by Project	Streamlining	Notes
	1	1			2	3	4				5	1	1	1	6	7	8	9	10
Prior APN*	Current APN	Street Address	Project Name*	Local Jurisdiction Tracking ID*	Unit Category (SFA,SFD,2 to 4,5+,ADU,MH)	Tenure R=Renter O=Owner	Date Application Submitted	Very Low- Income Deed Restricted	Very Low- Income Non Deed Restricted	Low-Income Deed Restricted	Low-Income Non Deed Restricted	Moderate- Income Deed Restricted	Moderate- Income Non Deed Restricted	Above Moderate- Income	Total <u>PROPOSED</u> Units by Project	Total <u>APPROVED</u> Units by project	Total <u>DISAPPROVED</u> Units by Project (Auto-calculated Can Be Overwritten)	Was <u>APPLICATION</u> <u>SUBMITTED</u> Pursuant to GC 65913.4(b)? (SB 35 Streamlining)	Notes*
Summary Row: S	tart Data Entry Belo	w				1		48		0 44	0	0 0	0 2	2 1018	892	123	0	1	
	5146159 05440218,	SERVICE DRIVE	DIAMOND SPRINGS VILLAGE		5+	R	5/17/2019	48		32		c	1		81	81		Yes-But no action taken	SB 35 Application withdrawn
	32930115 and 32931020	FAITH LANE	DORADO OAKS	PD19-0005	5+	0	6/14/2019							218				No	IN PROGRESS
	32931010, 32931011, and 32931012	FAITH LANE	DORADO OAKS	PD19-0005	SF	o	6/14/2019							156	156			No	IN PROGRESS
	070-280-59	WILD CHAPAREL	TILDEN PARK		SFD	0	11/13/2008							3	3				IN PROGRESS
	051-461-37	COURTSIDE DR.	COURTSIDE MANOR 3		5+	R	11/7/2019			12					12		0		Approved
	123-040-11	BASS LAKE RD	SERRANO VILLAGE J7	PD18-0005	SFD	0	7/9/2018							65	65 51			No	IN PROGRESS
	12214008	RUSSI RANCH RD.	SERRANO VILLAGE A14		SFD	0	9/18/2018							51	51				IN PROGRESS
	8322154	3128 NAVION CT	Navion Court	PD19-0002	SFD	0	5/7/2019							1	1				IN PROGRESS
	8322154	3128 NAVION CT	Navion Court	PD19-0002	ADU 2 to 4	R	5/7/2019						1	1	3				IN PROGRESS
	8254305	3077 ESTEPA DR 1	Sunahara Triplex Residences	DR19-0002			5/21/2019							0	,			No	IN PROGRESS
	12610018	Salmon Falls Rd	TM08-1463-F La Canada	TM08-1463	SFD	0	4/2/2019							47	47			No	Approved
1	12357006	Sienna Ridge Road	Serrano Village J6	TM-F19-0001	SFD	0	1/22/2019	1		1				30	30	30	0	No	Approved
	11902050	Nicole Drive	TM-F19-0002 Bell Woods	TM-F19-0001 TM-F19-0002	SFD	0	3/19/2019	-				-	-	54	54			No	IN PROGRESS
	10921208	3459 ROBIN LN BLDG 1	Meadow Oak Townhomes (Previously PD04-0008)	PD19-0004	SFA	0	6/14/2019							6	6			No	IN PROGRESS
	8253115	3060 CAMBRIDGE RD	Cambridge Road Townhomes	TM-F19-0009	SFA	0	12/12/2019							12				No	IN PROGRESS
	11716048	Town Center West	Villages at Town Center West	PD-R19-0003	5+	R	10/25/2019							490	490			No	IN PROGRESS
		1					1								0				
															0				
										I				I	0				
	-					<u> </u>	+	+		+		+	+	+	0				
															0				
															0		0		
									<u> </u>						0		0		
						-		-				-	-		0		0		
L	1	1	1			1		1	1	1		1	1	1	0		0	1	

Jurisdiction	Unincorporated	
Reporting Year	2019	(Jan. 1 - Dec. 31)

		nual Bui				
	Unit Ty					
Prior APN*	Current APN	1 Street Address	Project Name*	Local Jurisdiction Tracking ID*	2 Unit Category (SFA,SFD,2 to 4,5+,ADU,MH)	3 Tenure R=Rente O=Owne
ummary Row: Sta	rt Data Entry Below 329112013	East Road	Scott	15 HOME 10801	SFD	0
	11617108 43240039	2845 Hotchkiss Ct 2801 Westview Drive	DPA	15-HOME-10891	SFD SFD	0
	329402010 331522005	3260 Grace Drive 515 CAPPELLA DRIVE	DPA DPA		SFD SFD SFD	0
	41381010 51502001	5032 Mount Pleasant Drive 1496 Sean Drive	DPA DPA		SFD SFD	0
	329162059 79121022	4331 BLANCHARD RD 4360 Fairglade Rd	DPA DPA		SFD SFD	0
	94020014 43224017	6500 Perry Creek Road 2901 Elmer St.	DPA MCC		SFD	0
	73313026 54422036	3085 Talking Mountain Trl 4243 Toyan Drive	MCC		SFD SFD SFD	0
	62390035 61061017	3158 Brauer Road 4231 Wild Lilac Lane	MCC		SFD	0
	101252059 8816006	3001 Polaris Ct 7055 UNION FLAT LN	MCC	-305927	SFD	Ö R
	31704003 5130040	1332 GOLD STRIKE DR 3421 TOWHEE LN		-306242	ADU	R
	31723047 6922025	2022 CABIAO RD 2680 NORTH SHINGLE RD		-305772 -307688	ADU ADU	R
	12431115 31725036	660 HILLVIEW CT 2519 MORTARA CIR		-311804	ADU	R
	8550007	3418 RIO VISTA WAY		-307959 -305562	ADU	R
	32503012 8219204 11053128	6973 SUNRISE LN 3119 ROYAL DR 734 CRESTA CT		-305260	ADU ADU	R R R
	11053128 9030011 10230013	734 CRESTA CT 4609 HILLWOOD DR 2449 SANFORD DR		267434 -303930 268574	ADU ADU ADU	R R O
	7020008 10932034	2449 SANFORD DR 3303 PONDEROSA RD 2515 BARNETT RANCH CT		-305997 -306272	ADU ADU ADU	R
	4812168 9502104	3211 NEWTOWN RD		-306261 -310261	ADU ADU ADU	R
	10011011 9913038	3141 OMO RANCH RD 1359 CABLE RD 4054 GRINDSTONE WAY		-306109 -304828	ADU ADU ADU	R
	9020052	4864 CRESCENT HILL LN		-310623	ADU	R
	8227102 32707037	3164 OAKWOOD RD 4047 SAYOMA LN		-311358 -311871	ADU ADU	R
	9115017 10508048	1654 PAMPAS LN 1081 EL CAMPO RD		-310992 -313443	ADU ADU	R
	10919125 7104031	5076 HIGHCREST DR 826 ORCHARD CT		-305973 -304333	ADU ADU	R
	7021043 7026107	4151 CARLSON CT 3755 LILY LN		-306577 -306790	ADU ADU	R
	10907186 4604185	3969 LAKEVIEW DR 6216 LADIES VALLEY RD		-304742 -306184	ADU ADU	R
	8722016 7013111	3521 COTHRIN RANCH RD 2821 SIERRA VISTA RD		-304890	ADU	R
	9111040 6914037	1565 LARELYN LN		-302490	ADU	R
	7013126	2544 WHITE OAK RD 2828 CARLSON DR		-310447 -311022	ADU ADU	R
	7629060 10214068	6220 LYNX TRL 1400 RIO TIERRA CT		-308850 -312967	ADU ADU	R
	10508087 31719028	4001 BARKING DOG RD 5502 MEESHA LN		-310451 -312186	ADU ADU	R
	9903017 7026138	4880 WOODLAND DR 3681 SOAP PLANT LN		-313524 -313082	ADU ADU	R
	5153025 6910112	3518 BIG CUT RD 2122 SLEEPY HOLLOW DR		-313675 -315548	ADU ADU ADU	R
	31920016 8912028	5860 GOLD LEAF LN 1250 RANCHO VISTA LANE		-313131 -304503	ADU ADU MH	R
	9039009 9416038	4123 SOTTILE LN 3180 RUNNING CREEK RD		-308564 -304990	MH	0
	8545008 9207049	3060 GREENBROOK DR 5085 UNION MINE RD		-308338 -305246	MH	0
	9802132 9243009	4625 NORTHBEND RD 6835 SODALITE ST		-303270 -304532	MH	0
	31924056	4862 MAGGIE CT		-303806	MH	0
	9919043 7104031	4940 LAKESIDE DRIVE 820 ORCHARD CT		-308065 -304322	MH	0
	9802126 961014	4564 CEDAR RAVINE RD 9610 BROCKLISS CANYON RD		-308441 -302203	MH MH	0
	10518016 9804021	2230 BURRMAC LN 1260 ZANDONELLA RD	-	-306772 -313667	MH MH	0
	4627017 6155046	5251 BUCKS BAR RD 2303 GEORGIA SLIDE RD		-310349 -305451	MH	0
	4182029 7804017	4925 DIGGINS TRL		-305116	MH	0
	8901067	4781 PLEASANT VALLEY GRANGE RD 5391 THOMPSON HILL RD		-307333	MH	0
	4650053 6011032	5525 MEANDER LANE 5140 MAC LEOD TRL		-304842 -304438	MH	0
	7701172 7411046	5000 CAMPINI WAY 3225 MAGIC MORGAN TRL		-306385 -308469	MH MH	0
	9243020 8844012	3450 RAMALES LN 6080 PROSPECTORS RD		-309997 -311705	MH MH	0
	4269031 9206058	2743 AMBER TRAIL 4040 MAISY LN		-311626 -312525	MH MH	0
	9039022 6150017	3512 HIGHBURY LN 2699 GEORGIA SLIDE RD		-312543 -310201	MH	0
	9209053 4816038	4983 TULLIS MINE RD 3047 BRAEBURN LN		-310993 -313135	MH	0
	12357006 12357006	9075 BRONZEWING PLACE LOT #9		-305512 -305510	SFD	0
	12357006	9069 BRONZEWING PLACE LOT #8 9061 BRONZEWING PLACE LOT #7		-305509	SFD	0
	12357006 12357006	3009 WHISTLING WAY LOT #63 9017 BRONZEWING PLACE LOT #1		-305846 -305729	SFD SFD	0
	12359005 12359005	1095 HOGARTH WAY LOT #99 1110 HOGARTH WAY LOT #20		-305921 -305920	SFD SFD	0
	12359005	1104 HOGARTH WAY LOT #19 6541 PRIMAVERA LN LOT #108		-305917 -305085	SFD SFD SFD	0
	11771022 11771021 11771016	6533 PRIMAVERA LN LOT #108 6533 PRIMAVERA LN LOT #107 6530 PRIMAVERA LN LOT #102		-305085 -305082 -305080	SFD SFD SFD	0
	11771015	6534 PRIMAVERA LN LOT #102		-305080	SFD	0

Jurisdiction	Unincorporated	
Reporting Year	2019	(Jan. 1 - Dec. 31)

	12357006 12352019	9025 BRONZEWING PLACE LOT #2	-305731 -305943	SFD SFD	0
	12347001	730 WYETH CT LOT #211 2582 ORSAY WAY LOT #69	-305924	SFD SFD SFD	0
	12352028 12351006	707 WYETH CT LOT #220 3242 FABRIANO WAY LOT #110	-305945 -305941	SFD	0
	12347016 12347012	2504 ORSAY WAY LOT #84 2524 ORSAY WAY LOT #80	-305940 -305939	SFD SFD	0
	12438003 12365022	5192 PADOVA DR LOT #94 6247 WESTERN SIERRA WAY LOT #62	-306449 -306232	SFD SFD	0
	11771012 11771023	6546 PRIMAVERA LN LOT #98 6545 PRIMAVERA LN LOT #109	-306169 -306228	SFD SFD	0
	11771014 11771013	6538 PRIMAVERA LN LOT #100 6542 PRIMAVERA LN LOT #99	-306183 -306170	SFD SFD	0
	12438022 12357006	5103 PADOVA DR LOT #113 3018 WHISTLING WAY LOT #146	-306964 -306898	SFD SFD	0
	12357006 12357006	3024 WHISTLING WAY LOT #145 3021 WHISTLING WAY LOT #65	-306896 -306889	SFD SFD	0
	11771025 11771024	6557 PRIMAVERA LN LOT #111 6549 PRIMAVERA LN LOT #110	-306785 -306783	SFD SFD	0
	11771011 11771010	6550 PRIMAVERA LN LOT #97 6554 PRIMAVERA LN LOT #96	-306781 -306778	SFD SFD	0
	12436045 11769013	1586 ELMORES WAY LOT #127 8511 AVELIN PL LOT #13	-307083 -306974	SFD SFD	0
	11769012	8515 AVELIN PL LOT #12 8519 AVELIN PL LOT #11	-306973	SFD	0
	11769010	8523 AVELIN PL LOT #10	-306971 -306953	SFD	0
	11770025	7034 PISMO DR LOT #101 7028 PISMO DR LOT #100	-306949	SFD SFD	0
	11770019	7029 PISMO DR LOT #95 7035 PISMO DR LOT #94	-306947	SFD	0
	11774607 11774606	1087 CATALINA WAY LOT #291 1081 CATALINA WAY LOT #290	-306738 -306737	SFD SFD	0
	11774605 12359005	1079 CATALINA WAY LOT #289 1101 HOGARTH WAY LOT #98	-306735 -307355	SFD SFD	0
	12359005 12359005	1109 HOGARTH WAY LOT #97 1118 HOGARTH WAY LOT #21	-307354 -307349	SFD SFD	0
	11769017 11769016	8536 AVELIN PL LOT #17 8532 AVELIN PL LOT #16	-307229 -307227	SFD SFD	0
	11769009 11769008	8527 AVELIN PL LOT #9 8531 AVELIN PL LOT #8	-307223 -307219	SFD SFD	0
	11774604 11774603	1071 CATALINA WAY LOT #288 1069 CATALINA WAY LOT #287	-307205 -307204	SFD SFD	0
	11774602 11774601	1059 CATALINA WAY LOT #286 1057 CATALINA WAY LOT #285	-307202 -307196	SFD SFD	0
	11770028 11770027	7046 PISMO DR LOT #103 7038 PISMO DR LOT #102	-307186	SFD SFD	0
	11770018	7038 PISMO DR LOT #102 7039 PISMO DR LOT #93 7047 PISMO DR LOT #92	-307183 -307179 -307170	SFD SFD SFD	0
	12357006	3030 WHISTLING WAY LOT #144 3033 WHISTLING WAY LOT #67	-307170 -307335 -307334	SFD SFD	0
	12357008	3027 WHISTLING WAY LOT #66	-307334 -307324 -307718	SFD SFD SFD	0
	11771026	6569 PRIMAVERA LN LOT #113 6561 PRIMAVERA LN LOT #112	-307717	SFD	0
	11771009 11771008	6558 PRIMAVERA LN LOT #95 6562 PRIMAVERA LN LOT #94	-307716 -307710	SFD SFD	0
	11769021 11769020	8552 AVELIN PL LOT #21 8548 AVELIN PL LOT #20	-307544 -307537	SFD SFD	0
	11769019 11770030	8544 AVELIN PL LOT #19 7058 PISMO DR LOT #105	-307531 -307524	SFD SFD	0
	11769018 11770029	8540 AVELIN PL LOT #18 7050 PISMO DR LOT #104	-307523 -307522	SFD SFD	0
	11770016 11770015	7051 PISMO DR LOT #91 7059 PISMO DR LOT #90	-307521 -307519	SFD SFD	0
	12357006 12357006	3036 WHISTLING WAY LOT #143 3042 WHISTLING WAY LOT #142	-307446 -307445	SFD SFD	0
	12357006	3048 WHISTLING WAY LOT #141	-307444	SFD	0
	12436003 11769007	3045 WHISTLING WAY LOT #68 8125 TREVI WAY LOT #12	-307259	SFD SFD	0
	11769006	606 EVANS CT LOT #7 610 EVANS CT LOT #6	-307856	SFD	0
	11769005 11769001	8557 AVELIN PL LOT #5 601 EVANS CT LOT #1	-307855 -307845	SFD SFD	0
	11771028 11771007	6573 PRIMAVERA LN LOT #114 6566 PRIMAVERA LN LOT #93	-307981 -307977	SFD SFD	0
	11771006 11771005	6570 PRIMAVERA LN LOT #92 6574 PRIMAVERA LN LOT #91	-307976 -307947	SFD SFD	0
	11770013 11770032	7071 PISMO DR LOT #88 7070 PISMO DR LOT #107	-307944 -307943	SFD SFD	0
	11770031 11770014	7062 PISMO DR LOT #106 7063 PISMO DR LOT #89	-307941 -307927	SFD SFD	0
	12357006	551 LACENECK COURT LOT #58 545 LACENECK COURT LOT #57	-308117 -308114	SFD	0
	12359005	1115 HOGARTH WAY LOT #96	-308061 -308059	SFD SFD	0
	12359005	1132 HOGARTH WAY LOT #23 1124 HOGARTH WAY LOT #22	-308053	SFD	0
	11771004 11771003	6578 PRIMAVERA LN LOT #90 6586 PRIMAVERA LN LOT #89	-308020 -308018	SFD SFD	0
	11771002 11771001	6590 PRIMAVERA LN LOT #88 6589 PRIMAVERA LN LOT #87	-308015 -308011	SFD SFD	0
	11770050 11770049	9048 CERRO VISTA DR LOT #125 9046 CERRO VISTA DR LOT #124	-308941 -308938	SFD SFD	0
-	11770034 11770033	9043 CERRO VISTA DR LOT #109 9047 CERRO VISTA DR LOT #108	-308935 -308928	SFD	0
	11771039 11771038	9115 MARISOL LN LOT #125 9111 MARISOL LN LOT #124	-308684 -308683	SFD SFD	0
	11771037	9110 MARISOL LN LOT #123 9114 MARISOL LN LOT #122	-308665	SFD	0
	11767032	9114 MARISOL EN LOT #122 9106 MARISOL LN LOT #32 8564 AVELIN PL LOT #24	-308653 -308634 -308946	SFD SFD SFD	0
	11769023	8560 AVELIN PL LOT #23	-308945	SFD	0
	11769022 12357006	8556 AVELIN PL LOT #22 575 LACENECK COURT LOT #62	-308944 -308161	SFD SFD	0
	12357006 12357007	565 LACENECK COURT LOT #61 3077 WHISTLING WAY LOT #72	-308160 -307989	SFD SFD	0
	12357007 12357007	3071 WHISTLING WAY LOT #71 3065 WHISTLING WAY LOT #70	-307988 -307986	SFD SFD	0
	11770035 12357007	9039 CERRO VISTA DR LOT #110 1128 SENEGAL WAY LOT #110	-309130 -310078	SFD SFD	0
	12357007 12357007	1125 SENEGAL WAY LOT #105 1143 SENEGAL WAY LOT #108	-310061 -310055	SFD	0
	12357007 12334008	1137 SENEGAL WAY LOT #107 7535 SANGIOVESE DR	-310053	SFD SFD	0
	12438026 11879007	1004 BELFIORE CT LOT #117 6016 LOUIS WAY LOT #7	-307034 -307290	SFD SFD	0
	12436035	4040 TEVERE PL LOT #74	-307283	SFD	0
	12438045 11504016	1001 BELFIORI COURT LOT #115 4720 HOLLIDAY LANE LOT #110	-308542 -306307	SFD SFD	0
	11504016 11504016	4714 HOLLIDAY LN LOT #109 4710 HOLLIDAY LN LOT #108	-309605 -309604	SFD SFD	0
	11504016 11504016	933 MERRIL COURT LOT #19 941 MERRIL COURT LOT #18	-309603 -309573	SFD SFD	0
	11771041 11770054	9127 MARISOL LN LOT #127 7086 PISMO DR LOT #129	-309834 -309779	SFD	0
	11770053 12357006	7088 PISMO DR LOT #129 7082 PISMO DR LOT #128 759 MINDORO COURT LOT #45	-309776	SFD SFD SFD	0
	12357006	755 MINDORO COURT LOT #44	-309438	SFD	0
	11770041	9009 CERRO VISTA DR LOT #116	-310154	SFD	0

Jurisdiction	Unincorporated	
Reporting Year	2019	(Jan. 1 - Dec. 31)

	11770039 11770058	9019 CERRO VISTA DR LOT #114 7106 PISMO DR LOT #133	-310150 -310148	SFD SFD	0
	11770058 11770057 11770056	7100 PISMO DR LOT #133 7102 PISMO DR LOT #132 7094 PISMO DR LOT #131	-310146 -310145 -310143	SFD SFD SFD	000
	11770055	7090 PISMO DR LOT #131 7090 PISMO DR LOT #130 947 MERRILL COURT LOT #17	-310143 -310140 -310763	SFD SFD SFD	0
	11504016	951 MERRILL COURT LOT #16	-310756	SFD	0
	11504016 11504016	938 MERRILL COURT LOT #7 934 MERRILL COURT LOT #6	-310746 -310741	SFD SFD	0
	11771054 11771053	8939 EL CIELO LN LOT #140 8935 EL CIELO LN LOT #139	-311193 -311191	SFD SFD	0
	11771052 11771051	8931 EL CIELO LN LOT #138 8927 EL CIELO LN LOT #137	-311189 -311185	SFD SFD	0 0
	11771029 12359005	9142 MARISOL LN LOT #115 1150 HOGARTH WAY LOT #26	-311135 -310350	SFD SFD	0
	12359005 12359005	1144 HOGARTH WAY LOT #25 1141 HOGARTH WAY LOT #92	-310340 -311611	SFD SFD	0
	12359005 12359005	910 HOGARTH COURT LOT #28 902 HOGARTH COURT LOT #27	-311610 -311608	SFD SFD	00
	11771050 11771049	8923 EL CIELO LN LOT #136 8919 EL CIELO LN LOT #135	-311211 -311210	SFD SFD	0
	11771044 11771043	8916 EL CIELO LN LOT #130 8920 EL CIELO LN LOT #129	-311208 -311202	SFD	0
	11771043 11771042 11770044	8924 EL CIELO LN LOT #128 9018 CERRO VISTA DR LOT #119	-311202 -311199 -311298	SFD SFD	000
	11770043	9014 CERRO VISTA DR LOT #118	-311296	SFD	0
	11770042 12357006	9010 CERRO VISTA DR LOT #117 774 MINDORO CT LOT #53	-311290 -311861	SFD SFD	0
	12357006 12357006	780 MINDORO CT LOT #52 777 MINDORO CT LOT #48	-311859 -311855	SFD SFD	0
	12357006 12357006	768 MINDORO CT LOT #54 771 MINDORO CT LOT #47	-311108 -311107	SFD SFD	0
	12357006 11504016	765 MINDORO CT LOT #46 957 MERRILL COURT LOT #15	-311104 -311843	SFD SFD	0
	11504016 11504016	965 MERRILL COURT LOT #14 971 MERRILL COURT LOT #13	-311840 -311836	SFD	0
	11504016 12357007	976 MERRILL COURT LOT #8 1113 SENEGAL WAY LOT #103	-311810 -312210	SFD SFD	0
	12357007 12357007	1109 SENEGAL WAY LOT #102 1101 SENEGAL WAY LOT #101	-312209 -312207	SFD	00
	8363014 8363013	617 JARDIN CT LOT #107 623 JARDIN CT LOT #106	-313012 -313011	SFD SFD	000
	8363013 8363004 8363003	626 JARDIN CT LOT #97 620 JARDIN CT LOT #96	-313011 -313004 -312989	SFD SFD SFD	000
	11774118	6981 PISMO DR LOT #205	-312558	SFD	0
	11774117 11774116	6973 PISMO DR LOT #204 6971 PISMO DR LOT #203	-312557 -312552	SFD SFD	0
	11774115 11774122	6965 PISMO DR LOT #202 6995 PISMO DR LOT #209	-312549 -312539	SFD SFD	0
	11774121 11774120	6993 PISMO DR LOT #208 6987 PISMO DR LOT #207	-312537 -312533	SFD SFD	0
	11774119 12357007	6983 PISMO DR LOT #206 4078 ZENAIDA WAY LOT #121	-312530 -313490	SFD SFD	0
	12357007 12357007	1097 SENEGAL WAY LOT #100 1091 SENEGAL WAY LOT #99	-313486 -313480	SFD SFD	0 0
	11774309 11774308	3042 MADRID DR LOT #239 3044 MADRID DR LOT #238	-313548 -313547	SFD SFD	0
	11774214 11774213	3045 MADRID DR LOT #223 3043 MADRID DR LOT #222	-313546 -313544	SFD	0
	11774311 11774310	3036 MADRID DR LOT #241 3038 MADRID DR LOT #240	-313417	SFD SFD	0
	11774212	3039 MADRID DR LOT #221	-313406	SFD	0
	11774211 12359005	3035 MADRID DR LOT #220 917 HOGARTH COURT LOT #31	-313402 -312749	SFD SFD	0
	12359005 12359005	926 HOGARTH COURT LOT #30 916 HOGARTH COURT LOT #29	-312733 -312722	SFD SFD	0
	12357007 12357007	4084 ZENAIDA WAY LOT #120 4090 ZENAIDA WAY LOT #119	-313523 -313522	SFD SFD	0
	12357007 12357007	4091 ZENAIDA WAY LOT #113 1085 SENEGAL WAY LOT #98	-313521 -313518	SFD SFD	0
	12357007 12357007	1079 SENEGAL WAY LOT #97 1075 SENEGAL WAY LOT #96	-313514 -313499	SFD SFD	0 0
	12359005 12359005	1228 VAN GOGH DRIVE LOT #34 1222 VAN GOGH DRIVE LOT #33	-313754 -313749	SFD SFD	00
	12359005 11774515	911 HOGARTH WAY LOT #32 1110 CATALINA WAY LOT #279	-313745 -313669	SFD	0
	11774514 11774513	2913 CALYPSO CIR LOT #278 2907 CALYPSO CIR LOT #277	-313668 -313665	SFD	0
	11774512 11774305	2905 CALYPSO CIR LOT #276 3056 MADRID DR LOT #235	-313659 -313735	SFD SFD	0
	11774304	3058 MADRID DR LOT #234	-313733	SFD	0
	11774218 11774217	3059 MADRID DR LOT #227 3057 MADRID DR LOT #226	-313730 -313726	SFD SFD	0
	11774307 11774306	3050 MADRID DR LOT #237 3052 MADRID DR LOT #236	-313713 -313712	SFD SFD	0
	11774216 11774215	3051 MADRID DR LOT #225 3049 MADRID DR LOT #224	-313711 -313709	SFD SFD	0 0
F	11774114 11774113	6963 PISMO DR LOT #201 6955 PISMO DR LOT #200	-313344 -313342	SFD SFD	0 0
	11774112 11504016	6953 PISMO DR LOT #199 977 MERRILL COURT LOT #12	-313327 -313367	SFD SFD	0
	11504016 11504016	981 MERRILL COURT LOT #11 985 MERRILL COURT LOT #10	-313366 -313364	SFD	0
	11504016 12357006	980 MERRILL COURT LOT #9 784 MINDORO COURT LOT #51	-313353 -312023	SFD SFD	0
	12357006 12357006	790 MINDORO COURT LOT #50 781 MINDORO COURT LOT #50 781 MINDORO COURT LOT #49	-312023 -312019 -312008	SFD SFD SFD	000
	11877002	346 EAGLE CREEK COURT LOT #7	-314490	SFD SFD SFD	0
	12007002	8912 EL CIELO LN LOT #131 1329 SENECA CIRCLE LOT #55	-314067 -314450	SFD	0
	12007002 12007002	1335 SENECA CIRCLE LOT #54 1341 SENECA CIRCLE LOT #53	-314449 -314448	SFD SFD	0
	12007002 12357007	1347 SENECA CIRCLE LOT #52 4094 ZENAIDA WAY LOT #118	-314444 -314621	SFD SFD	0
	12357007 12357007	4101 ZENAIDA WAY LOT #115 4095 ZENAIDA WAY LOT #114	-314620 -314592	SFD SFD	0
	11774511 11774510	3023 MADRID DR LOT #275 3019 MADRID DR LOT #274	-314783 -314782	SFD SFD	0 0
	11774502 11774501	3022 MADRID DR LOT #266 3024 MADRID DR LOT #265	-314781 -314774	SFD SFD	0
	11774303	3064 MADRID DR LOT #233 3066 MADRID DR LOT #232	-314756	SFD SFD	0
	11774301	3069 MADRID DR LOT #232 3070 MADRID DR LOT #231 3069 MADRID DR LOT #230	-314733 -314754 -314753	SFD SFD SFD	000
	11774220	3065 MADRID DR LOT #229	-314752	SFD	0
	11774219 12359005	3063 MADRID DR LOT #228 1248 VAN GOGH DRIVE LOT #37	-314751 -314355	SFD SFD	0
	12359005 12359005	1242 VAN GOGH DRIVE LOT #36 1236 VAN GOGH DRIVE LOT #35	-314354 -314353	SFD SFD	0
	3642115 12633002	2823 SANTA CLAUS DR 1171 LOMOND DR LOT #2	-303780 -300068	SFD SFD	0
	12042227 8533202	3648 ROBLE CT 6299 LOG CABIN LN	-305162 -304564	SFD SFD	0 0
	12366020 6250029	5218 DA VINCI DR 1700 BEARFOOT RD	-304599 -303436	SFD SFD	0
	32358015 3324405	430 FORNI RD 1045 VIEW CIR	-302742	SFD SFD	0

Jurisdiction	Unincorporated	
Reporting Year	2019	(Jan. 1 - Dec. 31)
	11910010	4341 SILVER DOVE WAY
	1000000	

	11910010	4341 SILVER DOVE WAY	-307242	SFD	0
	12366006 927051	5187 DA VINCI DR 7126 STACY LN	-305368 -307399	SFD SFD	0
	7006363 12060016	2190 CERCIS CT 2768 VIA FIORI	-305845 -301636	SFD SFD	0
	3524610 3342313	2429 BLITZEN RD 1726 DELAWARE ST	-306275 -305477	SFD SFD	0
	32542024	3386 MOREL WAY	-303889	SFD	0
	9333007 8310121	7020 NUTMEG LN 3434 MAJAR CT	-306677 -307151	SFD SFD	0
	12366019 3429415	5200 DA VINCI DR 1218 APACHE AVE	-306730 -300755	SFD	0
	9525005	4303 OMO RANCH RD	-307067	SFD	0
	7041032 8703080	3191 CHASEN DR 8126 SOUTH SHINGLE RD	-306736 -306819	SFD SFD	0
	12613044 12412053	2060 SPYGLASS DR 3215 BORDEAUX DR	-307631 -307351	SFD	0
	10947016 12516133	7099 STEEPLE CHASE DR	-305989	SFD	0
	3521309	1036 ELMWOOD CT 2185 MINAL ST	-304436 -303677	SFD SFD	0
	9038020 12366022	4456 GALAXY CT 5242 DA VINCI DR	-308298 -308021	SFD	0
	3384124 4808034	548 KORU ST	-308622	SFD	0
	4812168	4401 HIDDEN CANYON 3209 NEWTOWN RD	-307851 -306260	SFD SFD	0
	8006101 3524608	1861 MINNICONJOU DR 2419 BLITZEN RD	-305436 -308675	SFD	0
	633201	400 COLOMA HEIGHTS RD	-309435	SFD	0
	8014706 12366002	1275 PROSPECTOR TRL 5235 DA VINCI DR	-305597 -308741	SFD SFD	0
	9111005 3475407	1520 LARELYN LN 1827 CRYSTAL AIR DR	-308883 -309890	SFD	0
	12413019	245 PLIO CT	-307640	SFD	0
	3330407 1510206	1396 PEBBLE BEACH DR 7118 EIGHTH AVE	-309656 -311120	SFD SFD	0
	4175102 3465406	5194 PINE RIDGE CT 1838 OSAGE CIR	-308954 -308733	SFD	0
	8217401	3669 CAMBRIDGE RD	-309097	SFD	0
	8807047 1515210	6760 OLYMPUS DR 7149 NINTH AVE	-307501 -309456	SFD SFD	0
— — —	12627114 3363116	4204 KILT CIR 1651 HEKPA DR	-307955 -308576	SFD SFD	0
	3384115	504 KORU ST	-309511	SFD	0
	3234206 8328245	211 GLENMORE WAY 3421 SANTOS CT	-308528 -310246	SFD SFD	0
	8106212 8410011	1464 CRYSTAL AIR DR 7285 MOSQUITO RD	-308568 -309662	SFD SFD	0
	11046089 8219309	162 GUADALUPE DR	-309584	SFD	0
	3524108	2867 GLADSTONE LN 2404 WASABE DR	-309206 -312213	SFD SFD	0
	10522051 8820003	EAST EL LARGO DR 5590 GARDEN VALLEY RD	-309819 -312313	SFD	0
	3425104	1179 TOMAHAWK LN	-308615	SFD	0
	8317203 3471226	3161 BONANZA DR 1748 SAPONI ST	-308910 -311204	SFD SFD	0
	10434015 2573407	4200 SOARING HAWK LN 2387 SIERRA HOUSE TRAIL	-308971 -303174	SFD	0
	11911017	4271 MARBLE RIDGE RD	-309356	SFD	0
	4189111 3411104	7318 SOUTH VIEW DR 1857 HAIDAS CIR	-309781 -310788	SFD SFD	0
	10906017 10932046	4432 BENTON WAY 4984 BARNETT RANCH RD	-307265 -311671	SFD	0
	31905030 3381305	5350 GRASSY RUN RD 1278 BOREN WAY	-313144 -311558	SFD SFD	0
	3417205	1593 IROQUOIS CIR	-310219	SFD	0
	8008120 12329008	1897 SUSQUEHANA DR 3924 GREENVIEW DR	-311981 -310450	SFD	0
	1537022 2574315	7153 STATE HWY 89 1955 HIGH MEADOW TRL	-311800 -312120	SFD SFD	0
	12366012	5121 DA VINCI DR	-310121	SFD	0
	8547018 4172107	2980 HASSLER RD 5263 GOLDEN ASPEN DR	-313756 -313797	SFD	0
	12353005 8515103	226 ROSCOMMON CT 2971 SWANSBORO RD	-309460 -309968	SFD SFD	0
	8225103	2901 COUNTRY CLUB DR	-311845	SFD	0
	10230001 7013122	3500 FOUR SPRINGS RD 4130 CARLSON CT	-310900 -312487	SFD	0
	7233108 12041104	2019 BOGUS POINT CT 3304 BEATTY DR	-311492 -304362	SFD SFD	0
	11002036	1783 LAKEHILLS DR	-311561	SFD	0
	8554042 4671005	3750 NORTH CANYON RD 3102 SQUIRREL HOLLOW	-310149 -304818	SFD	0
	8571502 7211312	2950 LAWYER DR 1730 DEADWOOD CT	-314005 -312384	SFD	0
	7017257	3519 ROSEBUD	-312374	SFD	0
	33162018 10451031	7076 Shinn Ranch Road 110 OPUS ONE CT	-312355 -310615	SFD	0
	3234305 10523039	2366 HIGHLANDS DR 1325 LOWER LAKE CT	-305697 -310054	SFD SFD	0
	12424015	601 THALASSA CT	-311450	SFD	0
	8527405 4681012	3192 BUCKEYE CT 3137 BIG OAK CT	-312662 -311043	SFD SFD	0
	3337125 8317308	543 COCHISE CIR 3217 BOEING RD	-305474 -313157	SFD	0
	7041015	3216 CHASEN DR	-311368	SFD	0
	9015103 9015104	4293 LORRAIN ST 4285 LORRAIN STREET	-313415 -313420	SFD SFD	0
	12330023 12329002	5005 DA VINCI DR 3840 GREENVIEW DR	-306299 -313279	SFD SFD	0
	7820071	4050 BLACKHAWK LN	-311127	SFD	0
	10205007 6140107	1111 OLD NEUMANN RD 5611 HOLLOW LN	-313462 -309651	SFD SFD	0
	4272012 9602098	4647 JENKINSON CIR 3121 TEXAS HILL RD	-310796 -311554	SFD SFD	0
	12060011	2791 VIA FIORI	-306376	SFD	0
	12424009 1610131	2841 CAPETANIOS DR 8581 ALICE LN	-311573 268497	SFD SFD	0
	3419213 6246010	2120 LOST LN 3495 MOSSWOOD RD	267494 255080	SFD SFD	0
	8911084	2736 HAY RANCH RD	-304858	SFD	0
	11059051 10516077	1065 LA SIERRA DR 4527 WHISTLING WIND WY	-302401 -304109	SFD SFD	0
	11055209 8310115	1621 ENCINA CT 3429 MAJAR CT	-306286 -304582	SFD	0
	9255031	1970 Goldorado Trl	-304573	SFD	0
	4179305 4177402	5251 MILLWOOD DR 5435 BLUE MOUNTAIN DR	-306008 -306006	SFD SFD	0
	8231113 8428006	3709 SHERIDAN RD 3234 WASATCH RD	-304551 -303841	SFD SFD	0
	11505107	2201 DEER VALLEY RD	-305414	SFD	0
	8234304 7316109	3620 CHELSEA RD 1943 BLUE BELL CT	-304559 -307652	SFD SFD	0
	12015002 12406306	3630 PARK DR 401 CONSTANTINE CT	-306897 -305466	SFD SFD	0
	4639028	6271 TWILANE RD	-308030	SFD	0
	8824216	5910 GARDEN PARK DR	-307503	SFD	0
	3466508	2028 HIDATSA CIR	-308532	SFD	0

Jurisdiction	Unincorporated	
Reporting Year	2019	(Jan. 1 - Dec. 31)

7819046	4480 BONITA VISTA DR	-306287	SFD	0
12354017	7 3426 GREENVIEW DR	-307013	SFD	0
12354016	3434 GREENVIEW DR	-307012	SFD	0
12354015		-307011	SFD	0
7341105	1960 LAKE CITY CT	-302422	SFD	0
8720021		-306704	SFD	0
8228209	3453 KIMBERLY RD	-307893	SFD	0
3468229	1545 OGLALA CT	-309420	SFD	0
903011	1001 ELK RANCH RD	-313024	SFD	0
10932014	4 5520 STAMPEDE LN	-314521	SFD	0
4151104	7174 CAPPS CROSSING RD	-307658	SFD	0
1614307		-307903	SFD	0
32307008		-310382	SFD	0
31913006		-303295	SFD	0
1605110		-309413	SFD	0
1610114	8579 MEEKS BAY AVE	-310735	SFD	0
1610183		-309843	SFD	0
1829204		-313108	SFD	0
1432408		-313204	SFD	0
1615139		-313087	SFD	0
7901069		-315576	SFD	0
1819121		-316110	SFD	0
9311054		-316579	SFD	0
7743111		-316754	SFD	0
9903017		-312747	ADU	R
10121030	0 6125 PONY EXPRESS TRL	-306254	SFD	0
6928019	4081 THUNDERBIRD LN	-306316	SFD	0
10518016	3 2230 BURRMAC LN	-306771	SFD	0
31919036	5 4200 IRISH PORT LN	-307322	SFD	0
7806014	4336 ALAMEDA RD	-307672	SFD	0
8802115	5970 GARDEN VALLEY RD	-307608	SFD	0
633201	400 COLOMA HEIGHTS RD	-307967	SFD	0
10508087	7 4001 BARKING DOG RD	-308947	SFD	0
10009011	1 1881 HENRY PL	-308999	SFD	0
31921047	7 3161 SHINGLE SPRINGS DR	-308712	SFD	0
1530430	7307 SEVENTH AVE	-309122	SFD	0
9027024	5978 WILDCREST RD	-309707	SFD	0
4627017	5251 BUCKS BAR RD	-310348	SFD	0
9817042	4821 VICTORY MINE RD	-309243	SFD	0
10204012	2 1351 KANAKA VALLEY RD	-311094	SFD	0
9416038	3180 RUNNING CREEK RD	-311241	SFD	0
4322601	3998 HARRIS RD	-310232	SFD	0
7627001	5509 PONY EXPRESS TRL	-312791	SFD	0
2120116	261 FALLEN LEAF RD A	-313356	SFD	0
9804021	1260 ZANDONELLA RD	-313666	SFD	0
8706033	8600 LOST HORIZON RD	-315907	SFD	0

El Dorado County Unincorporated (Jan. 1 - Dec. 31) 2019

ANNUAL ELEMENT PROGRESS REPORT Housing Element Implementation (CCR Title 25 §6202)

		g Activity Rep		Table A2 New Construc	ction, Entitled,	Permits and (Completed Unit	s					
	Project Identifier Affordability by Household Incomes - Completed Entitlement												
	1 4 5												
										6			
Current APN	Street Address	Very Low- Income Deed Restricted	Very Low- Income Non Deed Restricted	Low- Income Deed Restricted	Low- Income Non Deed Restricted	Moderate- Income Deed Restricted	Moderate- Income Non Deed Restricted	Above Moderate- Income	Entitlement Date Approved	# of Units issued Entitlements			
art Data Entry Below 329112013	East Road	0	0	1	0	15	44	476	2/15/2019	530			
11617108 43240039	2845 Hotchkiss Ct 2801 Westview Drive			1		1			12/31/2019 12/31/2019 12/31/2019				
329402010 331522005	3260 Grace Drive 515 CAPPELLA DRIVE					1			12/31/2019 12/31/2019 12/31/2019	-			
41381010 51502001	5032 Mount Pleasant Drive 1496 Sean Drive					1			12/31/2019 12/31/2019 12/31/2019	-			
329162059 79121022	4331 BLANCHARD RD 4360 Fairglade Rd					1			12/31/2019 12/31/2019 12/31/2019	-			
94020014 43224017	6500 Perry Creek Road 2901 Elmer St.					1			12/31/2019 12/31/2019 12/31/2019	-			
73313026	3085 Talking Mountain Trl 4243 Toyan Drive					1			12/31/2019 12/31/2019 12/31/2019	-			
62390035 61061017	3158 Brauer Road 4231 Wild Lilac Lane					1			12/31/2019 12/31/2019 12/31/2019				
101252059 8816006	3001 Polaris Ct 7055 UNION FLAT LN					1	1		12/31/2019 2/11/2019 2/11/2019	-			
31704003 5130040	1332 GOLD STRIKE DR 3421 TOWHEE LN						1		2/11/2019 2/22/2019 4/19/2019				
31723047 6922025	2022 CABIAO RD 2680 NORTH SHINGLE RD						1		4/19/2019 4/25/2019 6/13/2019				
12431115 31725036	660 HILLVIEW CT 2519 MORTARA CIR						1		9/13/2019 9/13/2019 10/28/2019				
8550007	3418 RIO VISTA WAY						1		11/25/2019	-			
32503012 8219204	6973 SUNRISE LN 3119 ROYAL DR						1		1/22/2019 1/22/2019	1			
11053128 9030011	734 CRESTA CT 4609 HILLWOOD DR						1		3/11/2019 3/14/2019	-			
10230013 7020008 10932034	2449 SANFORD DR 3303 PONDEROSA RD 2515 BARNETT RANCH CT						1		3/15/2019 5/15/2019 5/31/2019				
4812168 9502104	3211 NEWTOWN RD 3141 OMO RANCH RD						1		6/12/2019 6/17/2019				
9502104 10011011 9913038	1359 CABLE RD						1		6/28/2019 8/8/2019				
9020052	4054 GRINDSTONE WAY 4864 CRESCENT HILL LN						1		8/20/2019	1			
8227102 32707037	3164 OAKWOOD RD 4047 SAYOMA LN						1		10/2/2019 10/16/2019	1			
9115017 10508048	1654 PAMPAS LN 1081 EL CAMPO RD						1		10/17/2019 12/18/2019	1			
10919125 7104031	5076 HIGHCREST DR 826 ORCHARD CT						1		2/25/2019 3/18/2019				
7021043 7026107	4151 CARLSON CT 3755 LILY LN						1		3/28/2019 5/29/2019	-			
10907186 4604185	3969 LAKEVIEW DR 6216 LADIES VALLEY RD						1		3/22/2019 3/27/2019				
8722016 7013111	3521 COTHRIN RANCH RD						1		5/29/2019 7/17/2019	-			
9111040	2821 SIERRA VISTA RD 1565 LARELYN LN						1		5/20/2019				
6914037 7013126 7629060	2544 WHITE OAK RD 2828 CARLSON DR						1		10/2/2019 10/4/2019 10/4/2019	1			
10214068	6220 LYNX TRL 1400 RIO TIERRA CT						1		10/15/2019	1			
10508087 31719028	4001 BARKING DOG RD 5502 MEESHA LN						1		10/15/2019 10/25/2019	1			
9903017 7026138	4880 WOODLAND DR 3681 SOAP PLANT LN						1		11/15/2019 12/6/2019				
5153025 6910112	3518 BIG CUT RD 2122 SLEEPY HOLLOW DR						1		12/16/2019 12/20/2019				
31920016 8912028	5860 GOLD LEAF LN 1250 RANCHO VISTA LANE						1		12/27/2019 1/23/2019				
9039009 9416038	4123 SOTTILE LN 3180 RUNNING CREEK RD							1					
8545008 9207049	3060 GREENBROOK DR 5085 UNION MINE RD							1	11/13/2019				
9802132 9243009	4625 NORTHBEND RD 6835 SODALITE ST							1	2/6/2019				
31924056	4862 MAGGIE CT							1	4/23/2019	1			
9919043 7104031	4940 LAKESIDE DRIVE 820 ORCHARD CT							1	3/18/2019				
9802126 961014	4564 CEDAR RAVINE RD 9610 BROCKLISS CANYON RD							1	7/31/2019				
10518016 9804021	2230 BURRMAC LN 1260 ZANDONELLA RD							1	12/5/2019	1			
4627017 6155046	5251 BUCKS BAR RD 2303 GEORGIA SLIDE RD							1					
4182029 7804017	4925 DIGGINS TRL 4781 PLEASANT VALLEY GRANGE RD							1	1/25/2019				
8901067 4650053	5391 THOMPSON HILL RD							1	2/27/2019	-			
6011032 7701172	5525 MEANDER LANE 5140 MAC LEOD TRL 5000 CAMPINI WAY							1		-			
7411046	3225 MAGIC MORGAN TRL							1	8/8/2019	-			
9243020 8844012	3450 RAMALES LN 6080 PROSPECTORS RD							1	10/18/2019				
4269031 9206058	2743 AMBER TRAIL 4040 MAISY LN							1	10/29/2019				
9039022 6150017	3512 HIGHBURY LN 2699 GEORGIA SLIDE RD							1	11/12/2019				
9209053 4816038	4983 TULLIS MINE RD 3047 BRAEBURN LN							1	12/10/2019				
12357006 12357006	9075 BRONZEWING PLACE LOT #9 9069 BRONZEWING PLACE LOT #8							1	1/14/2019 1/14/2019				
12357006	9061 BRONZEWING PLACE LOT #7							1	1/14/2019				
12357006 12357006	3009 WHISTLING WAY LOT #63 9017 BRONZEWING PLACE LOT #1							1					
12359005 12359005	1095 HOGARTH WAY LOT #99 1110 HOGARTH WAY LOT #20							1	1/23/2019	1			
12359005 11771022	1104 HOGARTH WAY LOT #19 6541 PRIMAVERA LN LOT #108							1	1/23/2019 1/24/2019				
11771021 11771016	6533 PRIMAVERA LN LOT #107 6530 PRIMAVERA LN LOT #102							1		1			
11771015 12357006	6534 PRIMAVERA LN LOT #101 3012 WHISTLING WAY LOT #147							1	1/24/2019				
12357006	3015 WHISTLING WAY LOT #64							1	1/29/2019	1			

20-0314 A 57 of 85

Unincorporated	
2019	(Jan. 1 - Dec. 31)
	Unincorporated

		(CCR Title 25	§6202)	-					
12357006 12352019	9025 BRONZEWING PLACE LOT #2 730 WYETH CT LOT #211							1	1/29/2019 1/30/2019	1
12347001	2582 ORSAY WAY LOT #69 707 WYETH CT LOT #220							1	1/30/2019	1
12352028 12351006	3242 FABRIANO WAY LOT #110							1	1/31/2019 1/31/2019	1
12347016 12347012	2504 ORSAY WAY LOT #84 2524 ORSAY WAY LOT #80							1	1/31/2019 1/31/2019	1
12438003 12365022	5192 PADOVA DR LOT #94 6247 WESTERN SIERRA WAY LOT #62							1	2/11/2019 2/11/2019	1
11771012 11771023	6546 PRIMAVERA LN LOT #98							1	2/11/2019 2/14/2019	1
11771014	6545 PRIMAVERA LN LOT #109 6538 PRIMAVERA LN LOT #100							1	2/14/2019	1
11771013 12438022	6542 PRIMAVERA LN LOT #99 5103 PADOVA DR LOT #113							1	2/14/2019 2/22/2019	1
12357006 12357006	3018 WHISTLING WAY LOT #146							1	2/27/2019 2/27/2019	1
12357006	3024 WHISTLING WAY LOT #145 3021 WHISTLING WAY LOT #65							1	2/27/2019	1
11771025 11771024	6557 PRIMAVERA LN LOT #111 6549 PRIMAVERA LN LOT #110							1	3/1/2019 3/1/2019	1
11771011 11771010	6550 PRIMAVERA LN LOT #97 6554 PRIMAVERA LN LOT #96							1	3/1/2019 3/1/2019	1
12436045 11769013	1586 ELMORES WAY LOT #127 8511 AVELIN PL LOT #13							1	3/5/2019 3/6/2019	1
11769012	8515 AVELIN PL LOT #12							1	3/6/2019	1
11769011 11769010	8519 AVELIN PL LOT #11 8523 AVELIN PL LOT #10							1	3/6/2019 3/6/2019	1
11770026 11770025	7034 PISMO DR LOT #101 7028 PISMO DR LOT #100							1	3/6/2019 3/6/2019	1
11770020 11770019	7029 PISMO DR LOT #95 7035 PISMO DR LOT #94							1	3/6/2019 3/6/2019	1
11774607 11774606	1087 CATALINA WAY LOT #291 1081 CATALINA WAY LOT #290							1	3/6/2019 3/6/2019	1
11774605	1079 CATALINA WAY LOT #289							1	3/6/2019	1
12359005 12359005	1101 HOGARTH WAY LOT #98 1109 HOGARTH WAY LOT #97							1	3/12/2019 3/12/2019	1
12359005 11769017	1118 HOGARTH WAY LOT #21 8536 AVELIN PL LOT #17							1	3/12/2019 3/13/2019	1
11769016 11769009	8532 AVELIN PL LOT #16 8527 AVELIN PL LOT #9							1	3/13/2019 3/13/2019	1
11769008 11774604	8531 AVELIN PL LOT #8							1	3/13/2019 3/13/2019	1
11774603	1071 CATALINA WAY LOT #288 1069 CATALINA WAY LOT #287							1	3/13/2019	1
11774602 11774601	1059 CATALINA WAY LOT #286 1057 CATALINA WAY LOT #285							1	3/13/2019 3/13/2019	1
11770028 11770027	7046 PISMO DR LOT #103 7038 PISMO DR LOT #102							1	3/13/2019 3/13/2019	1
11770018 11770017	7039 PISMO DR LOT #93 7047 PISMO DR LOT #92							1	3/13/2019 3/13/2019	1
12357006	3030 WHISTLING WAY LOT #144							1	3/19/2019	1
12357006 12357006	3033 WHISTLING WAY LOT #67 3027 WHISTLING WAY LOT #66							1	3/19/2019 3/19/2019	1
11771027 11771026	6569 PRIMAVERA LN LOT #113 6561 PRIMAVERA LN LOT #112							1	4/8/2019 4/8/2019	1
11771009 11771008	6558 PRIMAVERA LN LOT #95 6562 PRIMAVERA LN LOT #94							1	4/8/2019 4/8/2019	1
11769021 11769020	8552 AVELIN PL LOT #21 8548 AVELIN PL LOT #20							1	4/8/2019 4/8/2019	1
11769019	8544 AVELIN PL LOT #19							1	4/8/2019	1
11770030 11769018	7058 PISMO DR LOT #105 8540 AVELIN PL LOT #18							1	4/8/2019 4/8/2019	1
11770029 11770016	7050 PISMO DR LOT #104 7051 PISMO DR LOT #91							1	4/8/2019 4/8/2019	1
11770015 12357006	7059 PISMO DR LOT #90 3036 WHISTLING WAY LOT #143							1	4/8/2019 4/8/2019	1
12357006 12357006	3042 WHISTLING WAY LOT #142							1	4/8/2019 4/8/2019	1
12357006	3048 WHISTLING WAY LOT #141 3045 WHISTLING WAY LOT #68							1	4/8/2019	1
12436003 11769007	8125 TREVI WAY LOT #12 606 EVANS CT LOT #7							1	4/10/2019 4/25/2019	1
11769006 11769005	610 EVANS CT LOT #6 8557 AVELIN PL LOT #5							1	4/25/2019 4/25/2019	1
11769001 11771028	601 EVANS CT LOT #1 6573 PRIMAVERA LN LOT #114							1	4/25/2019 4/26/2019	1
11771007 11771006	6566 PRIMAVERA LN LOT #93 6570 PRIMAVERA LN LOT #92							1	4/26/2019 4/26/2019	1
11771005 11770013	6574 PRIMAVERA LN LOT #91							1	4/26/2019	1
11770032	7071 PISMO DR LOT #88 7070 PISMO DR LOT #107							1	4/26/2019 4/26/2019	1
11770031 11770014	7062 PISMO DR LOT #106 7063 PISMO DR LOT #89							1	4/26/2019 4/26/2019	1
12357006 12357006	551 LACENECK COURT LOT #58 545 LACENECK COURT LOT #57							1	5/1/2019 5/1/2019	1
12359005 12359005	1115 HOGARTH WAY LOT #96 1132 HOGARTH WAY LOT #23							1	5/1/2019 5/1/2019	1
12359005 11771004	1124 HOGARTH WAY LOT #22							1	5/1/2019 5/1/2019	1
11771003	6578 PRIMAVERA LN LOT #90 6586 PRIMAVERA LN LOT #89							1	5/1/2019	1
11771002 11771001	6590 PRIMAVERA LN LOT #88 6589 PRIMAVERA LN LOT #87							1	5/1/2019 5/1/2019	1
11770050 11770049	9048 CERRO VISTA DR LOT #125 9046 CERRO VISTA DR LOT #124							1	5/20/2019 5/20/2019	1
11770034 11770033	9043 CERRO VISTA DR LOT #109 9047 CERRO VISTA DR LOT #108							1	5/20/2019 5/20/2019	1
11771039	9115 MARISOL LN LOT #125							1	5/20/2019	1
11771038 11771037	9111 MARISOL LN LOT #124 9110 MARISOL LN LOT #123							1	5/20/2019 5/20/2019	1
11771036 11767032	9114 MARISOL LN LOT #122 9106 MARISOL LN LOT #32							1	5/20/2019 5/20/2019	1
11769024 11769023	8564 AVELIN PL LOT #24 8560 AVELIN PL LOT #23							1	5/21/2019 5/21/2019	1
11769022 12357006	8556 AVELIN PL LOT #22 575 LACENECK COURT LOT #62							1	5/21/2019 5/30/2019	1
12357006 12357006 12357007	565 LACENECK COURT LOT #62 565 LACENECK COURT LOT #61 3077 WHISTLING WAY LOT #72							1	5/30/2019 5/30/2019 5/30/2019	1
12357007	3071 WHISTLING WAY LOT #71							1	5/30/2019	1
12357007 11770035	3065 WHISTLING WAY LOT #70 9039 CERRO VISTA DR LOT #110							1	5/30/2019 6/13/2019	1
12357007 12357007	1128 SENEGAL WAY LOT #110 1125 SENEGAL WAY LOT #105							1	8/7/2019 8/7/2019	1
12357007 12357007	1143 SENEGAL WAY LOT #108 1137 SENEGAL WAY LOT #107							1	8/7/2019 8/7/2019	1
12334008	7535 SANGIOVESE DR							1	2/19/2019 3/5/2019	1
12438026 11879007	1004 BELFIORE CT LOT #117 6016 LOUIS WAY LOT #7							1	3/12/2019	1
12436035 12438045	4040 TEVERE PL LOT #74 1001 BELFIORI COURT LOT #115							1	4/10/2019 5/10/2019	1
11504016 11504016	4720 HOLLIDAY LANE LOT #110 4714 HOLLIDAY LN LOT #109							1	5/15/2019 7/22/2019	1
11504016 11504016	4710 HOLLIDAY LN LOT #108 933 MERRIL COURT LOT #19							1	7/22/2019 7/22/2019	1
11504016	941 MERRIL COURT LOT #18							1	7/22/2019 7/22/2019 7/26/2019	1
11771041 11770054	9127 MARISOL LN LOT #127 7086 PISMO DR LOT #129							1	7/26/2019	1
11770053 12357006	7082 PISMO DR LOT #128 759 MINDORO COURT LOT #45				<u> </u>		<u> </u>	1	7/26/2019 8/9/2019	1
12357006 11770041	755 MINDORO COURT LOT #44 9009 CERRO VISTA DR LOT #116							1	8/9/2019 8/13/2019	1
11770040	9011 CERRO VISTA DR LOT #115							1	8/13/2019	

20-0314 A 58 of 85

Unincorporated	
2019	(Jan. 1 - Dec. 31)

			(CCR Title 25	§6202)						
11770039 11770058	9019 CERRO VISTA DR LOT #114 7106 PISMO DR LOT #133							1	0	1
11770057 11770056	7102 PISMO DR LOT #132 7094 PISMO DR LOT #131							1		1
11770055	7090 PISMO DR LOT #130							1	8/13/2019	1
11504016 11504016	947 MERRILL COURT LOT #17 951 MERRILL COURT LOT #16							1	8/19/2019	1
11504016 11504016	938 MERRILL COURT LOT #7 934 MERRILL COURT LOT #6							1	8/19/2019 8/19/2019	1
11771054 11771053	8939 EL CIELO LN LOT #140 8935 EL CIELO LN LOT #139							1	8/22/2019 8/22/2019	1
11771052 11771051	8931 EL CIELO LN LOT #138 8927 EL CIELO LN LOT #137							1		1
11771029	9142 MARISOL LN LOT #115							1	8/22/2019	1
12359005 12359005	1150 HOGARTH WAY LOT #26 1144 HOGARTH WAY LOT #25							1	8/22/2019	1
12359005 12359005	1141 HOGARTH WAY LOT #92 910 HOGARTH COURT LOT #28							1		1
12359005 11771050	902 HOGARTH COURT LOT #27 8923 EL CIELO LN LOT #136							1	9/5/2019 9/5/2019	1
11771049 11771044	8919 EL CIELO LN LOT #135 8916 EL CIELO LN LOT #130							1	9/5/2019	1
11771043	8920 EL CIELO LN LOT #129							1	9/5/2019	1
11771042 11770044	8924 EL CIELO LN LOT #128 9018 CERRO VISTA DR LOT #119							1		1
11770043 11770042	9014 CERRO VISTA DR LOT #118 9010 CERRO VISTA DR LOT #117							1		1
12357006 12357006	774 MINDORO CT LOT #53 780 MINDORO CT LOT #52							1	9/11/2019 9/11/2019	1
12357006 12357006	777 MINDORO CT LOT #48 768 MINDORO CT LOT #54							1	9/11/2019	1
12357006	771 MINDORO CT LOT #47							1	9/11/2019	1
12357006 11504016	765 MINDORO CT LOT #46 957 MERRILL COURT LOT #15							1	9/16/2019	1
11504016 11504016	965 MERRILL COURT LOT #14 971 MERRILL COURT LOT #13							1		1
11504016 12357007	976 MERRILL COURT LOT #8 1113 SENEGAL WAY LOT #103							1	9/16/2019 9/20/2019	1
12357007 12357007 12357007	1109 SENEGAL WAY LOT #102 1101 SENEGAL WAY LOT #101								9/20/2019 9/20/2019 9/20/2019	1
8363014	617 JARDIN CT LOT #107							1	9/30/2019	1
8363013 8363004	623 JARDIN CT LOT #106 626 JARDIN CT LOT #97							1	9/30/2019	1
8363003 11774118	620 JARDIN CT LOT #96 6981 PISMO DR LOT #205							1	9/30/2019 10/3/2019	1
11774117 11774116	6973 PISMO DR LOT #204 6971 PISMO DR LOT #203							1	10/3/2019	1
11774115	6965 PISMO DR LOT #202 6995 PISMO DR LOT #209							1		1
11774121	6993 PISMO DR LOT #208							1	10/3/2019	1
11774120 11774119	6987 PISMO DR LOT #207 6983 PISMO DR LOT #206							1		1
12357007 12357007	4078 ZENAIDA WAY LOT #121 1097 SENEGAL WAY LOT #100							1	10/15/2019 10/15/2019	1
12357007 11774309	1091 SENEGAL WAY LOT #99 3042 MADRID DR LOT #239							1		1
11774308	3044 MADRID DR LOT #238							1	10/16/2019	1
11774214 11774213	3045 MADRID DR LOT #223 3043 MADRID DR LOT #222							1	10/16/2019	1
11774311 11774310	3036 MADRID DR LOT #241 3038 MADRID DR LOT #240							1		1
11774212 11774211	3039 MADRID DR LOT #221 3035 MADRID DR LOT #220							1	10/16/2019 10/16/2019	1
12359005 12359005	917 HOGARTH COURT LOT #31 926 HOGARTH COURT LOT #30							1	10/28/2019 10/28/2019	1
12359005	916 HOGARTH COURT LOT #29							1	10/28/2019	1
12357007 12357007	4084 ZENAIDA WAY LOT #120 4090 ZENAIDA WAY LOT #119							1	10/29/2019	1
12357007 12357007	4091 ZENAIDA WAY LOT #113 1085 SENEGAL WAY LOT #98							1	10/29/2019 10/29/2019	1
12357007 12357007	1079 SENEGAL WAY LOT #97 1075 SENEGAL WAY LOT #96							1	10/29/2019 10/29/2019	1
12359005 12359005	1228 VAN GOGH DRIVE LOT #34 1222 VAN GOGH DRIVE LOT #33							1	10/31/2019 10/31/2019	1
12359005	911 HOGARTH WAY LOT #32							1	10/31/2019	1
11774515 11774514	1110 CATALINA WAY LOT #279 2913 CALYPSO CIR LOT #278							1	10/31/2019	1
11774513 11774512	2907 CALYPSO CIR LOT #277 2905 CALYPSO CIR LOT #276							1	10/31/2019 10/31/2019	1
11774305 11774304	3056 MADRID DR LOT #235 3058 MADRID DR LOT #234							1	11/1/2019 11/1/2019	1
11774218 11774217	3059 MADRID DR LOT #227 3057 MADRID DR LOT #226							1	11/1/2019 11/1/2019	1
11774307	3050 MADRID DR LOT #237							1	11/1/2019	1
11774306 11774216	3052 MADRID DR LOT #236 3051 MADRID DR LOT #225							1	11/1/2019	1
11774215 11774114	3049 MADRID DR LOT #224 6963 PISMO DR LOT #201							1	11/1/2019	1
11774113 11774112	6955 PISMO DR LOT #200 6953 PISMO DR LOT #199							1	11/1/2019 11/1/2019	1
11504016 11504016	977 MERRILL COURT LOT #12 981 MERRILL COURT LOT #11							1	11/5/2019	1
11504016	985 MERRILL COURT LOT #10							1	11/5/2019	1
11504016 12357006	980 MERRILL COURT LOT #9 784 MINDORO COURT LOT #51							1		1
12357006 12357006	790 MINDORO COURT LOT #50 781 MINDORO COURT LOT #49							1	11/5/2019	1
11877002 11771045	346 EAGLE CREEK COURT LOT #7 8912 EL CIELO LN LOT #131		-					1		1
12007002	1329 SENECA CIRCLE LOT #55							1	12/2/2019	1
12007002 12007002	1335 SENECA CIRCLE LOT #54 1341 SENECA CIRCLE LOT #53							1	12/2/2019	1
12007002 12357007	1347 SENECA CIRCLE LOT #52 4094 ZENAIDA WAY LOT #118							1	12/3/2019	1
12357007 12357007	4101 ZENAIDA WAY LOT #115 4095 ZENAIDA WAY LOT #114							1	12/3/2019	1
11774511 11774510	3023 MADRID DR LOT #275 3019 MADRID DR LOT #274		-					1		1
11774502 11774501	3022 MADRID DR LOT #266 3024 MADRID DR LOT #265							1	12/9/2019	1
11774303	3064 MADRID DR LOT #233							1	12/9/2019	1
11774302 11774301	3066 MADRID DR LOT #232 3070 MADRID DR LOT #231							1	12/9/2019	1
11774221 11774220	3069 MADRID DR LOT #230 3065 MADRID DR LOT #229							1	12/9/2019	1
11774219 12359005	3063 MADRID DR LOT #228 1248 VAN GOGH DRIVE LOT #37							1	12/9/2019	1
12359005	1242 VAN GOGH DRIVE LOT #36							1	12/12/2019	1
12359005 3642115	1236 VAN GOGH DRIVE LOT #35 2823 SANTA CLAUS DR							1		1
12633002 12042227	1171 LOMOND DR LOT #2 3648 ROBLE CT							1	1/23/2019 1/24/2019	1
8533202 12366020	6299 LOG CABIN LN 5218 DA VINCI DR							1		1
6250029	1700 BEARFOOT RD							1	1/31/2019	1
32358015 3324405	430 FORNI RD 1045 VIEW CIR							1	2/11/2019	1
7049003	3052 CARLSON DR			I	I	I	1	1	2/22/2019	1

20-0314 A 59 of 85

Unincorporated	
2019	(Jan. 1 - Dec. 31)

		(CCR Title 25	§6202)						
11910010 12366006	4341 SILVER DOVE WAY 5187 DA VINCI DR						1	2/25/2019 2/26/2019	1
927051	7126 STACY LN						1	3/1/2019	1
7006363 12060016	2190 CERCIS CT 2768 VIA FIORI						1	3/28/2019	1
3524610 3342313	2429 BLITZEN RD 1726 DELAWARE ST						1	3/29/2019 4/8/2019	1
32542024 9333007	3386 MOREL WAY 7020 NUTMEG LN						1	4/12/2019 4/16/2019	1
8310121	3434 MAJAR CT						1	4/23/2019	1
12366019 3429415	5200 DA VINCI DR 1218 APACHE AVE						1	5/3/2019 5/13/2019	1
9525005 7041032	4303 OMO RANCH RD 3191 CHASEN DR						1	5/16/2019 5/20/2019	1
8703080	8126 SOUTH SHINGLE RD						1	5/29/2019 5/30/2019	1
12613044 12412053	2060 SPYGLASS DR 3215 BORDEAUX DR						1	5/31/2019	1
10947016 12516133	7099 STEEPLE CHASE DR 1036 ELMWOOD CT						1	5/31/2019 6/5/2019	1
3521309 9038020	2185 MINAL ST 4456 GALAXY CT						1	6/5/2019 6/10/2019	1
12366022 3384124	5242 DA VINCI DR 548 KORU ST						1	6/11/2019 6/12/2019	1
4808034	4401 HIDDEN CANYON						1	6/12/2019	1
4812168 8006101	3209 NEWTOWN RD 1861 MINNICONJOU DR						1	6/12/2019 6/12/2019	1
3524608 633201	2419 BLITZEN RD 400 COLOMA HEIGHTS RD						1	6/14/2019 6/20/2019	1
8014706 12366002	1275 PROSPECTOR TRL 5235 DA VINCI DR						1		1
9111005	1520 LARELYN LN						1	6/27/2019	1
3475407 12413019	1827 CRYSTAL AIR DR 245 PLIO CT						1	7/1/2019 7/11/2019	1
3330407 1510206	1396 PEBBLE BEACH DR 7118 EIGHTH AVE						1	7/15/2019 7/16/2019	1
4175102	5194 PINE RIDGE CT						1	7/17/2019 7/18/2019	1
3465406 8217401	1838 OSAGE CIR 3669 CAMBRIDGE RD						1	7/24/2019	1
8807047 1515210	6760 OLYMPUS DR 7149 NINTH AVE						1	7/30/2019	1
12627114 3363116	4204 KILT CIR 1651 HEKPA DR	 					1	8/1/2019 8/2/2019	1
3384115	504 KORU ST						1	8/8/2019	1
3234206 8328245	211 GLENMORE WAY 3421 SANTOS CT						1	8/9/2019	1
8106212 8410011	1464 CRYSTAL AIR DR 7285 MOSQUITO RD						1	8/12/2019 8/14/2019	1
11046089 8219309	162 GUADALUPE DR 2867 GLADSTONE LN						1	8/15/2019 8/15/2019	1
3524108	2404 WASABE DR						1	8/19/2019	1
10522051 8820003	EAST EL LARGO DR 5590 GARDEN VALLEY RD						1	8/20/2019 8/21/2019	1
3425104 8317203	1179 TOMAHAWK LN 3161 BONANZA DR						1	8/22/2019 8/23/2019	1
3471226 10434015	1748 SAPONI ST 4200 SOARING HAWK LN						1	8/28/2019 8/28/2019	1
2573407	2387 SIERRA HOUSE TRAIL						1	8/29/2019	1
11911017 4189111	4271 MARBLE RIDGE RD 7318 SOUTH VIEW DR						1		1
3411104 10906017	1857 HAIDAS CIR 4432 BENTON WAY						1	9/6/2019 9/10/2019	1
10932046 31905030	4984 BARNETT RANCH RD 5350 GRASSY RUN RD						1	9/12/2019 9/17/2019	1
3381305	1278 BOREN WAY						1	9/17/2019	1
3417205 8008120	1593 IROQUOIS CIR 1897 SUSQUEHANA DR						1	9/18/2019 9/19/2019	1
12329008 1537022	3924 GREENVIEW DR 7153 STATE HWY 89						1	9/19/2019 9/24/2019	1
2574315 12366012	1955 HIGH MEADOW TRL 5121 DA VINCI DR						1		1
8547018	2980 HASSLER RD						1	10/4/2019	1
4172107 12353005	5263 GOLDEN ASPEN DR 226 ROSCOMMON CT						1	10/7/2019 10/10/2019	1
8515103 8225103	2971 SWANSBORO RD 2901 COUNTRY CLUB DR						1	10/14/2019 10/15/2019	1
10230001 7013122	3500 FOUR SPRINGS RD 4130 CARLSON CT						1	10/15/2019 10/21/2019	1
7233108	2019 BOGUS POINT CT						1	10/21/2019	1
12041104 11002036	3304 BEATTY DR 1783 LAKEHILLS DR						1	10/22/2019 10/23/2019	1
8554042 4671005	3750 NORTH CANYON RD 3102 SQUIRREL HOLLOW						1	10/24/2019 10/24/2019	1
8571502	2950 LAWYER DR						1	10/25/2019	1
7211312 7017257	1730 DEADWOOD CT 3519 ROSEBUD						1	11/5/2019	
33162018 10451031	7076 Shinn Ranch Road 110 OPUS ONE CT						1	11/6/2019	
3234305 10523039	2366 HIGHLANDS DR 1325 LOWER LAKE CT	 					1	11/6/2019	
12424015	601 THALASSA CT						1	11/21/2019	
8527405 4681012	3192 BUCKEYE CT 3137 BIG OAK CT						1	11/22/2019 11/22/2019	
3337125 8317308	543 COCHISE CIR 3217 BOEING RD						1		
7041015 9015103	3216 CHASEN DR 4293 LORRAIN ST						1	12/2/2019 12/5/2019	
9015104	4285 LORRAIN STREET						1	12/6/2019	
12330023 12329002	5005 DA VINCI DR 3840 GREENVIEW DR						1		-
7820071 10205007	4050 BLACKHAWK LN 1111 OLD NEUMANN RD						1		1
6140107 4272012	5611 HOLLOW LN 4647 JENKINSON CIR	 					1	12/12/2019 12/17/2019	
9602098	3121 TEXAS HILL RD						1	12/18/2019	
12060011 12424009	2791 VIA FIORI 2841 CAPETANIOS DR						1		
1610131 3419213	8581 ALICE LN 2120 LOST LN	1		<u> </u>			1	1/28/2019 3/13/2019	
6246010 8911084	3495 MOSSWOOD RD 2736 HAY RANCH RD	 					1		
11059051	1065 LA SIERRA DR 4527 WHISTLING WIND WY						1		
11055209	1621 ENCINA CT						1	1/11/2019	
8310115 9255031	3429 MAJAR CT 1970 Goldorado Trl						1	1/14/2019 1/16/2019	
4179305 4177402	5251 MILLWOOD DR 5435 BLUE MOUNTAIN DR						1		
8231113	3709 SHERIDAN RD						1	1/25/2019	
8428006 11505107	3234 WASATCH RD 2201 DEER VALLEY RD						1	1/29/2019	
8234304 7316109	3620 CHELSEA RD 1943 BLUE BELL CT						1	3/11/2019 3/13/2019	
12015002 12406306	3630 PARK DR 401 CONSTANTINE CT						1	3/19/2019 3/25/2019	
4639028	6271 TWILANE RD						1	3/28/2019	1
8824216 3466508	5910 GARDEN PARK DR 2028 HIDATSA CIR						1	4/4/2019 4/17/2019	
12358008	5309 DA VINCI DR					L	1	4/17/2019	

20-0314 A 60 of 85

Unincorporated	
2019	(Jan. 1 - Dec. 31)

T					r	r			
							1		
							1		
							1		
							1		
							1		
3453 KIMBERLY RD							1	5/15/2019	
1545 OGLALA CT							1	6/25/2019	
1001 ELK RANCH RD							1	9/11/2019	
5520 STAMPEDE LN							1	10/30/2019	
7174 CAPPS CROSSING RD							1	3/13/2019	
8620 NORTH LN							1	6/7/2019	
2520 RISING HILL RD							1	6/20/2019	
4461 STUDEBAKER RD							1	8/14/2019	
8241 MEEKS BAY AVE							1	8/23/2019	
8579 MEEKS BAY AVE							1	8/27/2019	
8523 MEEKS BAY AVE							1	9/11/2019	
							1	9/16/2019	
							1	9/18/2019	
8601 STATE HWY 89							1	9/20/2019	
4091 ALAMEDA RD							1	12/4/2019	
							1	12/13/2019	
							1	12/23/2019	
							1	12/30/2019	
							1	11/12/2019	
6125 PONY EXPRESS TRI							1	1/10/2019	
							1	1/14/2019	
							1	2/5/2019	
							1	2/26/2019	
4336 ALAMEDA RD							1	3/13/2019	
5970 GARDEN VALLEY RD							1	3/25/2019	
							1	3/26/2019	
4001 BARKING DOG RD							1	5/1/2019	
							1	5/2/2019	
							1		
							1	5/8/2019	
							1	5/28/2019	
							1		
							1		
					l		1	7/15/2019	
							1	7/18/2019	
3998 HARRIS RD							1	7/19/2019	
							1	9/5/2019	
							1		
1260 ZANDONELLA RD							1	10/2/2019	
	1001 ELK RANCH RD 1001 ELK RANCH RD 1717 (CAPPS CROSSING RD 1820 NORTH LN 1821 MEEKS BAY AVE 1857 MEEKS BAY AVE 1857 MEEKS BAY AVE 1857 MEEKS BAY AVE 1857 MEEKS BAY AVE 1936 ARTELOPE WAY 1860 STATE HWY 89 4001 ALAMEDA RD 2200 CASCADE RD 2205 ROOSTRE IN 4690 TWODLAND DR 6125 PONY EXPRESS TRL 4001 TAUNDERBIRD LN 2200 URBMAC LN 2200 URBM PORT IN 2301 BURRMAC LN 2302 WURDRESS TRL 4001 BARKING BOR RD 1310 SEVENTH AVE 5970 ARDEN VALLEY RD 4001 TRUNDEG BOR DD 1811 HHNRY PL 3161 SHINGLE SPRINGS DR 237 SEVENTH AVE 5970 MUCTORY MINE RD 13161 SHINGLE SPRINGS DR 3161 SHINGLE SPRINGS DR 3161 SHINGLE SPRINGS DR 3161 SHINGLE SPRING SDR 3162 S	3426 GREENVIEW DR 3446 GREENVIEW DR 3442 GREENVIEW DR 3446 CREENVIEW DR 1980 LAKE CITY CT 7040 BEAVER POND RD 3453 GREENVIEW DR 3453 KMMERLY RD 3453 KMMERLY RD 1546 GGLAA CT 1001 ELK RANCH RD 6520 STAMPEDE LN 2520 STAMPEDE LN 7174 CAPPS CROSSING RD 8620 NORTH N 2520 RENS BAY AVE 8520 NORTH N 2520 RENS BAY AVE 8521 MEEKS BAY AVE 2520 STAMPENDE DD 8230 NORTH N 2520 ROSSING RD 8241 MEEKS BAY AVE 2520 STAMPENDE DD 8250 NORTH N 2520 GASCARER RD 8241 MEEKS BAY AVE 2520 GASCARER RD 8250 NORTH N 4691 STATEHWY B9 4091 ALAMEDA RD 2200 CASCARE RD 2200 CASCARE RD 2200 CASCARE RD 4680 WOODLAND DR 6125 FONY EXPRESS TRL 4690 FUNDERBIRD LN 2200 GASCARER RD 4220 BURRMAC LN 2200 BURRMAC LN 4220 BURRMAC LN 2200 BURRMAC LN 4200 TRUST HORT LN 2235 BUCKE SAR RD 4201 TRUST HORT ND 2235 BUCKS BAR RD 4225 MUCKE SAR RD	1426 GREEN/IEW DR 1424 GREEN/IEW DR 1424 GREEN/IEW DR 1420 CREEN/IEW DR 1490 LAKE GTY CT 1740 DEAVER POND RD 3403 KMBERLY RD 1545 OGLAA CT 1001 LKE GTY CT 1706 DEAVER POND RD 3403 KMBERLY RD 1545 OGLAA CT 1001 ELK RANCH RD 6520 STAMPEDE LN 1717 CAPPS CROSSING RD 8620 NORTH LN 2520 RISING HILL RD 4461 STUDEBAKER RD 8241 MEEKS BAY AVE 8253 MEEKS BAY AVE 8250 NORTH LN 8250 NORTH LN <td< td=""><td>1426 GREEN/IEW DR </td><td>1426 GREEN/IEW DR </td><td>1426 GREEN/EW DR </td><td>1426 GREENVEW DR 344 GREENVEW DR 1420 GREENVEW DR 1980 LAKE CITY CT 1980 LAKE CITY CITY CIT 1980 LAKE CITY CITY CIT 1980 LAKE CITY CITY CITY CITY CITY CITY CITY CITY</td><td>1426 GREENVIEW DR 1 1424 GREENVIEW DR 1 1424 GREENVIEW DR 1 1490 LAKE CITY GT 1 1900 LAKE CITY GT 1 1900 LAKE CITY GT 1 1900 LAKE CITY GT 1 1456 OGLAA CIT 1 1001 ELK RANCH RD 1 156 OGLAA CIT 1 1001 ELK RANCH RD 1 156 OGLAA CIT 1 1001 ELK RANCH RD 1 1100 ELK RANCH RD 1 1100 ELK RANCH RD 1 1100 ELK RANCH RD 1 1110 CAPPS CROSSING RD 1 1110 CAPPS CROSSING RD 1 1111 CAP</td><td>3436 GREENVEW DR 1 4223019 3444 GREENVEW DR 1 4232019 3444 GREENVEW DR 1 4232019 3440 GREENVEW DR 1 4232019 3450 GREENVEW DR 1 4282019 3460 GREENVEW DR 1 4282019 3460 GREENVEW DR 1 4282019 3460 GREENVER POND RD 1 4282019 3451 MMERLY RD 1 5152019 1010 ELK RANCH RD 1 10320219 1714 CAPS CROSSING RD 1 6702019 2520 RISMCH RD 1 6702019 2520 RISMC RD 1 8720219 3620 MERCH RD 1 8720219 3621 MERCS BAY ANE 1 8720219 3623 MERCH RD 1 9162019 3643 STATELOPE WAR 1 9162019 3624 MERCS BAY ANE 1 9162019 3625 MERCH RD 1 9162019 3626 MERCS BAY ANE 1 9162019 3626 MARCE RD 1 1 9262019</td></td<>	1426 GREEN/IEW DR	1426 GREEN/IEW DR	1426 GREEN/EW DR	1426 GREENVEW DR 344 GREENVEW DR 1420 GREENVEW DR 1980 LAKE CITY CT 1980 LAKE CITY CITY CIT 1980 LAKE CITY CITY CIT 1980 LAKE CITY CITY CITY CITY CITY CITY CITY CITY	1426 GREENVIEW DR 1 1424 GREENVIEW DR 1 1424 GREENVIEW DR 1 1490 LAKE CITY GT 1 1900 LAKE CITY GT 1 1900 LAKE CITY GT 1 1900 LAKE CITY GT 1 1456 OGLAA CIT 1 1001 ELK RANCH RD 1 156 OGLAA CIT 1 1001 ELK RANCH RD 1 156 OGLAA CIT 1 1001 ELK RANCH RD 1 1100 ELK RANCH RD 1 1100 ELK RANCH RD 1 1100 ELK RANCH RD 1 1110 CAPPS CROSSING RD 1 1110 CAPPS CROSSING RD 1 1111 CAP	3436 GREENVEW DR 1 4223019 3444 GREENVEW DR 1 4232019 3444 GREENVEW DR 1 4232019 3440 GREENVEW DR 1 4232019 3450 GREENVEW DR 1 4282019 3460 GREENVEW DR 1 4282019 3460 GREENVEW DR 1 4282019 3460 GREENVER POND RD 1 4282019 3451 MMERLY RD 1 5152019 1010 ELK RANCH RD 1 10320219 1714 CAPS CROSSING RD 1 6702019 2520 RISMCH RD 1 6702019 2520 RISMC RD 1 8720219 3620 MERCH RD 1 8720219 3621 MERCS BAY ANE 1 8720219 3623 MERCH RD 1 9162019 3643 STATELOPE WAR 1 9162019 3624 MERCS BAY ANE 1 9162019 3625 MERCH RD 1 9162019 3626 MERCS BAY ANE 1 9162019 3626 MARCE RD 1 1 9262019

Note: "+" indicates an optional field

Cells in grey contain auto-calculation formulas

	Project Identifier		Afford	ability by Hou	sehold Incon	nes - Building	Permits			
Current APN	1 Street Address	Very Low- Income Deed Restricted	Very Low- Income Non Deed Restricted	Low- Income Deed Restricted	7 Low- Income Non Deed Restricted	Moderate- Income Deed Restricted	Moderate- Income Non Deed Restricted	Above Moderate- Income	8 Building Permits Date Issued	9 # of Units Issued Building Permits
art Data Entry Below 329112013	East Road	0	0	1	0	15	44	476	2/15/2019	536
11617108 43240039	2845 Hotchkiss Ct 2801 Westview Drive			1		1			12/31/2019 12/31/2019 12/31/2019	1
329402010 331522005	3260 Grace Drive 515 CAPPELLA DRIVE					1			12/31/2019 12/31/2019 12/31/2019	1
41381010 51502001	5032 Mount Pleasant Drive 1496 Sean Drive					1			12/31/2019 12/31/2019 12/31/2019	1
329162059 79121022	4331 BLANCHARD RD 4360 Fairglade Rd					1			12/31/2019 12/31/2019 12/31/2019	1
94020014 43224017	6500 Perry Creek Road 2901 Elmer St.					1			12/31/2019 12/31/2019	1
73313026 54422036	3085 Talking Mountain Trl 4243 Toyan Drive					1			12/31/2019 12/31/2019	1
62390035 61061017	3158 Brauer Road 4231 Wild Lilac Lane					1			12/31/2019 12/31/2019	1
101252059 8816006	3001 Polaris Ct 7055 UNION FLAT LN					1	1		12/31/2019 2/11/2019	1
31704003 5130040	1332 GOLD STRIKE DR 3421 TOWHEE LN						1		2/22/2019 4/19/2019	1
31723047 6922025	2022 CABIAO RD 2680 NORTH SHINGLE RD						1		4/25/2019 6/13/2019	1
12431115 31725036	660 HILLVIEW CT 2519 MORTARA CIR						1		9/13/2019 10/28/2019	1
8550007 32503012	3418 RIO VISTA WAY 6973 SUNRISE LN						1		11/25/2019 1/22/2019	1
8219204 11053128	3119 ROYAL DR 734 CRESTA CT						1		1/22/2019 1/22/2019 3/11/2019	1
9030011 10230013	4609 HILLWOOD DR 2449 SANFORD DR						1		3/14/2019 3/15/2019	1
7020008 10932034	3303 PONDEROSA RD 2515 BARNETT RANCH CT						1		5/15/2019 5/31/2019	1
4812168 9502104	3211 NEWTOWN RD 3141 OMO RANCH RD						1		6/12/2019 6/17/2019	1
10011011 9913038	1359 CABLE RD 4054 GRINDSTONE WAY						1		6/28/2019 8/8/2019	1
9020052 8227102	4864 CRESCENT HILL LN 3164 OAKWOOD RD						1		8/20/2019 10/2/2019	1
32707037 9115017	4047 SAYOMA LN						1		10/16/2019 10/17/2019	1
10508048	1654 PAMPAS LN 1081 EL CAMPO RD						1		12/18/2019	1
10919125 7104031	5076 HIGHCREST DR 826 ORCHARD CT						1		2/25/2019 3/18/2019	1
7021043 7026107	4151 CARLSON CT 3755 LILY LN						1		3/28/2019 5/29/2019	1
10907186 4604185	3969 LAKEVIEW DR 6216 LADIES VALLEY RD						1		3/22/2019 3/27/2019	1
8722016 7013111	3521 COTHRIN RANCH RD 2821 SIERRA VISTA RD						1		5/29/2019 7/17/2019	1
9111040 6914037	1565 LARELYN LN 2544 WHITE OAK RD						1		5/20/2019 10/2/2019	1
7013126 7629060	2828 CARLSON DR 6220 LYNX TRL						1		10/4/2019 10/4/2019	1
10214068 10508087	1400 RIO TIERRA CT 4001 BARKING DOG RD						1		10/15/2019 10/15/2019	1
31719028 9903017	5502 MEESHA LN 4880 WOODLAND DR						1		10/25/2019 11/15/2019	1
7026138	3681 SOAP PLANT LN						1		12/6/2019	1
5153025 6910112	3518 BIG CUT RD 2122 SLEEPY HOLLOW DR						1		12/16/2019 12/20/2019	1
31920016 8912028	5860 GOLD LEAF LN 1250 RANCHO VISTA LANE						1	1	12/27/2019 1/23/2019	1
9039009 9416038 8545008	4123 SOTTILE LN 3180 RUNNING CREEK RD							1	6/25/2019 9/26/2019	1
9207049 9802132	3060 GREENBROOK DR 5085 UNION MINE RD							1	11/13/2019 2/4/2019 2/6/2019	1
9243009	4625 NORTHBEND RD 6835 SODALITE ST							1	3/22/2019	1
31924056 9919043	4862 MAGGIE CT 4940 LAKESIDE DRIVE							1	4/23/2019 5/21/2019	1
7104031 9802126	820 ORCHARD CT 4564 CEDAR RAVINE RD							1	3/18/2019 6/18/2019	1
961014 10518016	9610 BROCKLISS CANYON RD 2230 BURRMAC LN							1	7/31/2019 8/20/2019	1
9804021 4627017	1260 ZANDONELLA RD 5251 BUCKS BAR RD							1	12/5/2019 12/20/2019	1
6155046 4182029	2303 GEORGIA SLIDE RD 4925 DIGGINS TRL							1	1/10/2019	1
7804017	4781 PLEASANT VALLEY GRANGE RD							1	2/6/2019	1
8901067 4650053	5391 THOMPSON HILL RD 5525 MEANDER LANE							1	2/27/2019 4/19/2019	1
6011032 7701172	5140 MAC LEOD TRL 5000 CAMPINI WAY							1	4/24/2019 5/17/2019	1
7411046 9243020	3225 MAGIC MORGAN TRL 3450 RAMALES LN							1	8/8/2019 10/4/2019	1
8844012 4269031	6080 PROSPECTORS RD 2743 AMBER TRAIL							1	10/18/2019 10/24/2019	1
9206058 9039022	4040 MAISY LN 3512 HIGHBURY LN							1	10/29/2019 11/7/2019	1
6150017 9209053	2699 GEORGIA SLIDE RD 4983 TULLIS MINE RD							1	11/12/2019 11/14/2019	1
4816038 12357006	3047 BRAEBURN LN 9075 BRONZEWING PLACE LOT #9							1	12/10/2019 1/14/2019	1
12357006 12357006	9069 BRONZEWING PLACE LOT #8 9061 BRONZEWING PLACE LOT #7							1	1/14/2019 1/14/2019	1
12357006	3009 WHISTLING WAY LOT #63							1	1/17/2019	1
12357006 12359005	9017 BRONZEWING PLACE LOT #1 1095 HOGARTH WAY LOT #99							1	1/17/2019 1/23/2019	1
12359005 12359005	1110 HOGARTH WAY LOT #20 1104 HOGARTH WAY LOT #19							1	1/23/2019 1/23/2019	1
11771022 11771021	6541 PRIMAVERA LN LOT #108 6533 PRIMAVERA LN LOT #107							1	1/24/2019 1/24/2019	1
11771016 11771015	6530 PRIMAVERA LN LOT #102 6534 PRIMAVERA LN LOT #101							1	1/24/2019 1/24/2019	1
12357006 12357006	3012 WHISTLING WAY LOT #147 3015 WHISTLING WAY LOT #64							1	1/29/2019 1/29/2019	1
12357006	3006 WHISTLING LANE LOT #148					I		1	1/29/2019	1

20-0314 A 62 of 85

Er Dorado County - Unincorporated
2019

Note: "+" indicates an optional field

Cells in grey contain auto-calculation formulas

12357006 12352019	9025 BRONZEWING PLACE LOT #2 730 WYETH CT LOT #211		1	1/29/2019 1/30/2019	
12347001 12352028	2582 ORSAY WAY LOT #69 707 WYETH CT LOT #220		1	1/30/2019 1/31/2019	
12351006	3242 FABRIANO WAY LOT #110		1	1/31/2019	
12347016 12347012	2504 ORSAY WAY LOT #84 2524 ORSAY WAY LOT #80		1	1/31/2019 1/31/2019	
12438003 12365022	5192 PADOVA DR LOT #94 6247 WESTERN SIERRA WAY LOT #62		 1	2/11/2019 2/11/2019	
11771012 11771023	6546 PRIMAVERA LN LOT #98 6545 PRIMAVERA LN LOT #109		1	2/11/2019 2/14/2019	
11771014	6538 PRIMAVERA LN LOT #100		1	2/14/2019	
11771013 12438022	6542 PRIMAVERA LN LOT #99 5103 PADOVA DR LOT #113		1	2/14/2019 2/22/2019	
12357006 12357006	3018 WHISTLING WAY LOT #146 3024 WHISTLING WAY LOT #145		1	2/27/2019 2/27/2019	
12357006	3021 WHISTLING WAY LOT #65		1	2/27/2019	
11771025 11771024	6557 PRIMAVERA LN LOT #111 6549 PRIMAVERA LN LOT #110		1	3/1/2019 3/1/2019	
11771011 11771010	6550 PRIMAVERA LN LOT #97 6554 PRIMAVERA LN LOT #96	 	 1	3/1/2019 3/1/2019	
12436045	1586 ELMORES WAY LOT #127		1	3/5/2019	
11769013 11769012	8511 AVELIN PL LOT #13 8515 AVELIN PL LOT #12		1	3/6/2019 3/6/2019	
11769011 11769010	8519 AVELIN PL LOT #11 8523 AVELIN PL LOT #10	 	 1	3/6/2019 3/6/2019	
11770026	7034 PISMO DR LOT #101		1	3/6/2019	
11770025 11770020	7028 PISMO DR LOT #100 7029 PISMO DR LOT #95		1	3/6/2019 3/6/2019	
11770019 11774607	7035 PISMO DR LOT #94 1087 CATALINA WAY LOT #291	 	 1	3/6/2019 3/6/2019	
11774606	1081 CATALINA WAY LOT #290		1	3/6/2019	
11774605 12359005	1079 CATALINA WAY LOT #289 1101 HOGARTH WAY LOT #98		1	3/6/2019 3/12/2019	
12359005 12359005	1109 HOGARTH WAY LOT #97 1118 HOGARTH WAY LOT #21		 1	3/12/2019 3/12/2019	
11769017	8536 AVELIN PL LOT #17		 1	3/13/2019 3/13/2019	
11769016 11769009	8532 AVELIN PL LOT #16 8527 AVELIN PL LOT #9		1	3/13/2019	
11769008 11774604	8531 AVELIN PL LOT #8 1071 CATALINA WAY LOT #288	 	 1	3/13/2019 3/13/2019	
11774603	1069 CATALINA WAY LOT #287		1	3/13/2019	
11774602 11774601	1059 CATALINA WAY LOT #286 1057 CATALINA WAY LOT #285		1	3/13/2019 3/13/2019	
11770028 11770027	7046 PISMO DR LOT #103 7038 PISMO DR LOT #102	 +	 1	3/13/2019 3/13/2019	
11770018	7039 PISMO DR LOT #93		1	3/13/2019	
11770017 12357006	7047 PISMO DR LOT #92 3030 WHISTLING WAY LOT #144		1	3/13/2019 3/19/2019	
12357006 12357006	3033 WHISTLING WAY LOT #67 3027 WHISTLING WAY LOT #66		 1	3/19/2019 3/19/2019	
11771027 11771026	6569 PRIMAVERA LN LOT #113		1	4/8/2019 4/8/2019	
11771009	6561 PRIMAVERA LN LOT #112 6558 PRIMAVERA LN LOT #95		1	4/8/2019	
11771008 11769021	6562 PRIMAVERA LN LOT #94 8552 AVELIN PL LOT #21		1	4/8/2019 4/8/2019	
11769020 11769019	8548 AVELIN PL LOT #20		1	4/8/2019 4/8/2019	
11770030	8544 AVELIN PL LOT #19 7058 PISMO DR LOT #105		1	4/8/2019	
11769018 11770029	8540 AVELIN PL LOT #18 7050 PISMO DR LOT #104		 1	4/8/2019 4/8/2019	
11770016 11770015	7051 PISMO DR LOT #91		1	4/8/2019 4/8/2019	
12357006	7059 PISMO DR LOT #90 3036 WHISTLING WAY LOT #143		1	4/8/2019	
12357006 12357006	3042 WHISTLING WAY LOT #142 3048 WHISTLING WAY LOT #141		1	4/8/2019 4/8/2019	
12357006 12436003	3045 WHISTLING WAY LOT #68 8125 TREVI WAY LOT #12		1	4/8/2019 4/10/2019	
11769007	606 EVANS CT LOT #7		1	4/25/2019	
11769006 11769005	610 EVANS CT LOT #6 8557 AVELIN PL LOT #5		1	4/25/2019 4/25/2019	
11769001 11771028	601 EVANS CT LOT #1 6573 PRIMAVERA LN LOT #114	 	 1	4/25/2019 4/26/2019	
11771007	6566 PRIMAVERA LN LOT #93		1	4/26/2019	
11771006 11771005	6570 PRIMAVERA LN LOT #92 6574 PRIMAVERA LN LOT #91		1	4/26/2019 4/26/2019	
11770013 11770032	7071 PISMO DR LOT #88 7070 PISMO DR LOT #107	 	 1	4/26/2019 4/26/2019	
11770031	7062 PISMO DR LOT #106		1	4/26/2019	
11770014 12357006	7063 PISMO DR LOT #89 551 LACENECK COURT LOT #58		1	4/26/2019 5/1/2019	
12357006 12359005	545 LACENECK COURT LOT #57 1115 HOGARTH WAY LOT #96	+	 1	5/1/2019 5/1/2019	
12359005	1132 HOGARTH WAY LOT #23		 1	5/1/2019	
12359005 11771004	1124 HOGARTH WAY LOT #22 6578 PRIMAVERA LN LOT #90		1	5/1/2019 5/1/2019	
11771003 11771002	6586 PRIMAVERA LN LOT #89 6590 PRIMAVERA LN LOT #88	 	 1	5/1/2019 5/1/2019	
11771001	6589 PRIMAVERA LN LOT #87		 1	5/1/2019	
11770050 11770049	9048 CERRO VISTA DR LOT #125 9046 CERRO VISTA DR LOT #124		 1 1	5/20/2019 5/20/2019	
11770034 11770033	9043 CERRO VISTA DR LOT #109 9047 CERRO VISTA DR LOT #108		 1	5/20/2019 5/20/2019	
11771039	9115 MARISOL LN LOT #125		1	5/20/2019	
11771038 11771037	9111 MARISOL LN LOT #124 9110 MARISOL LN LOT #123		1	5/20/2019 5/20/2019	
11771036 11767032	9114 MARISOL LN LOT #122 9106 MARISOL LN LOT #32	 +	 1	5/20/2019 5/20/2019	
11769024	8564 AVELIN PL LOT #24		1	5/21/2019	
11769023 11769022	8560 AVELIN PL LOT #23 8556 AVELIN PL LOT #22		 1	5/21/2019 5/21/2019	
12357006 12357006	575 LACENECK COURT LOT #62 565 LACENECK COURT LOT #61	 +	 1	5/30/2019 5/30/2019	
12357007	3077 WHISTLING WAY LOT #72		1	5/30/2019	
12357007 12357007	3071 WHISTLING WAY LOT #71 3065 WHISTLING WAY LOT #70		1 1	5/30/2019 5/30/2019	
11770035 12357007	9039 CERRO VISTA DR LOT #110 1128 SENEGAL WAY LOT #110	 +	 1	6/13/2019 8/7/2019	
12357007	1125 SENEGAL WAY LOT #105		1	8/7/2019	
12357007 12357007	1143 SENEGAL WAY LOT #108 1137 SENEGAL WAY LOT #107		 1 1	8/7/2019 8/7/2019	
12334008 12438026	7535 SANGIOVESE DR 1004 BELFIORE CT LOT #117		 1	2/19/2019 3/5/2019	
11879007	6016 LOUIS WAY LOT #7		 1	3/12/2019	
12436035 12438045	4040 TEVERE PL LOT #74 1001 BELFIORI COURT LOT #115		1	4/10/2019 5/10/2019	
11504016 11504016	4720 HOLLIDAY LANE LOT #110 4714 HOLLIDAY LN LOT #109	+	 1	5/15/2019 7/22/2019	
11504016	4710 HOLLIDAY LN LOT #108		1	7/22/2019	
11504016 11504016	933 MERRIL COURT LOT #19 941 MERRIL COURT LOT #18		1	7/22/2019 7/22/2019	
11771041 11770054	9127 MARISOL LN LOT #127 7086 PISMO DR LOT #129	 +	 1	7/26/2019 7/26/2019	
11770053	7082 PISMO DR LOT #128		1	7/26/2019	
12357006 12357006	759 MINDORO COURT LOT #45 755 MINDORO COURT LOT #44		1	8/9/2019 8/9/2019	
11770041	9009 CERRO VISTA DR LOT #116		1	8/13/2019	

20-0314 A 63 of 85

2019 11770039 11770058 11770058 11770055 11770055 11504016 11504016 11504016 11504016 11771054 11771052	(Jan. 1 - Dec. 31) 3019 CERRO VISTA DR LOT #114 7106 PISMO DR LOT #133 7102 PISMO DR LOT #132 7094 PISMO DR LOT #131 7090 PISMO DR LOT #130	Cells in grey conta	in auto-calculation formula	15		1	8/13/2019	
11770058 11770057 11770056 1170055 11504016 11504016 11504016 11771054 11771054	7106 PISMO DR LOT #133 7102 PISMO DR LOT #132 7094 PISMO DR LOT #131					1	8/13/2019	
11770057 11770056 11770055 11504016 11504016 11504016 11504016 11771054 11771053	7102 PISMO DR LOT #132 7094 PISMO DR LOT #131							
11504016 11504016 11504016 11504016 11771054 11771053	7090 PISMO DR LOT #130					1 1 1	8/13/2019 8/13/2019 8/13/2019	
11504016 11504016 11771054 11771053	947 MERRILL COURT LOT #17					1 1	8/13/2019 8/19/2019	
11771054 11771053	951 MERRILL COURT LOT #16 938 MERRILL COURT LOT #7					1	8/19/2019 8/19/2019	
	934 MERRILL COURT LOT #6 8939 EL CIELO LN LOT #140					1	8/19/2019 8/22/2019 8/22/2019	
	8935 EL CIELO LN LOT #139 8931 EL CIELO LN LOT #138					1	8/22/2019	
11771051 11771029	8927 EL CIELO LN LOT #137 9142 MARISOL LN LOT #115					1	8/22/2019 8/22/2019	
12359005 12359005 12359005	1150 HOGARTH WAY LOT #26 1144 HOGARTH WAY LOT #25 1141 HOGARTH WAY LOT #92					1 1 1	8/22/2019 8/22/2019 9/5/2019	
12359005	910 HOGARTH COURT LOT #92 910 HOGARTH COURT LOT #28 902 HOGARTH COURT LOT #27					1	9/5/2019 9/5/2019	
11771050 11771049	8923 EL CIELO LN LOT #136 8919 EL CIELO LN LOT #135					1	9/5/2019 9/5/2019	
11771043 11771044 11771043	8916 EL CIELO LN LOT #130 8920 EL CIELO LN LOT #129					1	9/5/2019 9/5/2019	
11771042	8924 EL CIELO LN LOT #128 9018 CERRO VISTA DR LOT #119					1	9/5/2019 9/10/2019	
11770043 11770042	9014 CERRO VISTA DR LOT #118 9010 CERRO VISTA DR LOT #117					1	9/10/2019 9/10/2019	
12357006 12357006	774 MINDORO CT LOT #53 780 MINDORO CT LOT #52					1	9/11/2019 9/11/2019	
12357006 12357006	777 MINDORO CT LOT #48 768 MINDORO CT LOT #54					1	9/11/2019 9/11/2019	
12357006 12357006	771 MINDORO CT LOT #47 765 MINDORO CT LOT #46					1	9/11/2019 9/11/2019	
11504016 11504016	957 MERRILL COURT LOT #15 965 MERRILL COURT LOT #14					1	9/16/2019 9/16/2019	
11504016 11504016	971 MERRILL COURT LOT #13 976 MERRILL COURT LOT #8					1	9/16/2019 9/16/2019	
12357007 12357007	1113 SENEGAL WAY LOT #103 1109 SENEGAL WAY LOT #102					1	9/20/2019 9/20/2019	
12357007 8363014	1101 SENEGAL WAY LOT #101 617 JARDIN CT LOT #107					1	9/20/2019 9/30/2019	
8363013 8363004	623 JARDIN CT LOT #106 626 JARDIN CT LOT #97					1	9/30/2019 9/30/2019	
8363003 11774118	620 JARDIN CT LOT #96 6981 PISMO DR LOT #205					1	9/30/2019 10/3/2019	
11774117 11774116	6973 PISMO DR LOT #204 6971 PISMO DR LOT #203					1	10/3/2019 10/3/2019	
11774115 11774122	6965 PISMO DR LOT #202 6995 PISMO DR LOT #209					1	10/3/2019 10/3/2019	
11774121 11774120 11774119	6993 PISMO DR LOT #208 6987 PISMO DR LOT #207 6983 PISMO DR LOT #206					1 1 1	10/3/2019 10/3/2019 10/3/2019	
12357007	4078 ZENAIDA WAY LOT #121 1097 SENEGAL WAY LOT #100					1	10/15/2019 10/15/2019	
12357007 12357007 11774309	1097 SENEGAL WAY LOT #100 1091 SENEGAL WAY LOT #99 3042 MADRID DR LOT #239					1	10/15/2019	
11774308 11774214	3044 MADRID DR LOT #238 3045 MADRID DR LOT #223					1	10/16/2019	
11774213 11774311	3043 MADRID DR LOT #222 3036 MADRID DR LOT #222 3036 MADRID DR LOT #241					1	10/16/2019 10/16/2019	
11774310 11774212	3038 MADRID DR LOT #240 3039 MADRID DR LOT #221					1	10/16/2019 10/16/2019	
11774211 12359005	3035 MADRID DR LOT #220 917 HOGARTH COURT LOT #31					1	10/16/2019 10/28/2019	
12359005 12359005	926 HOGARTH COURT LOT #30 916 HOGARTH COURT LOT #29					1	10/28/2019 10/28/2019	
12357007 12357007	4084 ZENAIDA WAY LOT #120 4090 ZENAIDA WAY LOT #119					1	10/29/2019 10/29/2019	
12357007 12357007	4091 ZENAIDA WAY LOT #113 1085 SENEGAL WAY LOT #98					1	10/29/2019 10/29/2019	
12357007 12357007	1079 SENEGAL WAY LOT #97 1075 SENEGAL WAY LOT #96					1	10/29/2019 10/29/2019	
12359005 12359005	1228 VAN GOGH DRIVE LOT #34 1222 VAN GOGH DRIVE LOT #33					1	10/31/2019 10/31/2019	
12359005 11774515	911 HOGARTH WAY LOT #32 1110 CATALINA WAY LOT #279					1	10/31/2019 10/31/2019	<u> </u>
11774514 11774513	2913 CALYPSO CIR LOT #278 2907 CALYPSO CIR LOT #277					1	10/31/2019 10/31/2019 10/31/2019	
11774512 11774305	2905 CALYPSO CIR LOT #276 3056 MADRID DR LOT #235					1 1	10/31/2019 11/1/2019 11/1/2019	
11774304 11774218 11774217	3058 MADRID DR LOT #234 3059 MADRID DR LOT #227 3057 MADRID DR LOT #226					1	11/1/2019 11/1/2019 11/1/2019	
11774217 11774307 11774306	3057 MADRID DR LOT #226 3050 MADRID DR LOT #237 3052 MADRID DR LOT #236					1	11/1/2019 11/1/2019	
11774216 11774215	3051 MADRID DR LOT #225 3049 MADRID DR LOT #224					1	11/1/2019 11/1/2019	
11774114 11774113	6963 PISMO DR LOT #201 6955 PISMO DR LOT #200					1	11/1/2019 11/1/2019	
11774112 11504016	6953 PISMO DR LOT #199 977 MERRILL COURT LOT #12					1	11/1/2019 11/5/2019	
11504016 11504016	981 MERRILL COURT LOT #11 985 MERRILL COURT LOT #10					1	11/5/2019 11/5/2019	
11504016 12357006	980 MERRILL COURT LOT #9 784 MINDORO COURT LOT #51					1	11/5/2019 11/5/2019	
12357006 12357006	790 MINDORO COURT LOT #50 781 MINDORO COURT LOT #49					1 1	11/5/2019 11/5/2019	
11877002 11771045	346 EAGLE CREEK COURT LOT #7 8912 EL CIELO LN LOT #131					1	11/22/2019 11/22/2019	
12007002 12007002	1329 SENECA CIRCLE LOT #55 1335 SENECA CIRCLE LOT #54					1	12/2/2019 12/2/2019	
12007002 12007002	1341 SENECA CIRCLE LOT #53 1347 SENECA CIRCLE LOT #52					1	12/2/2019 12/2/2019 12/2/2010	
12357007 12357007	4094 ZENAIDA WAY LOT #118 4101 ZENAIDA WAY LOT #115					1	12/3/2019 12/3/2019 12/3/2019	
12357007 11774511 11774510	4095 ZENAIDA WAY LOT #114 3023 MADRID DR LOT #275 2019 MADRID DR LOT #274					1	12/3/2019 12/9/2019 12/9/2019	
11774510 11774502 11774501	3019 MADRID DR LOT #274 3022 MADRID DR LOT #266 3024 MADRID DR LOT #265					1 1 1	12/9/2019 12/9/2019 12/9/2019	
11774501 11774303 11774302	3024 MADRID DR LOT #265 3064 MADRID DR LOT #233 3066 MADRID DR LOT #232					1 1 1	12/9/2019 12/9/2019 12/9/2019	
11774302 11774301 11774221	3006 MADRID DR LOT #232 3070 MADRID DR LOT #231 3069 MADRID DR LOT #230					1	12/9/2019 12/9/2019 12/9/2019	
11774220 11774219	3065 MADRID DR LOT #229 3063 MADRID DR LOT #228					1	12/9/2019	
12359005 12359005	1248 VAN GOGH DRIVE LOT #37 1242 VAN GOGH DRIVE LOT #36			_		1	12/12/2019	
12359005 12359005 3642115	1242 VAN GOGH DRIVE LOT #36 1236 VAN GOGH DRIVE LOT #35 2823 SANTA CLAUS DR				+	1	12/12/2019 12/12/2019 1/23/2019	
12633002 12042227	1171 LOMOND DR LOT #2 3648 ROBLE CT				+ +	1	1/23/2019 1/24/2019	
8533202 12366020	6299 LOG CABIN LN 5218 DA VINCI DR					1	1/24/2019 1/25/2019	
6250029 32358015	1700 BEARFOOT RD 430 FORNI RD 1045 VIEW CIR					1 1 1	1/31/2019 2/1/2019 2/11/2019	

20102019 1 20202019 1 20-0314 A 64 of 85

	P3 Let 2 and 2	
NoneConstrained<	Landow 100 A MORE 1 100 A MORE NUMA 100 A MORE <td< th=""><th></th></td<>	
NoneConstrained<		
MADDMODELADY CONTRACTMODELAD	Image is description is description BROND Description Description Description Description BROND Description Description Description Description BROND Description Description <t< td=""><td></td></t<>	
HeadAssumptionAssumptionStateNote in the sectorNote in the sectorNote in the sectorStateNote in the sectorNote in the sectorNote in the sectorStateNote in the sectorNote in the sectorNote in the sectorStateNote in the sectorNote in the sectorNote in the sectorStateNote in the sectorNote in the sectorNote in the sectorStateNote in the sectorNote		
	Basedit Basedit <t< td=""><td></td></t<>	
NormNo	BOUTT Deskand (FT Image: Source of the sour	
HeadLange <thlange< th="">LangeLangeLa</thlange<>	Basels VID ACAGA AGE Image and the second action of the s	
Sinter Sinter Sinter Sinter Sinter Sinter Sinter Sinter Sinte	THOUSE Int ONES MAR Int ONES MAR 00100 Des Probability Int ONES Int ONES 001000	
NAMENA	Biological Des Discus (All Discussion) Image: Discussion (All Discussion) Image: Discussion (All Discussion) Biological Des Trans (All Discussion) Image: Discussion (All Discussion) Image: Discussion (All Discussion) Biological Des Trans (All Discussion) Image: Discussion (All Discussion) Image: Discussion (All Discussion) Biological Des Trans (All Discussion) Image: Discussion (All Discussion) Image: Discussion (All Discussion) Biological Des Trans (All Discussion) Image: Discussion (All Discussion) Image: Discussion (All Discussion) Biological Des Trans (All Discussion) Image: Discussion (All Discussion) Image: Discussion (All Discussion) Biological Des Trans (All Discussion) Image: Discussion (All Discussion) Image: Discussion (All Discussion) Biological Des Trans (All Discussion) Image: Discussion (All Discussion) Image: Discussion (All Discussion) Biological Des Trans (All Discussion) Image: Discussion (All Discussion) Image: Discussion (All Discussion) Biological Des Trans (All Discussion) Image: Discussion (All Discussion) Image: Discussion (All Discussion) Biological Des Trans (All Discussion)	
NorthNot Performed by a pe	9000708 3000708 1 4000070 900109 9000700 1 600070 900109 9000700 1 600070 900109 9000700 1 600070 900109 9000700 1 600070 900109 9000700 1 600070 900109 90007000 1 600070 900109 90007000 1 600070 900109 9010700700 1 600070 900109 9010700700 1 600070 900109 901007070 1 600070 900109 90007070 1 1 600070 900109 90007070 1 1 700070 900109 90007070 1 1 700070 900109 90007070 1 1 700070 900109 90007070 1 1 700070 900109 90007070 1 1 700070 9001	
BOBPEOPLE NOPEOPLE NOPE	SD:20 Jim MMA, Fr Accord 000000 400 ALANTON 1 400 ALANTON 300113 400 ALANTON 1 400 ALANTON 300111 </td <td></td>	
DescriptionDescriptionDescriptionDescriptionDescriptionResult<	Unser Social And Units Image: Social And Units Image: Social And Units Image: Social And Units Social And Units Social And Units Image: Social And Units Image: Social And Units Social And Units Social And Units Image: Social And Units Image: Social And Units Social And Units Social And Units Image: Social And Units Image: Social And Units Social And Units Social And Units Image: Social And Units Image: Social And Units Social And Units Image: Social And Units Image: Social And Units Image: Social And Units Social And Units Image: Social And Units Image: Social And Units Image: Social And Units Social And Units Image: Social And Units Image: Social And Units Image: Social And Units Social And Units Image: Social And Units Image: Social And Units Image: Social And Units Social And Units Image: Social And Units Image: Social And Units Image: Social And Units Social And Units Image: Social And Units Image: Social And Units Image: Social And Units Social And Units Image: Social And Units Image: Social And	
Second All and Second mean All and Second mean All and Second mean BRUE All and Second mean All and Second mean All and Second mean BRUE All and Second mean All and Second mean All and Second mean BRUE BRUE All and Second mean All and Second mean BRUE BRUE All and Second mean All and Second mean BRUE BRUE All and Second mean All and Second mean BRUE BRUE All and Second mean All and Second mean BRUE BRUE MEAN All and Second mean All and Second mean BRUE BRUE MEAN All and Second mean All and Second mean BRUE BRUE MEAN All and Second mean All and Second mean BRUE BRUE MEAN All and Second mean All and Second mean BRUE BRUE MEAN All and Second mean All and Second mean BRUE BRUE MEAN All and Second mean All and Second mean BRUE BRUE MEAN All and Second mean All and Second mean BRUE MEAN	Bases Additional and a second and and a second and and and and and and and and and	
	Box 01 DD I 000000000000000000000000000000000000	
AB01 MC 02.04.07.07 A A0000 D0000 D0000 A0000 A0000 D0000 D00000 A0000 A0000 D0000 D00000 A0000 A0000 D0000 D000000 A0000 A0000 D0000 D00000000 A0000 A0000 D0000000000 A00000000 A0000 A000000000000000000000000000000000000	Basca Best of the second	
Home Dec Solution of the sector of	120000 200 A WIND 08 4 6 00000 1911000 1912 CONTINUE 08 4 1 000000 1912000 1912 CONTINUE 08 4 1 000000 1912000 1912 CONTINUE 08 4 1 000000 191200 1 1 000000 000000 000000 191200 1 1 0000000 0000000 0000000 191200 1 1 000000000000000000000000000000000000	
MAGENO PARAMANAMEA NAMEMARCEA NAMEA NAMEM	Strong Inc. Construct Add Ob 1 70000 1013000 7118 EQUITA AGE 1 7110000 1013000 7118 EQUITA AGE 1 7710000 1013000 7118 EQUITA AGE 1 820000 301113 511 EQUITA AGE 1 820000 301131 511 EQUITA AGE 1 820000 301131 511 EQUITA AGE 1 820000 11000000 7000000 7000000 1 82000000000000000000000000000000000000	
	338287 100 1 199200 345847 110 100 1 199200 345849 180 100 1 199200 345849 180 100 1 199200 345949 180 100 1 199200 345910 100 1 100000 1 199200 345510 100 100 1 100000 1 100000 345511 100 100 1 100000 1 100000 345511 100 100 1 100000 1 100000 345520 100 1 100000 1 100000 1 100000 345520 100 1 100000 1 100000 1 100000 1 100000 1 100000 1 100000 1 1000000 1 100000 1 1000000 1 1000000 1 1000000 1 1000000	
	417920 Stat MAR ECC CT 1 PT/2009 81790 RESOLUTION OF DECOMPONENT 1 PT/2009 81790 RESOLUTION OF DECOMPONENT 1 PT/2009 1915100 PEAL ON PROJECT 1 PEAL ON PROJECT 1915100 PEAL ON PROJECT 1 RESOLUTION 1915100 PEAL ON PROJECT 1 RESOLUTION 1915101 PEAL PROJECT 1 RESOLUTION 1915101 PEAL PROJECT 1 RESOLUTION 1915101 PEAL PROJECT AND PEAL ON	
Breeder <t< td=""><td>Strip Step Image: Step Image:</td><td></td></t<>	Strip Step Image:	
1 1 1 10000 1 1 10000 1 1 10000 1 1 10000 1 1 10000 1 1 1 1 <td1< td=""> 1 1</td1<>	Testson Testson Testson Testson Testson 180714 600.000 1 600.000 380714 600.000 1 600.000 380714 600.000 1 600.000 380714 600.000 1 600.000 380704 311 600.000 1 600.000 380704 311 600.000 1 600.000 100000 100000 1 600.000 1 600.000 100000 100000 1 600.000 1 600.000 1000000 100000 1 600.000 1 600.000 1000000 1000000 1000000 1 600.000 1 600.000 10000000 10000000 10000000 1 600.000000 1 600.000000 1000000 10000000 100000000 1 600.00000000 1 600.000000000 10000000 1000000000000000000000000000000000000	
30116 URL HUPP OF 1 B0010 30110 URL HUPP OF 1 B0010 30110 URL HUPP OF 1 B0010 B0010 URL HUPP OF 1 B0010 B0010 URL HUPP OF 1 B0010 B0011 URL HUPP OF 1 B0011 B0011 URL HUPP OF 1 B0010 B0012 URL HUPP OF 1 B0010 B0013 URL HUPP OF 1 B0010 B0014 URL HUPP OF 1 B0010	South 1 US116 <	
Stability 11 General way 11 General way 1 Book Stability Color Stability 1 Book 1 Book Stability Color Stability 1 Book 1 Book Ministry Text Mode 1 Book 1 Book Ministry Color Stability 1 Book Book <t< td=""><td>352306 11 BR017 1 BR017 100011 120 CATSTAL, ARD 1 BR017 1100000 120 CATSTAL, ARD 1 BR017 1100000 120 CATSTAL, ARD 1 BR017 1100000 120 CATSTAL, ARD 1 BR027 120100 120 CATSTAL, ARD 1 BR027 120100 CATSTAL, ARD 1 BR027 BR027</td><td></td></t<>	352306 11 BR017 1 BR017 100011 120 CATSTAL, ARD 1 BR017 1100000 120 CATSTAL, ARD 1 BR017 1100000 120 CATSTAL, ARD 1 BR017 1100000 120 CATSTAL, ARD 1 BR027 120100 120 CATSTAL, ARD 1 BR027 120100 CATSTAL, ARD 1 BR027	
H9512 H9512 H9512 H9512 H9512 H9512 H9512 H9512 H9512 H9512 H9512 H95130 H9512 H9512 H9512 H9512 H9512 H95130 H9512 H9512 H9512 H9512 H9512 H9512 H95130 H9512 H951	196022 Head CNYSTAL ARE DR 1 9120315 1106608 1128 MSQ20170 RD 1 9120315 1106608 1128 MSQ20170 RD 1 9120315 123010 1 9120315 1 9120315 123010 1 9120315 1 9120315 123010 11715 11715 9120315 1 9120315 123010 11715 11715 9120315 1 9120315 123011 11715 11715 9120315 1 9120315 12312 1728 SERMA MARK IN 1 1 9220315 12312 12312 123124 1 1 9220315 12313 123145 123144 131444 1 9220315 123145 12314456	
Interest Interest Interest Interest Interest Strong Interest Interest Interest Interest Interest Strong Interest	Integers	
SeriesSeriesSeriesSeriesSeries300000117 TOMANY INIISeries300000117 TOMANY INIISeries30100117 TOMANY INIISeries30100117 TOMANY INIISeries30100117 TOMANY INIISeries30100110 SeriesIISeries30100100 SeriesIISeries3010	333108 304100 1 9190015 1952205 1647 EL LARO DR 1 9202015 381726 1617 EL LARO DR 1 9202015 381726 1718 SANCA DR 1 9202015 381728 1718 SANCA DR 1 9202015 391728 1718 SANCA DR 1 9202015 273407 287 SRRA HOUST TRAL 1 9202015 273407 287 SRRA HOUST TRAL 1 9202015 391728 1718 SANCA DR 1 9202015 391728 1718 SANCA DR 1 9202015 391728 1718 SANCA DR 1 9202015 3918000 1 9202015 1 9202015 3918000 1 9172016 1 9172016 3918000 1807 SUS SUS ASANCAR DR 1 9172016 39180000 SG 1807 SUS SUS ASANCAR DR 1 9172016 391728 1920 SUS SUS ASANCAR DR 1 9172016 3917290 SUS ASANCE DR 1 917	
BB003 S00 ADDR VILLY PD I B2003 BA015 I 10 IDDR VILLY PD I B2003 BA015 IDDR VILLY PD IDDR VILLY PD IDDR VILLY PD IDDR VILLY PD IDDR VILLY PD IDDR VILLY PD IDDR VILLY PD IDDR VILLY PD IDDR VILLY PD IDDR VILLY PD IDDR VILLY PD IDDR VILLY PD IDDR VILLY PD IDDR VILLY PD IDDR VILLY PD IDDR VILLY PD IDDR VILLY PD IDDR VILLY PD IDDR VILLY PD IDDR VILLY PD IDDR VILLY PD IDDR VILLY PD IDDR VILLY PD IDDR VILLY PD IDDR VILLY PD IDDR VILLY PD IDDR VILLY PD IDDR VILLY PD IDDR VILLY PD IDDR VILLY PD IDDR VILLY PD IDDR VILLY PD IDDR VILLY PD IDDR VILLY PD IDDR VILLY PD IDDR VILLY PD	B82003 S80 GARGEN VALLEY RD I 6217017 881703 119 TOMAWAY LN I 1 622019 881703 119 TOMAWAY LN I 1 622019 1933016 120 SORRES HWK LN I 1 622019 1933017 267 SERSE HWK LN I 1 622019 1933017 267 SERSE HWK LN I 1 622019 1933017 267 SERSE HOLES TRAL I 1 622019 1930177 267 SERSE HOLES TRAL I 1 622019 1930204 463 BARNTT RACH PD I 1 972039 1930204 463 BARNTT RACH PD I 1 972039 393050 127 BOREN WAR I 1 972039 393050 127 BOREN WAR I 1 972039 1930204 464 BARNTT RACH PD I 1 972039 1930204 167 BARNAY MR I 1 972039 1930204 984 GREENEW W R I 1 </td <td></td>	
BY203 Int BookA2 /B Int BookA2 /B <td>817203 3181 BOUARAZ DR 1 6223019 917203 1784 SAFWA ST 1 6223019 1034015 4200 SOARBA FLAVIL, NL 1 6223019 271200 221 SUBSKE BOUET TAUL 1 6223019 27120 221 SUBSKE BOUET TAUL 1 6223019 419111 2713 SOUTH VIEW DR 1 6223019 341104 187 HUADAS CIR 1 822019 19000017 422 BENTON WAY 1 922019 3910000 630 ADREY TA ALO 1 9120219 3910000 630 ADREY TA ALO 1 9120219 3910000 500 ADREY TA ALO 1 9120219 39100000 FOR 1 1 9</td> <td></td>	817203 3181 BOUARAZ DR 1 6223019 917203 1784 SAFWA ST 1 6223019 1034015 4200 SOARBA FLAVIL, NL 1 6223019 271200 221 SUBSKE BOUET TAUL 1 6223019 27120 221 SUBSKE BOUET TAUL 1 6223019 419111 2713 SOUTH VIEW DR 1 6223019 341104 187 HUADAS CIR 1 822019 19000017 422 BENTON WAY 1 922019 3910000 630 ADREY TA ALO 1 9120219 3910000 630 ADREY TA ALO 1 9120219 3910000 500 ADREY TA ALO 1 9120219 39100000 FOR 1 1 9	
900405 20020000 1 2002000 200101 20020000 1 2002000 4181111 733 50071 VEV 07 2 1 2002000 4181111 733 50071 VEV 07 2 1 2002000 4181111 733 50071 VEV 07 2 1 3002000 181112 733 50071 VEV 07 2 1 3002000 181112 733 50071 VEV 07 2 1 3002000 181112 733 50070 VEV 07 2 1 3002000 181112 735 50070 VEV 07 2 1 3002000 191070000000000000000000000000000000000	1043015 420 SOARNO HAVICIA 1 6.282019 217372 237 STRAN HOUSE TAUL 1 6.292019 1191101 427 MAREL RIDGE RD 1 6.920019 1191101 721 SOLINE HOLE RIDGE RD 1 6.920019 1190017 442 DENTON WAY 2 1 9102019 11900206 6496 DENTE TRANCH RDD 1 9172019 3195050 550 GRASSY RUN RD 1 9172019 3191265 1293 ROQUOS CIR 1 9172019 3017265 1993 ROQUOS CIR 1 9192019 1202018 1993 ROQUOS CIR 1 9192019 1202019 1993 ROQUOS CIR 1 9192019 1202019 1993 ROQUOS CIR 1 1992019 1202019 1993 ROQUOS CIR 1 1992019 1202019 1993 ROQUOS CIR 1 1992019 1204019 1204019 1 1992019 1204019 1204019 1 1992019 1204019 1 1992019 </td <td></td>	
119107 271 MARA PROD 1 900007 149011 1108 MUN NO PR 1 900007 1000007 442 BUNON NO 1 910007 1000007 10000000000 1 91000000000000000000000000000000000000	1111111 217 MARBLE RIDGE RD 1 6.030019 3411104 17318 SOUTH VEW DR 1 8.95019 3411104 187 HAUDAS CR 1 8.95019 341104 1432 BERTON WALL 1 8.95019 33190530 528 GPASSY RIN PD 1 9.170219 33190530 128 DERON WALL 1 9.170219 33190530 128 SUBCASSY RIN PD 1 9.170219 33190530 128 DERON WALL 1 9.170219 3317265 198 JIROQUORS CR 1 9.170219 1537022 7.183 LITE HAV 80 1 9.170219 1537022 7.183 LITE HAV 80 1 1 9.924019 153702 7.183 LITE HAV 80 1 1 1.924019 153702 7.183 LITE HAV 80 1 1 1.924019 12526012 129 DA VINCID R 1 1.924019 12526012 129 DA VINCID 1 1.924019 1.924019 12526012 291 DA VINCID 1	
3.1154 197 JAADA OR 3 48.000 1000077 44.28 Br(1)WAR OR 1 98.7000 3.1155 110 SALE 1 98.7000 3.1156 110 SALE 1 98.7000 3.1157 110 SALE 1 98.7000 1.100000000000000000000000000000000000	3411104 IBS7 HUDAS CIR 1 98/2015 1090017 442 ERVINO WAY 1 91/20215 10932046 468 BARNETT RANCH RD 1 91/20215 381950 1528 DREN WAY 1 91/20215 381105 1528 DREN WAY 1 91/20216 381105 1528 DREN WAY 1 91/20216 1810 MCOLOS, CIR, DIR 1 91/20216 1 91/20216 1810 MCOLOS, CIR, DIR 1 1 91/20216 1 91/20216 1810 MCOLOS, CIR, DIR 1 1 101/20316 1 101/20316 257435 1958 INGA MEADON TRL 1 1 101/20316 1 101/20316 257435 1958 INGA SER R D 1 1 101/20316 1 101/20316 257435 258 INGA SMORT 1	
Biology Biology Res No Image: Statistic Statis Statis Statis Statistic Statiste Statistic Statistic Statistic	31990500 SSO GRASY RUN RD 1 91772019 3317205 1933 IROQUOS CIR 1 9172019 3417205 1933 IROQUOS CIR 1 91762019 800120 1937 IROQUOS CIR 1 91762019 1222000 3242 GREENVEW DR 1 91762019 1222002 7183 IROQUOS CIR 1 91762019 1222003 3244 GREENVEW DR 1 91762019 2074315 1051 INET HWY 89 1 1 91762019 2074315 1051 INET HWY 89 1 1 91762019 2074315 1051 INET HWY 89 1 1 10762019 2074315 2081 OCUNEY CAUB OR 1 1 10772019 1253005 226 ROCOMMON CT 1 1 10772019 1253005 226 ROCOMMON CT 1 1 10772019 1253005 226 ROCOMON CT 1 1 10772019 1251014 304 BOCUR SPRINGS RD 1 10722019 1261014 304 BOCUR SPRINGS	
381250 1278 00051 M/A 1 917020 3412720 284 00050 G/A 1 917020 1252200 284 00050 G/A 1 917020 1252200 284 00050 G/A 1 917020 1252200 284 00050 G/A 1 917020 125220 284 00050 G/A 1 917020 125220 284 00500 G/A 1 917020 125200 290 0020 F/A 1 1 917020 125121 410 004500 F/A 1 1 9170200	381305 1/28 BOREN WAY 1 9172019 3417205 1931 ROCUNGS CIR 1 9172019 BODB120 1937 SUSQUEHANA OR 1 91792019 12320026 3924 CREENVIEW DR 1 91792019 1237012 7153 STATE HWY 90 1 1 91792019 1237012 7153 STATE HWY 90 1 1 1017019 1237012 7153 STATE HWY 90 1 1 1017019 1237012 5121 DA VINCI DR 1 1 10170219 1437012 2010 ANNEL OR 1 1 1070219 4177015 2010 COUNTRY CLUB DR 1 1 10170219 150103 2010 COUNTRY CLUB DR 1 1 10170219 1202004 3001 FOLD RYPEINGS RD 1 1 10170219 1203010 3001 FOLD RYPEINGS RD 1 1 101702109 7231192 4130 CARLSON CT 1 1 101702109 7231194 304 BEATTY DR 1 1 1 </td <td></td>	
Boots30 197 SSQLEMAA DR 1 919000 1202000 SSL DEFLAMA DR 1 919000 1202011 100 SSQL BEALWADD TL 1 919000 1202012 100 SSQL BEALWADD TL 1 190000 1202013 100 SSQL BEALWADD TL 1 190000 1202013 201 DAWNED DR 1 190000 1202014 201 DAWNED DR 1 190000 1202015 201 DAWNED DR 1 190000 120201 201 DAWNED DR 1 1910000 1201 DAWNED DR 1 1910000 1 1910000 1201 DAWNED DR 1 1910000 1 1910000 1201 DAWNED DR 1 1910000 1 19100000 1201 DAWNED DR 1 1 19100000 1201 DAWNED DR 1 1 19000000 1201 DAWNED DR 1 1 19000000 1201 DAWNED DR 1 1 190000000 1201 DAWNED DR 1 1	8000120 1997 SUSQUERANA DR 1 9192019 12320020 7453 STATE HWY WP 1 9242019 1257022 7153 STATE HWY WP 1 101/2019 1257012 1518 STATE HWY WP 1 101/2019 1258012 5121 DA VINCI DR 1 101/2019 1258012 5121 DA VINCI DR 1 101/2019 1258012 2581 SOLDEN ASPEN DR 1 101/2019 1252005 238 SOLDEN ASPEN DR 1 101/2019 12520012 2501 COUNTRY CLUB DR 1 101/2019 1222103 2601 COUNTRY CLUB DR 1 101/2019 723132 4130 CARLSON CT 1 101/2019 723132 430 CARLSON CT 1 101/20219 723132 430 CARLSON CT 1 102/2039 723132 430 CARLSON CT 1 102/2039 7231404 394 BEATTY DR 1 102/2039 1504036 1733 LAKENLLS DR 1 102/2039 854062 3750 NOTH CATNON RD	
HST022 TSS TATE HWY B Image: Constraint of the Monte Mark With the Mark	1537022 7153 STATE HWY 89 1 1 924/2019 12366012 5121 DA VINCI DR 1 101/2019 12366012 5121 DA VINCI DR 1 101/2019 1472107 5283 GOLDEN ASSLER RD 1 101/2019 1472107 5283 GOLDEN ASPEN DR 1 101/2019 14235005 228 ROSCOMMON CT 1 101/2019 1523503 201 COUNTRY CLUB DR 1 101/2019 16235013 201 COUNTRY CLUB DR 1 101/2019 1703122 4130 CARLSON CT 1 101/2019 7233168 2019 BOGUS POINT CT 1 1 102/2019 1701312 1730 LAKEHLLS DR 1 102/2019 1 102/2019 17012036 1783 LAKEHLLS DR 1 102/2019 1 102/2019 1701226 2960 LAWYER DR 1 102/2019 1 102/2019 1721312 1730 DEADWOOR OT 1 102/2019 1 102/2019 17012273 3169 ROSEBUD 1	
1380012 512 DA WINC DR 1 1003019 4472107 Sais 00,000 A RAPIO 1 1004019 4472107 Sais 00,000 A RAPIO 1 1004019 185190 2475 WARSON RAPIO 1 1014219 4252102 2517 SWARSON RAPIC 1 1015219 1252001 2507 FOR SPIRES PD 1 1015219 1252017 1300 SUBJAR ALT 1 1015219 1252018 2507 FOR SPIRES PD 1 1015219 1252019 1 1015219 1 1015219 1252014 350 FOR SPIRES PD 1 1015219 1 125214 350 FOR SPIRES PD 1 1015219 1 125141 350 FOR SPIRES PD 1 1522219 1 1522219 130102018 750 KOTH ALAVINA BA 1 1522219 1 15262219 1411222 350 KOTH ALAVINA BA 1 15262219 1 15262219 12512078 1528 KOTH ALAVINA BA 1 15262219 1 <td>1288012 5121 DA VINCU DR 1 103/2019 4472107 5283 GOLDEN ASSER RD 1 100/2019 4172107 5283 GOLDEN ASSER ND 1 101/2019 8515103 2911 SWANSBOR OR 1 101/2019 825103 2911 SWANSBOR OR 1 101/2019 18225013 2911 COUNTRY CLUB DR 1 101/52019 10230001 3500 FOUR SPRINGS RD 1 101/52019 17013122 4130 CARLSON CT 1 102/12019 77233124 320 CARLSON CT 1 102/12019 12041104 3304 BEATTY DR 1 102/22019 12041104 3304 BEATTY DR 1 102/22019 1204104 3304 DEATTY OR 1 102/22019 4551022 3500 AUVFR DR 1 102/22019 6551022 3000 AUVFR DR 1 102/22019 7271312 1730 DEADWOOD CT 1 111/22019 7271312 1730 DEADWOOD CT 1 111/122019 1707 Shin Ranch Radd <td< td=""><td></td></td<></td>	1288012 5121 DA VINCU DR 1 103/2019 4472107 5283 GOLDEN ASSER RD 1 100/2019 4172107 5283 GOLDEN ASSER ND 1 101/2019 8515103 2911 SWANSBOR OR 1 101/2019 825103 2911 SWANSBOR OR 1 101/2019 18225013 2911 COUNTRY CLUB DR 1 101/52019 10230001 3500 FOUR SPRINGS RD 1 101/52019 17013122 4130 CARLSON CT 1 102/12019 77233124 320 CARLSON CT 1 102/12019 12041104 3304 BEATTY DR 1 102/22019 12041104 3304 BEATTY DR 1 102/22019 1204104 3304 DEATTY OR 1 102/22019 4551022 3500 AUVFR DR 1 102/22019 6551022 3000 AUVFR DR 1 102/22019 7271312 1730 DEADWOOD CT 1 111/22019 7271312 1730 DEADWOOD CT 1 111/122019 1707 Shin Ranch Radd <td< td=""><td></td></td<>	
1 1 10102019 855100 2015 SMASSOR PD 1 10102019 4253101 2015 COUNTY COURD PD 1 10102019 17701322 1100 COUNTY COURD PD 1 10102019 17701322 1100 COUNTY COURD PD 1 10102019 1770132 1100 COUNTY COURD PD 1 10102019 1781142 2015 COUNTY COURD PD 1 10102019 1781142 2015 COUNTY COUNTY PD 1 10102019 1891142 1010 COUNTY COUNTY PD 1 10102019 1891142 1010 COUNTY PD 1 10102019 1891142 1010 COUNTY PD 1 10102019 1891142 1010 COUNTY PD 1 10102019 1991143 1100 COUNTY PD 1 101	1235005 228 ROSCOMMONICT 1 101/102/19 8525103 201 COUNTRY CLUB DR 1 101/302/19 1023001 300 FOLUS SPRINGS RD 1 101/302/19 1703122 4130 CARLSON CT 1 101/202/19 1723182 4130 CARLSON CT 1 102/2019 1723182 4130 CARLSON CT 1 102/2019 12041104 304 BEATY DR 1 102/2019 11002306 1783 LAKEHILLS DR 1 102/2019 1100242 3160 NORTH CANTON RD 1 102/2019 454142 3760 NORTH CANTON RD 1 102/2019 456142 3760 NORTH CANTON RD 1 102/2019 45773 318 ROSEND 1 102/2019 17017257 319 ROSEND 1 116/2019 33162018 7076 Shim Ranch Road 1 111/82/019 1045033 130 COUNS DRC T 1 111/82/019 13244015 601 THALASSA CT 1 111/82/019 1325200 KCT 1	
BS100 207 COUNTRY CUILD B I 11942019 1020001 200 COUNTRY SINGLAGE I 10192019 122010 201 COUNTRY SINGLAGE I 10192019 122010 201 COUNTRY SINGLAGE I 10192019 122010 2018 COUNTRY SINGLAGE I 1022019 1320114 304 BEATY DR I 1022019 1400125 173 LAREHILS DR I 1022019 1500126 2019 COUNTRY SINGLAGE I 1022019 150121 170 DEAMYORD I 1022019 1717232 170 DEAMYORD I I 1022019 1717237 170 DEAMYORD I I 10202019 1717277 151 ROSEBUO I I 11592019 1319218 170 DEAMYORD CT I I 11592019 132019 110 DINALASCT I I 11592019 132019 110 DINALASCT I I 11592019 132019 110 DINALASCT I I	8515103 2971 SWANSBORD RD 1 110142019 1023001 3500 FOUR SPRINGS RD 1 10152019 17013122 4130 CARLSON CT 1 10121019 1233108 2019 BOCUS POINT OT 1 101212019 1233108 2019 BOCUS POINT OT 1 102212019 12041104 3304 BEATTY DR 1 10222019 110023036 1783 LAKEHILLS DR 1 10222019 145552 2990 DATH CANYON RD 1 10242019 4871005 3102 SQUIRREL HOLLOW 1 10242019 9871582 2990 LAWYER DR 1 10242019 1701277 516 POSEBUD 1 110242019 701727 178 POSEBUD 1 11122019 30160018 1009 US ONE CT 1 11122019 1045019 1009 US ONE CT 1 11122019 10422019 1 11122019 1 11122019 10422019 1322 LOWER NR CT 1 1 11220219 10424015	
In S20001 3500 FOUR SPRINGS BD I 1 1075321 T73318 2019 BOOUS POINT CT I 1 10727019 T73318 2019 BOOUS POINT CT I 1 10727019 173116 1731 LIACHIN DR I 1 10727019 173116 1731 LIACHIN DR I 1 10727019 173116 1731 LIACHIN DR I 1 10727019 173112 1700 LIACHON DR I 1 10727019 171132 1700 LIACHONO CT I I 10707019 171132 1700 LIACHONO CT I I 10707019 171132 1700 LIACHONO CT I I 10707019 1701723 1700 RACHONO CT I I 1160019 1701724 1700 RACHONO CT I I 1160019 1701725 1700 RACHINE I I 1160019 1701726 1700 RACHINE I I 1160019 1701727 1700 RACHINE	10230001 3500 FOUR SPRINGS RD 1 110152019 703122 4130 CARLSON CT 1 10212019 7233108 2019 BOGUS POINT CT 1 10212019 12041104 3304 BEATTY DR 1 10222019 11002036 1783 LAKEHILLS DR 1 10222019 1487005 3102 SQUIRREL HOLLOW 1 10242019 4871005 3102 SQUIRREL HOLLOW 1 10242019 7711312 1730 DEADWOOD CT 1 10242019 7711312 1730 DEADWOOD CT 1 110242019 7711312 1730 DEADWOOD CT 1 110242019 7711312 1730 DEADWOOD CT 1 11126219 33162018 7076 Shm Ranch Rad 1 11126219 33162018 100940 SOR CT 1 11126219 104503 110 OPUS ONE CT 1 11126219 13234005 286 HIGHLANDS DR 1 111262019 14262019 1331 BIG OAK CT 1 11222019 15242005 1198 BIG O	
P233106 2019 BOGUS POINT OT Image: Constraint of the second seco	T233108 2019 BOGUS POINT CT Interval 1 102/12/01 11004104 3304 BEATTY DR Interval 1 102/22/01 11002036 1783 LAKEHILLS DR Interval 1 102/22/01 14671065 3102 SQUIRREL HOLLOW Interval 1 102/22/01 4671005 3102 SQUIRREL HOLLOW Interval 1 102/22/01 7211312 1730 DEADWOOD OT Interval 1 102/22/01 701727 519 ROSERUD Interval 1 112/22/01 3162018 7076 Shim Ranch Rad Interval 1 112/2019 33162018 7076 Shim Ranch Rad Interval 1 112/2019 3324005 2286 HIGHLANDS DR Interval 1 112/2019 3224005 238 HIGHLANDS CT Interval 1 112/2019 12424015 601 THALASS CT Interval 1 112/2019 3337125 543 COCHISE CT Interval 1 112/2019 3337125 543 COCHISE CIT Interval<	
BS4642 3720 NORTH CANYON RD 1 109242019 4871062 3108 SOLBREL HOLLOW 1 109242019 8971502 2850 LAWYER DR 1 109242019 707127 3101 ROSBRUGO CT 1 119242019 707127 3101 ROSBRUGO CT 1 119242019 3101001 1010 Name 1 119242019 3201001 1010 Name 1 11924019 3210011 1010 Name 1 11924019 3224005 1281 LOWER AR 1 11924019 19822016 101 THALASSA CT 1 11922019 4881012 3137 BG GAK CT 1 11922019 4881012 3127 BCGMSE GR 1 11922019 4881012 3127 BCGMSE GR 1 11922019 3128 CMAREN DR 1 11922019 1 3128 CMAREN DR 1 11922019 1 3128 CMAREN DR 1 11922019 1 3128 CMAREN DR 1 11922019 1 <tr< td=""><td>8554042 3750 NORTH CANYON RD 1 10242019 4871005 3102 SQUIRREL HOLLOW 1 10242019 8571502 2950 LAWYER DR 1 10242019 7011257 3519 ROSEUID 1 110242019 33162018 7076 Shirn Rarch Road 1 1118/2019 33162018 100 OPUS ONE CT 1 1118/2019 333162018 101 OPUS ONE CT 1 1118/2019 3234305 2386 HIGHLANDS DR 1 1118/2019 1062039 1332 LOWER LAKE CT 1 1118/2019 11242015 601 THALASS ACT 1 1112/2019 4681012 3137 BIG OAK CT 1 1112/2019 4681012 3137 BIG OAK CT 1 1112/22019 3337206 3217 BIG OAK CT 1 1112/22019 34317308 3217 BIG OAK CT 1 1112/22019 34317308 3217 BIG OAK CT 1 112/22019 9015103 4228 LORRAIN ST EET 1 112/22019 9015104 42</td><td></td></tr<>	8554042 3750 NORTH CANYON RD 1 10242019 4871005 3102 SQUIRREL HOLLOW 1 10242019 8571502 2950 LAWYER DR 1 10242019 7011257 3519 ROSEUID 1 110242019 33162018 7076 Shirn Rarch Road 1 1118/2019 33162018 100 OPUS ONE CT 1 1118/2019 333162018 101 OPUS ONE CT 1 1118/2019 3234305 2386 HIGHLANDS DR 1 1118/2019 1062039 1332 LOWER LAKE CT 1 1118/2019 11242015 601 THALASS ACT 1 1112/2019 4681012 3137 BIG OAK CT 1 1112/2019 4681012 3137 BIG OAK CT 1 1112/22019 3337206 3217 BIG OAK CT 1 1112/22019 34317308 3217 BIG OAK CT 1 1112/22019 34317308 3217 BIG OAK CT 1 112/22019 9015103 4228 LORRAIN ST EET 1 112/22019 9015104 42	
B871502 289 LAWYER DR I 1 10922019 7017257 139 ROSERUO I 11932019 10932019 7017257 319 ROSERUO I 11142019 11932019 7017257 319 ROSERUO I 11142019 11142019 1005103 110 OPUS ONE CT I 11142019 11142019 12842013 100 PTMLASSA CT I 111722019 I11722019 18827060 119 EUKORE CT I 111722019 I11722019 8837080 I I11722019 I11722019 I11722019 8837080 I I11722019 I11722019 I11722019 8837080 I I11722019 I11722019 I11722019 8837080 I I1222019 I11722019 I11722019 8837080 I I1222019 I11722019 I11722019 911503 420 LORAN ST I I1222019 I11722019 911503 420 LORAN ST I I1222019 I11722019	8571502 2950 LAWYER DR 1 102252019 77017257 3619 ROSEUD 1 110202019 33162018 7078 Shinn Ranch Rad 1 11162019 324305 2386 HiGHLANDS DR 1 11162019 324305 2386 HiGHLANDS DR 1 11162019 1062309 1332 LOWER LAKE CT 1 111722019 11242015 601 THALASS ACT 1 111722019 4681012 3137 BIG OAK CT 1 111722019 4681012 3137 BIG OAK CT 1 111222019 333728 543 COCHISE CIR 1 111222019 3317208 3217 BOEING RD 1 11222019 9015103 4228 LORRAIN ST REET 1 1 1222019 9015104 428 LORRAIN STREET 1 1 1222019	
707257 S19 ROSEBUD 1 1152019 3316201 7078 Shin Rank Rada 1 1152039 10451031 110 OPUS ONE CT 1 1162039 1052303 1286 HORE LANSS DR 1 11162019 1052303 1286 HORE LANS CT 1 111752019 1052303 1308 HORE CARC CT 1 111722019 827465 3128 HORE CARC CT 1 111722019 481012 3137 HORE CARC CT 1 1 11722019 3817 COMBE CONC 1 1 11722019 3817 COMBE CONC 1 1 11722019 3817 COMBE CONC 1 1 12722019 3817 COMBE CONC 1 1 12722019 3915 13 4231 COMBEN DR 1 1 12722019 1233002 380 COMERAIN STREET 1 1 1272019 1233002 380 COMENNE ND 1 1 1272019 1233002 380 COMENNE ND 1 1 1272019	7017257 3518 ROSEBUD 1 11,8/2019 33162018 7078 Shim Ranch Road 1 11,8/2019 10451031 110 PEUS ONE CT 1 11,8/2019 333208 2286 HIGHLANDS DR 1 11,8/2019 10652039 1325 LOWER LAKE CT 1 11,8/2019 10652039 1325 LOWER LAKE CT 1 11,1/2/2019 12424015 601 THALASSA CT 1 11,1/2/2019 4857405 3192 BUCKEYE CT 1 11,1/2/2019 4851012 3137 BIG OAK CT 1 11,1/2/2019 333725 543 COCHISE CIR 1 11,1/2/2019 3317308 3217 BOEING RD 1 11,1/2/2019 3317308 3217 BOEING RD 1 11,2/2019 9015103 4233 LORRAIN ST REET 1 1 12/20201 9015104 4283 LORRAIN ST REET 1 1 12/20201 112230023 5005 DA VINCI DR 1 1 12/20201 12420020 5005 DA VINCI DR 1 1	
International International International International 1045103 100 FPUS ONE CT 1 11.60219 1052030 125 LOWER LARGE CT 1 11.60219 1052030 125 LOWER LARGE CT 1 11.712019 1052030 132 BUCKPYE CT 1 11.722019 1052031 137 BUCKPYE CT 1 11.722019 1053172 133 FILS DAK CT 1 11.722019 1053172 1 11.722019 1 1053172 1 11.722019 1 1053172 1 1 11.722019 1053172 1 1 11.722019 1053173 1 1 11.722019 1053174 4281 DRRIN STREPT 1 1 11.7262019 10532030 5050 A VINCI DR 1 11.7262019 1 10332030 5050 A VINCI DR 1 1.7292019 1 10332030 5050 A VINCI DR 1 1.7292019 1 10332030	10451031 110 OPUS DNE CT 1 111/8/2019 12324305 2384 MGHLANDS DR 1 111/8/2019 10620309 1325 LOWER LAKE CT 1 111/8/2019 12424015 601 THALASSA CT 1 111/8/2019 12424015 601 THALASSA CT 1 11/8/2019 4657465 3192 BUCKEYE CT 1 11/2/2019 4681012 3137 BIG AAK CT 1 11/2/2019 4851012 3137 BIG CAK CT 1 11/2/2019 8337306 3217 BOEING RD 1 11/2/2019 8317308 3217 BOEING RD 1 11/2/2019 9015103 4228 LORRAIN ST 1 1 12/2/2019 9015104 4283 LORRAIN STREET 1 1 12/2/2019 1233023 5005 DA VINCI DR 1 1 12/2/2019 1242007 4050 BLACKHAWK KN 1 1 12/2/2019 12420070 4050 BLACKHAWK KN 1 1 12/2/2019 10202007 1110 LON ELWAMN RD	
1052309 1232 LOWER LAKE GT 1 11/17/2016 11242405 01714LASSA GT 1 11/27/2016 8527405 3192 BUCKEYE GT 1 11/27/2016 34817305 543 COCHISE CIR 1 11/22/2016 3837125 543 COCHISE CIR 1 11/22/2016 3837135 543 COCHISE CIR 1 11/22/2016 7041015 3216 CHASEN DR 1 11/22/2016 9015104 4282 LORRAIN ST 1 12/22/016 9015104 4282 LORRAIN STREET 1 1 12/22/016 1232002 3400 GREENVEW DR 1 1 12/22/016 1242007 1111 CLD VELMANN ND 1 1 12/22/016 1242007 <t< td=""><td>10623039 1325 LOWER LAKE CT 1 111/12/2019 12424015 601 TMALASSA CT 1 11/12/2019 8527405 3132 BLOCKEYE CT 1 11/12/2019 4681012 3137 BLG CAK CT 1 11/12/2019 3337125 543 COCHISE CIR 1 11/12/2019 3337125 543 COCHISE CIR 1 11/12/2019 8317308 3217 BOEING RD 1 11/12/2019 9317105 3212 CHASEN DR 1 11/12/2019 9015103 4228 LORRAIN STREET 1 1 12/2/2019 9015104 4283 LORRAIN STREET 1 1 12/2/2019 1230023 5005 DA VINCI DR 1 1 12/2/2019 1230020 380 GREENVIEW DR 1 1 12/2/2019 1720071 4050 BLACKHAWK LN 1 1 12/2/2019 1720071 4050 BLACKHAWK KN 1 1 12/2/2019 16140107 5611 HOLLOW LMAIN RD 1 1 12/2/2/2019 16140107<!--</td--><td></td></td></t<>	10623039 1325 LOWER LAKE CT 1 111/12/2019 12424015 601 TMALASSA CT 1 11/12/2019 8527405 3132 BLOCKEYE CT 1 11/12/2019 4681012 3137 BLG CAK CT 1 11/12/2019 3337125 543 COCHISE CIR 1 11/12/2019 3337125 543 COCHISE CIR 1 11/12/2019 8317308 3217 BOEING RD 1 11/12/2019 9317105 3212 CHASEN DR 1 11/12/2019 9015103 4228 LORRAIN STREET 1 1 12/2/2019 9015104 4283 LORRAIN STREET 1 1 12/2/2019 1230023 5005 DA VINCI DR 1 1 12/2/2019 1230020 380 GREENVIEW DR 1 1 12/2/2019 1720071 4050 BLACKHAWK LN 1 1 12/2/2019 1720071 4050 BLACKHAWK KN 1 1 12/2/2019 16140107 5611 HOLLOW LMAIN RD 1 1 12/2/2/2019 16140107 </td <td></td>	
BS27405 3192 BUCKEYE CT Image: Constraint of the second s	8527405 3192 BUCKEYE CT 1 11222019 4681012 3137 BIG OAK CT 1 111222019 3337125 543 COCHIBE CIR 1 111222019 8317308 3217 DEEING RD 1 111222019 9317308 3217 DEEING RD 1 11222019 9015103 3212 CHASEN DR 1 1222019 9015104 4281 DRRAIN ST 1 1222019 9015104 4281 DRRAIN STREET 1 1 1222019 12330023 5005 DA VINCI DR 1 12262019 1 12262019 12230023 5005 DA VINCI DR 1 12262019 1 12262019 12320023 5005 DA VINCI DR 1 12262019 1 12262019 12420071 4050 BLACKHAWK LN 1 1292019 12020071 1010 D. NEUMAN RD 1 1292019 1 1292019 12020206 511 HOLLOW LM 1 1292019 1 1292019 1 1292019 1 1292	
332725 543 COCHISE CIR 1 11222019 931736 3273 COENIG RD 1 11222019 9015103 4281 CORRAIN STRET 1 1222019 9015104 4281 CORRAIN STRET 1 1222019 12230022 506 AVINCI DR 1 12262019 12230022 506 AVINCI DR 1 12262019 1223002 3840 GREENVIEW DR 1 12292019 1223002 3840 GREENVIEW DR 1 12292019 12020507 1111 DLD NEUMANN RD 1 121702019 6140167 2611 HOLLOW LN 1 121702019 6420071 1111 DLD NEUMANN RD 1 121702019 6420071 2111 LASA ANGE R 1 121702019 1242009 2241 CAPETANOS DR 1 121702019 1242409 241 CAPETANOS DR 1 12182019 1311 TEASA MORS DR 1 172312019 1 1424209 2140 CAPETANOS DR 1 17312019 151103 141642019	333725 943 COCHISE CIR 1 112/22/019 831736 3217 DEKING RD 1 11/26/2019 7041015 3218 CHASEN DR 1 11/26/2019 9015103 4281 LORANIN ST 1 1 12/22/019 9015104 4281 LORANIN ST 1 1 12/22/019 10015104 4281 LORANIN ST 1 1 12/22/019 1230023 5005 DA VINCI DR 1 1 12/26/019 12320023 5005 DA VINCI DR 1 1 12/26/019 7820071 4050 BLACKHAWK LN 1 1 12/26/019 7820071 10D. NEUMANN RD 1 1 12/26/019 410107 5611 HOLLOW LM 1 1 12/12/2019 4272012 4647 JENKINSON CIR 1 1 12/12/2019 4262036 3121 TEXAS HILL RD 1 1 12/12/2019 12/26009 241 CAPETAMOS DR 1 1 12/12/2019 12/26009 241 CAPETAMOS DR 1 <t< td=""><td></td></t<>	
B317308 3217 BOEINO RD 1 11/28/2019 9015103 3216 CHASEN DR 1 12/22019 9015104 4283 LORRAIN STREET 1 12/2019 1233023 5005 DA VINCI DR 1 12/2019 12230023 5005 DA VINCI DR 1 12/20219 12230023 5005 DA VINCI DR 1 12/20219 12230023 5005 DA VINCI DR 1 12/20219 12230024 4605 REENVIEW DR 1 12/20219 12025007 1110 DA ELMANN RD 1 12/20219 12025007 1111 OLD NELMANN RD 1 12/10/2019 4472012 4447 JENKINSON CIR 1 1 12/10/2019 12046001 219 VIN FIORI 1 1 12/10/2019 12046001 219 VIN FIORI 1 1 12/10/2019 12046011 219 VIN FIORI 1 1 12/10/2019 12042002 241 CAPETANING DR 1 1 12/10/2019 12042003 241 CAPETANING DR 1 </td <td>8317308 3217 EDELING RD 1 11/28/2019 7041015 3216 CHASEN DR 1 12/2/2019 9015103 4228 LORRAIN STREET 1 12/2/2019 9015104 4228 LORRAIN STREET 1 12/2/2019 1233023 5005 DA VINCI DR 1 12/2/2019 12230023 5005 DA VINCI DR 1 12/2/2019 12320202 5006 DA CHEW V DR 1 12/2/2019 1202002 5006 DEA VINCI DR 1 12/2/2019 1202020 5006 DEA VINCI DR 1 12/2/2019 1202020 5006 DEA VINCI DR 1 12/2/2019 1202020 5006 DEA VINCI DR 1 12/2/2019 160269071 4050 BLACKHWIK LN 1 1 12/2/2019 161067 5611 HOLLOW LN 1 1 12/2/2019 44272012 4647 JENKINSON CIR 1 1 12/2/2019 16000508 3121 TEAS HILL RD 1 1 12/2/2019 1242/2009 244 CAPETANICS DR 1</td> <td></td>	8317308 3217 EDELING RD 1 11/28/2019 7041015 3216 CHASEN DR 1 12/2/2019 9015103 4228 LORRAIN STREET 1 12/2/2019 9015104 4228 LORRAIN STREET 1 12/2/2019 1233023 5005 DA VINCI DR 1 12/2/2019 12230023 5005 DA VINCI DR 1 12/2/2019 12320202 5006 DA CHEW V DR 1 12/2/2019 1202002 5006 DEA VINCI DR 1 12/2/2019 1202020 5006 DEA VINCI DR 1 12/2/2019 1202020 5006 DEA VINCI DR 1 12/2/2019 1202020 5006 DEA VINCI DR 1 12/2/2019 160269071 4050 BLACKHWIK LN 1 1 12/2/2019 161067 5611 HOLLOW LN 1 1 12/2/2019 44272012 4647 JENKINSON CIR 1 1 12/2/2019 16000508 3121 TEAS HILL RD 1 1 12/2/2019 1242/2009 244 CAPETANICS DR 1	
9015104 4285 LORRAIN STREET Image: Constraint of the state of the	9015104 4285 LORRAIN STREET 1 12/2/0219 12330023 5005 DA VINCI DR 1 12/2/0219 12330023 5005 DA VINCI DR 1 12/2/0219 12320022 3404 GREENVIEW DR 1 12/2/0219 7820071 4069 BLACKHAWK LN 1 12/2/0219 7820071 10.DI NEUMANN RD 1 12/2/0219 6140107 5611 HOLLOW LN 1 12/1/2/2019 9620208 3121 TEXAS HILL RD 1 12/1/2/2019 9620209 3121 TEXAS HILL RD 1 12/1/2/2019 12464009 2441 CAPETANIOS DR 1 12/1/2/2019 12462019 2441 CAPETANIOS DR 1 12/2/2/19/2019 1610131 8581 ALICE LN 1 1 12/2/2/19/2019 3419213 2120 LOST LN 1 1 3/3/2/2019	
1223902 3440 GREENVEW DR 1 129/2019 7820071 4650 BLACKHAWK LN 1 129/2019 10205007 1111 OLD NEUMANN RD 1 129/2019 6140107 5611 HOLLOW IN 1 121/20216 6140107 5611 HOLLOW IN 1 121/20216 6140107 5611 HOLLOW IN 1 121/20216 6427021 4647 ZURKINSON CIR 1 121/20219 9602038 3121 TEXAS HILL RD 1 121/92019 12424009 2841 CAPETANIOS DR 1 121/92019 12424003 2841 CAPETANIOS DR 1 123/92019 3419213 2120 LOST LN 1 172/92019 3419213 2120 LOST LN 1 1/3/32019 811084 2739 HAY RANCH RD 1 1 1/1/22019 10550501 1056 LASIERA DR 1 1 1/1/22019 10150501 1621 MAIX CT 1 1 1/1/42019 101505031 1970 Gadorado TI 1 1 1/1/42019 <td>12322002 3840 GREEWIEW DR 1 120/2019 7820071 4050 BLACKHAWK LN 1 12/92019 10205007 111 10 LN EUMANN RD 1 12/92019 8140107 5611 HOLLOW LN 1 12/92019 9402024 4647 JENKINSON CIR 1 12/92019 9602098 3121 TEXAS HILL RD 1 12/12/2019 12060011 2791 VIA FIORI 1 12/12/2019 12424009 2841 CAPETANIOS DR 1 12/31/2019 1610131 8581 ALICE LN 1 1/22/32019 3419213 2120 LOST LN 1 3/322019</td> <td></td>	12322002 3840 GREEWIEW DR 1 120/2019 7820071 4050 BLACKHAWK LN 1 12/92019 10205007 111 10 LN EUMANN RD 1 12/92019 8140107 5611 HOLLOW LN 1 12/92019 9402024 4647 JENKINSON CIR 1 12/92019 9602098 3121 TEXAS HILL RD 1 12/12/2019 12060011 2791 VIA FIORI 1 12/12/2019 12424009 2841 CAPETANIOS DR 1 12/31/2019 1610131 8581 ALICE LN 1 1/22/32019 3419213 2120 LOST LN 1 3/322019	
1110 LD NEUMANN RD 1 12102019 6140107 5611 HOLLOW LN 1 12112019 4272012 4647 JENKINSON CIR 1 12112019 9602083 3121 TEXAS HILL RD 1 12112019 12060011 2791 VIA FIORI 1 121182019 1202002 2641 CAPETANIOS DR 1 122132019 1610131 8811 ALICE LN 1 12242019 3419213 1221 LOST LN 1 12242019 6246010 3495 MOSSWOOD RD 1 13132019 6246010 3495 MOSSWOOD RD 1 11/22219 11159861 1085 LASIERA DR 1 11/22019 111598051 1085 LASIERA DR 1 11/122019 111058051 1055 LASIERA DR 1 11/142019 111058051 1055 LASIERA DR 1 11/142019 111058051 1055 LASIERA DR 1 11/142019 111058050 1621 ENCINA CT 1 11/142019 111050000 DR 1 1 11/	10205007 1111 OLD NEUMANN RD 1 12/12/2019 6140107 5611 HOLLOW LN 1 12/12/2019 4272012 4647 JENKINSON CIR 1 12/12/2019 9602098 3121 TEXAS HILL RD 1 12/12/2019 12060011 2791 VIA FIORI 1 12/12/2019 12060012 2791 VIA FIORI 1 12/12/2019 12424009 2841 CAPETANIOS DR 1 12/3/2019 1610131 5851 ALICE LN 1 1 12/3/2019 3419213 Z120 LOST LN 1 3/13/2019 1 3/13/2019	
4272012 4467 JENKINSON CIR 1 1217/2019 960208 3121 TEXAS HILL RD 1 1218/2019 12060011 2791 VIA FIORI 1 1218/2019 1202002 2641 CAPETANIOS DR 1 1218/2019 1610131 8581 ALICE LN 1 1223/2019 349203 2641 CAPETANIOS DR 1 1723/2019 1610131 8581 ALICE LN 1 1723/2019 3492013 1221 LOST LN 1 173/2019 1810131 3492 MOSSWOOD RD 1 173/2019 1981034 2784 PAY RANCH RD 1 173/2019 10150507 1622 HICINA KOT 1 11/1/2019 10150507 1622 HICINA KOT 1 11/1/2019 10150508 1621 ENCINA COT 1 11/1/2019 10150509 1621 ENCINA COT 1 11/1/2019 10150509 1521 ENCINA COT 1 11/1/2019 1015017 5251 MILLWOOD DR 1 11/1/2019 1150507 11 1	4272012 4647 JENKINSON CIR 1 12/17/2019 9602096 3121 TEXAS HILL RD 1 12/18/2019 12060011 2781 VIA FIORI 1 12/18/2019 12424009 2841 CAPET ANIOS DR 1 12/18/2019 1610131 8581 ALICE LN 1 1/12/18/2019 3419213 2120 LOST LN 1 3/13/2019	
1200011 279 VA FDRI 1 121/90/19 1242400 2841 CAPETANIOS DR 1 123/2019 1610131 8851 ALCE LN 1 123/2019 3419213 1221 LOST LN 1 123/2019 6246010 3495 MOSSWOOD RD 1 17/3/2019 1811044 278 HAY RANCH RD 1 17/3/2019 1911058051 1065 LA SIEBRA DR 1 11/2219 191058051 1065 LA SIEBRA DR 1 11/1/2219 191058051 1065 LA SIEBRA DR 1 11/1/2219 191058051 1025 MAJAR CT 1 11/1/2219 191058050 1621 ENCINA CT 1 11/1/2219 1810144 278 MAJAR CT 1 11/1/2219 1830115 3429 MAJAR CT 1 11/1/2219 1830115 3429 MAJAR CT 1 11/1/22019 1830105 225/031 1970 Gadorado Til 1 11/1/22019 18430060 2341 MAJAR CT 1 11/1/22019 1 1970 Gador	12060011 2791 VIA FIORI 1 12/19/2019 12424009 2841 CAPETANIOS DR 1 12/37/2019 1610131 8581 ALICE LN 1 1/28/2019 3419213 2120 LOST LN 1 3/13/2019	
1610131 8581 ALICE IN 1 1728/2019 3419213 2120 LOST LN 1 313/2019 6246010 3495 MOSSWOOD RD 1 731/2019 1081104 2738 HAY RANCH RD 1 17/31/2019 10159061 1065 LA SIEBRA DR 1 11/1/2019 10159051 1065 LA SIEBRA DR 1 11/1/2019 10159051 1065 LA SIEBRA DR 1 11/1/2019 10159051 1621 ENCIAN CT 1 11/1/2019 10150509 1621 ENCIAN CT 1 11/1/2019 830115 3429 MAJAR CT 1 11/1/2019 8470040 1 11/1/2019 1 9255031 1970 Galorado Til 1 11/252019 4177462 5435 BLUE MOUNTAIN DR 1 11/252019 4179365 2531 MILLWOOD DR 1 11/252019 8423005 324 WASATCH RD 1 11/252019 8423005 324 WASATCH RD 1 11/252019 11505107 2201 DEEK VALLEY RD	1610131 8581 ALICE LN 1 1/28/2019 3419213 2120 LOST LN 1 3/13/2019	
624010 3495 MOSSWOOD RD 1 773/2019 191104 2738 HAY RANCH RD 1 1/3/2019 11059051 1065 LA SIERA DR 1 1/1/2019 11059051 1065 LA SIERA DR 1 1/1/2019 11059051 1065 LA SIERA DR 1 1/1/2019 11055009 1621 ENCINA CT 1 1/1/2019 11055009 1621 ENCINA CT 1 1/1/2019 11055010 1270 Galorado Til 1 1/1/2019 1205021 1270 Galorado Til 1 1/1/2019 1205020 1270 Galorado Til 1 1/1/2019 12050210 2551 MILLWOOD DR 1 1/1/25019 14179402 5435 BLUE MOUNTAIN DR 1 1/1/25019 1205020 323 VASATCH RD 1 1/1/25019 11505107 2201 DER VALLEY RD 1 1/1/25019 12150040 1 1/1/25019 1 1/1/25019 12015002 3630 ARX DR 1 1/1/25019 1 1205019 </td <td></td> <td></td>		
11059051 1065 LA SIERA DR 1 1/11/2019 1056057 452 WHISTUNG WIND WY 1 1/14/2019 11055209 1621 ENCINA CT 1 1/14/2019 10515 3429 MAJAR CT 1 1/14/2019 10505209 1507 Galdzado TI 1 1/14/2019 1055201 1970 Galdzado TI 1 1/14/2019 105705 1970 Galdzado TI 1 1/15/2019 11113 2709 SHEIDOAN RD 1 1/25/2019 11232113 2709 SHEIDOAN RD 1 1/25/2019 11506107 2201 DEER VALLEY RD 1 1/25/2019 11205002 3630 PARK DR 1 1/3/3/2019 12016060 401 CONSTANTINE CT 1 3/1/2019 120466050		
11065209 1621 ENCINA CT 1 1/11/2019 B31015 3429 MAJAR CT 1 1/14/2019 9255031 1970 Galdonado TI 1 1/14/2019 4173905 565 MILLWOOD DR 1 1/15/2019 4173905 565 MILLWOOD DR 1 1/25/2019 4173402 5435 BLUE MOUNTAN DR 1 1/25/2019 823113 3709 SHERIDAN RD 1 1/25/2019 8248006 3234 WASATCH RD 1 1/25/2019 1506107 2201 DEER VALLEY RD 1 1/25/2019 8248006 3234 WASATCH RD 1 1/25/2019 8249007 3201 DEER VALLEY RD 1 1/25/2019 1506107 2201 DEER VALLEY RD 1 1/25/2019 824306 3224 WASATCH RD 1 3/11/2019 7316109 143 BLUE BELL CT 1 3/11/2019 12016002 3630 PARK DR 1 1/3/3/2019 124060306 401 CONSTANTINE CT 1 3/26/2019 124060306 201 GART	1059051 1055 LA SIERRA DR 1 1/11/2019	
9255031 1970 Goldonado Tri 1 1/16/2019 4173905 5555 MLLWOOD DR 1 1/25/2019 4177402 5435 BLUE MOUNTAIN DR 1 1/25/2019 823113 3709 SHERIDAN RD 1 1/25/2019 8428006 3234 WASATCH RD 1 1/25/2019 9428007 3234 WASATCH RD 1 1/25/2019 11506107 2201 DEER VALLEY RD 1 1/25/2019 824304 3620 CHELSEA RD 1 3/1/2019 7316109 1443 BLUE BELL CT 1 3/1/3019 7316109 1443 BLUE BELL CT 1 3/19/2019 124065005 401 CONSTANTINE CT 1 3/19/2019 124065005 401 CONSTANTINE CT 1 3/26/2019 82824216 5910 GARDEN PARK DR 1 3/26/2019 82824216 5910 GARDEN PARK DR 1 4/47/2019 3486508 2028 HDATSA CIR 1 4/47/2019	11055209 1621 ENCINA CT 1 1/1/2019	
4177402 5435 BLUE MOUNTAIN DR 1 1/25/2019 823113 3709 SHERIDAN RD 1 1/25/2019 848006 3234 WASATCH RD 1 1/25/2019 110507 2031 DEER VALLEY RD 1 1/25/2019 8234304 3620 CHELSEA RD 1 1/25/2019 8234304 3620 CHELSEA RD 1 3/1/2019 7316109 1443 BLUE BELL CT 1 3/1/2019 12015002 3630 PARK DR 1 3/19/2019 12015002 3630 CONSTANTINE CT 1 3/19/2019 12406506 401 CONSTANTINE CT 1 3/26/2019 82824216 5910 GARDEN PARK DR 1 3/26/2019 82824216 5910 GARDEN PARK DR 1 4/4/2019 3406508 2028 HIDATSA CIR 1 4/17/2019	9255031 1970 Goldorado Trl 1 1/16/2019	
B428006 3234 WASATCH RD 1 1/25/2019 115057 201 DEER VALLEY RD 1 1/29/2019 8234304 3620 CHELSEA RD 1 3/1/2019 7316105 1943 BLUE BELL CT 1 3/1/2019 12015002 3630 PARK DR 1 3/1/3/2019 12015002 3630 PARK DR 1 3/19/2019 12015002 3630 PARK DR 1 3/19/2019 12040506 401 CONSTANTINE CT 1 3/19/2019 46309206 627 TWILANE RD 1 3/26/2019 8824216 5910 GARDEW PARK DR 1 4/4/2019 3468058 2028 HIDATSA CIR 1 4/17/2019	4177402 5435 BLUE MOUNTAIN DR 1 1/25/2019	
B234304 3620 CHELSEA RD 1 31/1/2019 7316109 1434 SLUE BELL CT 1 3/1/2019 12015002 3630 PARK DR 1 3/1/2019 12015002 3630 PARK DR 1 3/1/2019 12045036 401 CONSTANTINE CT 1 3/25/2019 4639028 6271 TWILANE RD 1 3/26/2019 8824216 5910 GARDEN PARK DR 1 4/4/2019 3/466508 2028 HIDATSA CIR 1 4/17/2019	8428006 3234 WASATCH RD 1 1/25/2019	
12015002 3630 PARK DR 1 3/19/2019 12045002 600 CONSTANTINE CT 1 3/25/2019 4639028 6271 TWILANE RD 1 3/25/2019 8624216 5010 GARDEN PARK DR 1 4/4/2019 3/466508 2028 HIDATSA CIR 1 4/17/2019	8234304 3620 CHELSEA RD 1 3/11/2019	
4639028 6271 TWILANE RD 1 3/28/2019 8824216 5910 GARDEN PARK DR 1 4/4/2019 3/466508 2028 HIDATSA CIR 1 4/17/2019	12015002 3630 PARK DR 1 3/19/2019	
8824216 5910 GARDEN PARK DR 1 4/4/2019 3466508 2028 HIDATSA CIR 1 4/17/2019	4639028 6271 TWILANE RD 1 3/28/2019	
12358008 5309 DA VINCI DR 1 4/17/2019	8824216 5910 GARDEN PARK DR 1 4/4/2019 3466508 2028 HIDATSA CIR 1 4/17/2019	

20-0314 A 65 of 85

Joincorporated		Note: "+" indicates an	optional field			
2019	(Jan. 1 - Dec. 31)	Cells in grey contain aut	o-calculation formulas			
7819046	4480 BONITA VISTA DR			1	4/19/2019	
12354017	3426 GREENVIEW DR			1	4/23/2019	
12354016	3434 GREENVIEW DR			1	4/23/2019	
12354015	3442 GREENVIEW DR			1	4/23/2019	
7341105	1960 LAKE CITY CT			1	4/26/2019	
8720021	7040 BEAVER POND RD			1	4/30/2019	
8228209	3453 KIMBERLY RD			1	5/15/2019	
3468229	1545 OGLALA CT			1	6/25/2019	
903011	1001 ELK RANCH RD			1	9/11/2019	
10932014	5520 STAMPEDE LN			1	10/30/2019	
4151104	7174 CAPPS CROSSING RD			1	3/13/2019	
1614307	8620 NORTH LN			1	6/7/2019	
32307008	2520 RISING HILL RD			1	6/20/2019	
31913006	4461 STUDEBAKER RD			1	8/14/2019	
1605110	8241 MEEKS BAY AVE			1	8/23/2019	
1610114	8579 MEEKS BAY AVE			1	8/27/2019	
1610183	8523 MEEKS BAY AVE			1	9/11/2019	
1829204	2089 SUGAR PINE RD			1	9/16/2019	
1432408	7305 ANTELOPE WAY			1	9/18/2019	
1615139	8601 STATE HWY 89			1	9/20/2019	
7901069	4091 ALAMEDA RD			1	12/4/2019	
1819121	2200 CASCADE RD			1	12/13/2019	
9311054	5205 ROOSTER LN			1	12/23/2019	
7743111	4690 PASO CT			1	12/30/2019	
9903017	4880 WOODLAND DR			1	11/12/2019	
10121030	6125 PONY EXPRESS TRL			1	1/10/2019	
6928019	4081 THUNDERBIRD LN			1	1/14/2019	
10518016	2230 BURRMAC LN			1	2/5/2019	
31919036	4200 IRISH PORT LN			1	2/26/2019	
7806014	4336 ALAMEDA RD			1	3/13/2019	
8802115	5970 GARDEN VALLEY RD			1	3/25/2019	
633201	400 COLOMA HEIGHTS RD			 1	3/26/2019	
10508087	4001 BARKING DOG RD			 1	5/1/2019	
10009011	1881 HENRY PL			1	5/2/2019	
31921047	3161 SHINGLE SPRINGS DR			 1	5/5/2019	
1530430	7307 SEVENTH AVE			1	5/8/2019	
9027024	5978 WILDCREST RD			1	5/28/2019	
4627017	5251 BUCKS BAR RD			1	6/19/2019	
9817042	4821 VICTORY MINE RD			 1	6/25/2019	
10204012	1351 KANAKA VALLEY RD			1	7/15/2019	
9416038	3180 RUNNING CREEK RD			1	7/18/2019	
4322601	3998 HARRIS RD			1	7/19/2019	
7627001	5509 PONY EXPRESS TRL			1	9/5/2019	
2120116	261 FALLEN LEAF RD A			 1	9/23/2019	
9804021	1260 ZANDONELLA RD			1	10/2/2019	
8706033	8600 LOST HORIZON RD	1 1	1	1	12/10/2019	

Normal BARY MAY BARY		Project Identifier	Affordability by Household Incomes - Certificates of Occupancy											
RankawName		1				10				11	12			
BalanceBalanceBalanceBalanceBalanceBalance00		Street Address	Income Deed	Income Non Deed Restricted	Deed	Non Deed	Income Deed Restricted	Income Non Deed Restricted	Moderate- Income	Occupancy or other forms of readiness (see instructions) <u>Date</u> <u>Issued</u>	issued Certificates of Occupancy or other forms of readiness			
SubsetSubse	329112013	East Road	0	0	1	0	15	16	184	2/15/2019	216			
BADDEDCADENAL ADMARTANIIIIDOUBLEBUTUREIIIIIIDENALBUTUREIDENALIIIDENALIDENALIDENALBUTUREIDENALIDENALIDENALIDENALIDENALIDENALBUTUREIDENALIDENALIDENALIDENALIDENALIDENALBUTUREIDENALIDENALIDENALIDENALIDENALIDENALBUTUREIDENALIDENALIDENALIDENALIDENALIDENALBUTUREIDENALIDENALIDENALIDENALIDENALIDENALBUTUREIDENALIDENALIDENALIDENALIDENALIDENALBUTUREIDENALIDENALIDENALIDENALIDENALIDENALBUTUREIDENALIDENALIDENALIDENALIDENALIDENALBUTUREIDENALIDENALIDENALIDENALIDENALIDENALBUTUREIDENALIDENALIDENALIDENALIDENALIDENALBUTUREIDENALIDENALIDENALIDENALIDENALIDENALBUTUREIDENALIDENALIDENALIDENALIDENALIDENALBUTUREIDENALIDENALIDENALIDENALIDENALIDENALBUTUREIDENALIDENALIDENALIDENALIDENALIDENALBUTUREIDENALIDENALIDENALIDENALIDENALIDENALBUTUREIDENAL </td <td>43240039</td> <td>2801 Westview Drive</td> <td></td> <td></td> <td></td> <td></td> <td>1</td> <td></td> <td></td> <td>12/31/2019</td> <td>1</td>	43240039	2801 Westview Drive					1			12/31/2019	1			
Abord	331522005	515 CAPPELLA DRIVE					1			12/31/2019	1			
Biology Biolo		5032 Mount Pleasant Drive 1496 Sean Drive					1				1			
NoteNo		4331 BLANCHARD RD					1			12/31/2019	1			
Add Bank Subser SubAdd Bank Subser SubAdd Bank Subser SubAdd Bank Sub </td <td>94020014</td> <td>6500 Perry Creek Road</td> <td></td> <td></td> <td></td> <td></td> <td>1</td> <td></td> <td></td> <td>12/31/2019</td> <td>1</td>	94020014	6500 Perry Creek Road					1			12/31/2019	1			
Added	73313026	3085 Talking Mountain Trl					1			12/31/2019	1			
Note of the ten of the ten of the ten of t	62390035	3158 Brauer Road					1			12/31/2019	1			
JUNDOMJUNDO	101252059	3001 Polaris Ct					1			12/31/2019	1			
All of	31704003	1332 GOLD STRIKE DR						1		10/17/2019	1			
Density <t< td=""><td></td><td>2022 CABIAO RD</td><td></td><td></td><td></td><td></td><td></td><td>1</td><td></td><td>10/9/2019</td><td>1</td></t<>		2022 CABIAO RD						1		10/9/2019	1			
Symbolic Mark Mark Mark Mark Mark Mark Mark Mark											1			
SolutionSolutionSolutionSolutionSolutionResultMarket Market Mar	31725036	2519 MORTARA CIR		-					-	11/14/2019	1			
NormalNormal A standard backNormal A standard backNormal 	32503012	6973 SUNRISE LN						-		12/4/2019	0			
	11053128	734 CRESTA CT									0			
	10230013	2449 SANFORD DR									0			
SeriesSerie	10932034	2515 BARNETT RANCH CT									0			
NormalNormal No	9502104	3141 OMO RANCH RD									0			
BitsBi		1359 CABLE RD 4054 GRINDSTONE WAY									0			
SurveyONE SUNALLYONE SUNALLY <td>9020052</td> <td>4864 CRESCENT HILL LN</td> <td></td> <td></td> <td></td> <td></td> <td></td> <td></td> <td></td> <td></td> <td>0</td>	9020052	4864 CRESCENT HILL LN									0			
											0			
SUMPRASESUMPLACENT ORIII											0			
PROBONATT ONLY AND	10919125	5076 HIGHCREST DR									1			
NOD178SUB_LARYEN URIISecond<	7021043	4151 CARLSON CT						1		8/1/2019	1			
BP206 SS1 COTHER RANCH 80 I 770011 770130 770130 I 770130 I 10112109 B11010 1921 LARL NLM I I I 1012109 I I 1012109 P10130 1921 LARL NLM I <td< td=""><td>10907186</td><td>3969 LAKEVIEW DR</td><td></td><td></td><td></td><td></td><td></td><td>1</td><td></td><td>5/6/2019</td><td>1</td></td<>	10907186	3969 LAKEVIEW DR						1		5/6/2019	1			
9811040 1564 AMELYINA 0	8722016							1		7/2/2019	1			
ehelor244 white OAK BDIII <th< td=""><td></td><td></td><td></td><td></td><td></td><td></td><td></td><td>1</td><td></td><td>10/21/2019</td><td>1</td></th<>								1		10/21/2019	1			
720000800 INN TRA600 INN TRA <td>6914037</td> <td>2544 WHITE OAK RD</td> <td></td> <td></td> <td></td> <td></td> <td></td> <td></td> <td></td> <td></td> <td>0</td>	6914037	2544 WHITE OAK RD									0			
1000887 001 BARON DOG ND 0 <t< td=""><td>7629060</td><td>6220 LYNX TRL</td><td></td><td></td><td></td><td></td><td></td><td></td><td></td><td></td><td>0</td></t<>	7629060	6220 LYNX TRL									0			
990017 880 VOOLAND OR Image: Constraint of the second of											0			
700138881 SUAP PLAT IN666											0			
B91012 222 SLEP / HOLLOW DR Image: Step Scheme (Step		3681 SOAP PLANT LN									0			
B913028 1250 RANCH VIST LAINE Image: Constraint of the second secon	6910112	2122 SLEEPY HOLLOW DR									0			
944503 319 RUNNE CREEK RD Image: Constraint of the second of the se	8912028	1250 RANCHO VISTA LANE							1	2/28/2019	1			
1 980 LWIDN NIME RD Image: constraint of the second o	9416038	3180 RUNNING CREEK RD							1	12/16/2019	1			
924309 8985 SODAUTE ST Image: Stress of the stress of	8545008 9207049								1	9/4/2019	1			
319424664862 LMAGGE CTII <thi< th="">III</thi<>									1		1			
1704031 820 ORCHARD CT Image: Control of the contr		4862 MAGGIE CT							1		1			
9810149810 BROCKLISS CANYON RD </td <td>7104031</td> <td>820 ORCHARD CT</td> <td></td> <td></td> <td></td> <td></td> <td></td> <td></td> <td></td> <td>8/29/2019</td> <td>0</td>	7104031	820 ORCHARD CT								8/29/2019	0			
10510016 220 BURRMAC LN 0		9610 BROCKLISS CANYON RD									0			
4627017 5251 BUCKS BAR RD	10518016	2230 BURRMAC LN									0			
418203 4925 DIGGINS TRL 4925 DIGGINS TRL 6	4627017	5251 BUCKS BAR RD									0			
B801067 S381 THOMPSON HILL RD Image: Constraint of the second se	4182029	4925 DIGGINS TRL									0			
460053 5525 MEANDER LANE		5391 THOMPSON HILL RD									0			
770112 5000 CAMPEN WAY Image: Comparison of the comparison	4650053	5525 MEANDER LANE									0			
924020 3450 RAMALES LN Image: Constraint of the consthe constraint of the constraint of the constraint of the constra	7701172	5000 CAMPINI WAY									0			
426001 2743 AMBER TRAIL	9243020	3450 RAMALES LN									0			
903022 3512 HIGHBURY LN Image: Constraint of the constraint	4269031	2743 AMBER TRAIL									0			
6150017 2899 GEORGIA SLIDE RD () () () 9209053 4883 TULLIS MINE RD () () () 4816038 3047 BRAEBURN UN () () () () 12357006 3075 BROAZEWING PLACE LOT #9 () () () () () 12357006 3069 BROAZEWING PLACE LOT #8 ()	9039022	3512 HIGHBURY LN									0			
44 f6038 3047 BRAEBURN LN Image: Constraint of the constrai		2699 GEORGIA SLIDE RD							-		0			
12357006 9069 BROAZEWING PLACE LOT #8 1 6272019 12357006 3009 WHISTLING WAY LOT #3 6272019 12357006 3009 WHISTLING WAY LOT #3 6272019 12357006 3017 BROAZEWING PLACE LOT #1 6771920 12357006 3017 BROAZEWING PLACE LOT #1 </td <td>4816038</td> <td>3047 BRAEBURN LN</td> <td></td> <td></td> <td></td> <td></td> <td></td> <td></td> <td>4</td> <td>6/07/0040</td> <td>0</td>	4816038	3047 BRAEBURN LN							4	6/07/0040	0			
12357006 3009 WHISTUNG WAY LOT #63 Image: constraint of the second seco	12357006	9069 BRONZEWING PLACE LOT #8							1	6/27/2019	1			
12357006 9017 BRONZEWING PLACE LOT #1 1 7/11/2019 12359005 1006 HOGARTH WAY LOT #99 1 8/22/2019 12359005 1101 HOGARTH WAY LOT #29 1 1/01/42/019 12359005 1104 HOGARTH WAY LOT #19 1 1/01/42/019 12359005 1104 HOGARTH WAY LOT #19 1 9/9/2019 11717021 6541 PRIMAVERA LN LOT #107 1 8/2/2019 11771021 6533 PRIMAVERA LN LOT #107 1 7/17/2019 11771016 6530 PRIMAVERA LN LOT #101 1 7/17/2019 11771015 6534 PRIMAVERA LN LOT #101 1 7/17/2019 11771015 6534 PRIMAVERA LN LOT #101 1 7/17/2019 12357006 3012 WHISTLING WAY LOT #474 1 7/17/2019 12357006 3012 WHISTLING WAY LOT #474 1 7/17/2019									1		1			
12359005 1110 HOGARTH WAY LOT #20 1 101/42019 12359005 1104 HOGARTH WAY LOT #20 1 9/92019 12359005 1104 HOGARTH WAY LOT #20 1 9/92019 11771022 6541 PRIMAVERA LN LOT #108 1 8/22019 11771021 6533 PRIMAVERA LN LOT #107 1 8/22019 11771016 6533 PRIMAVERA LN LOT #107 1 1 7/172019 11771016 6534 PRIMAVERA LN LOT #101 1 1 7/172019 11771015 6534 PRIMAVERA LN LOT #101 1 1 7/172019 12357006 3012 WHISTLING WAY LOT #147 1 1 7/172019 12357006 3012 WHISTLING WAY LOT #64 1 1 7/292019	12357006	9017 BRONZEWING PLACE LOT #1							1	7/11/2019	1			
11771022 6541 PRIMAVERA LN LOT #108 1 9/2/2019 11771021 6533 PRIMAVERA LN LOT #107 1 1 7/3/2/019 11771016 6533 PRIMAVERA LN LOT #102 1 1 7/3/2/019 11771015 6534 PRIMAVERA LN LOT #101 1 1 7/17/2/019 11771015 6534 PRIMAVERA LN LOT #101 1 1 7/17/2/019 12357006 3012 WHISTLING WAY LOT #147 1 1 7/19/2/019 12357006 3015 WHISTLING WAY LOT #64 1 1 7/2/2/019	12359005	1110 HOGARTH WAY LOT #20	· · · · · · · · · · · · · · · · · · ·						1	10/14/2019	1			
11771021 6533 PRIMAVERA LN LOT #107 1 7/31/2019 11771016 6530 PRIMAVERA LN LOT #102 1 7/17/2019 11771015 6534 PRIMAVERA LN LOT #101 1 7/17/2019 11771015 6534 PRIMAVERA LN LOT #101 1 7/17/2019 12357006 3012 WHISTLING WAY LOT #147 1 7/19/2019 12357006 3015 WHISTLING WAY LOT #64 1 7/29/2019	11771022	6541 PRIMAVERA LN LOT #108							1	8/2/2019				
11771015 6534 PRIMAVERA LN LOT #101 1 17/172019 12357006 3012 WHISTLING WAY LOT #147 1 7/192019 12357006 3015 WHISTLING WAY LOT #64 1 7/292019	11771021	6533 PRIMAVERA LN LOT #107							1	7/31/2019 7/17/2019	1			
12357006 3015 WHISTLING WAY LOT #64 1 7/29/2019	11771015	6534 PRIMAVERA LN LOT #101							1	7/17/2019	1			
									1		1			

Unincorporated	
2019	(Jan. 1 - Dec. 31)

12357006	9025 BRONZEWING PLACE LOT #2					1	6/27/2019	
12352019 12347001	730 WYETH CT LOT #211 2582 ORSAY WAY LOT #69					1	9/17/2019 9/24/2019	
12352028 12351006	707 WYETH CT LOT #220 3242 FABRIANO WAY LOT #110	├	 			1	10/25/2019 9/20/2019	
12347016 12347012	2504 ORSAY WAY LOT #84 2524 ORSAY WAY LOT #80					1	10/28/2019 10/16/2019	
12438003	5192 PADOVA DR LOT #94					1	10/1/2019	
12365022 11771012	6247 WESTERN SIERRA WAY LOT #62 6546 PRIMAVERA LN LOT #98					1	11/21/2019 8/26/2019	
11771023 11771014	6545 PRIMAVERA LN LOT #109 6538 PRIMAVERA LN LOT #100					1	8/12/2019 8/14/2019	
11771013 12438022	6542 PRIMAVERA LN LOT #99 5103 PADOVA DR LOT #113					1	8/29/2019 9/23/2019	
12357006	3018 WHISTLING WAY LOT #146					1	7/26/2019	
12357006 12357006	3024 WHISTLING WAY LOT #145 3021 WHISTLING WAY LOT #65					1	8/6/2019 8/22/2019	
11771025 11771024	6557 PRIMAVERA LN LOT #111 6549 PRIMAVERA LN LOT #110					1	9/23/2019 9/16/2019	
11771011 11771010	6550 PRIMAVERA LN LOT #97 6554 PRIMAVERA LN LOT #96					1	9/10/2019 9/6/2019	
12436045	1586 ELMORES WAY LOT #127					1	10/29/2019	
11769013 11769012	8511 AVELIN PL LOT #13 8515 AVELIN PL LOT #12					1	8/20/2019 8/29/2019	
11769011 11769010	8519 AVELIN PL LOT #11 8523 AVELIN PL LOT #10					1	9/10/2019 9/10/2019	
11770026 11770025	7034 PISMO DR LOT #101					1	9/5/2019 8/27/2019	
11770020	7028 PISMO DR LOT #100 7029 PISMO DR LOT #95					1	8/15/2019	
11770019 11774607	7035 PISMO DR LOT #94 1087 CATALINA WAY LOT #291					1	8/23/2019 8/7/2019	
11774606 11774605	1081 CATALINA WAY LOT #290 1079 CATALINA WAY LOT #289					1	8/14/2019 8/16/2019	
12359005	1101 HOGARTH WAY LOT #98					1	10/23/2019	
12359005 12359005	1109 HOGARTH WAY LOT #97 1118 HOGARTH WAY LOT #21					1	10/31/2019 10/15/2019	
11769017 11769016	8536 AVELIN PL LOT #17 8532 AVELIN PL LOT #16	├	 			1	10/4/2019 10/2/2019	
11769009 11769008	8527 AVELIN PL LOT #9 8531 AVELIN PL LOT #8					1	9/16/2019 9/26/2019	
11774604	1071 CATALINA WAY LOT #288					1	8/22/2019	
11774603 11774602	1069 CATALINA WAY LOT #287 1059 CATALINA WAY LOT #286		 <u> </u>	<u> </u>		1	8/29/2019 9/5/2019	
11774601 11770028	1057 CATALINA WAY LOT #285 7046 PISMO DR LOT #103		 		 	1	9/10/2019 10/7/2019	
11770027 11770018	7038 PISMO DR LOT #102 7039 PISMO DR LOT #93					1	10/4/2019 9/10/2019	
11770017	7047 PISMO DR LOT #92					1	9/17/2019	
12357006 12357006	3030 WHISTLING WAY LOT #144 3033 WHISTLING WAY LOT #67					1	9/13/2019 10/7/2019	
12357006 11771027	3027 WHISTLING WAY LOT #66 6569 PRIMAVERA LN LOT #113					1	9/9/2019 10/17/2019	
11771026	6561 PRIMAVERA LN LOT #112					1	10/7/2019 9/25/2019	
11771008	6558 PRIMAVERA LN LOT #95 6562 PRIMAVERA LN LOT #94					1	10/14/2019	
11769021 11769020	8552 AVELIN PL LOT #21 8548 AVELIN PL LOT #20					1	11/12/2019 11/1/2019	
11769019 11770030	8544 AVELIN PL LOT #19 7058 PISMO DR LOT #105					1	10/25/2019 10/23/2019	
11769018	8540 AVELIN PL LOT #18					1	10/16/2019	
11770029 11770016	7050 PISMO DR LOT #104 7051 PISMO DR LOT #91					1	10/16/2019 10/7/2019	
11770015 12357006	7059 PISMO DR LOT #90 3036 WHISTLING WAY LOT #143					1	10/17/2019	
12357006 12357006	3042 WHISTLING WAY LOT #142					1	11/1/2019	
12357006	3048 WHISTLING WAY LOT #141 3045 WHISTLING WAY LOT #68					1	10/31/2019 11/1/2019	
12436003 11769007	8125 TREVI WAY LOT #12 606 EVANS CT LOT #7					1	10/25/2019 11/12/2019	
11769006 11769005	610 EVANS CT LOT #6 8557 AVELIN PL LOT #5					1	11/8/2019 12/5/2019	
11769001	601 EVANS CT LOT #1					1	11/15/2019 11/4/2019	
11771028 11771007	6573 PRIMAVERA LN LOT #114 6566 PRIMAVERA LN LOT #93					1	10/23/2019	
11771006 11771005	6570 PRIMAVERA LN LOT #92 6574 PRIMAVERA LN LOT #91					1	10/24/2019 11/13/2019	
11770013 11770032	7071 PISMO DR LOT #88 7070 PISMO DR LOT #107					1	11/8/2019 11/18/2019	
11770031	7062 PISMO DR LOT #106					1	11/14/2019	
11770014 12357006	7063 PISMO DR LOT #89 551 LACENECK COURT LOT #58					1	12/4/2019	
12357006 12359005	545 LACENECK COURT LOT #57 1115 HOGARTH WAY LOT #96					1	12/4/2019 11/15/2019	
12359005 12359005	1132 HOGARTH WAY LOT #23 1124 HOGARTH WAY LOT #22					1	12/17/2019	
11771004	6578 PRIMAVERA LN LOT #90					1	11/19/2019	
11771003 11771002	6586 PRIMAVERA LN LOT #89 6590 PRIMAVERA LN LOT #88		 <u> </u>	<u> </u>		1	11/19/2019 11/20/2019	
11771001 11770050	6589 PRIMAVERA LN LOT #87 9048 CERRO VISTA DR LOT #125	+	 		 	1	11/20/2019 12/17/2019	
11770049 11770034	9046 CERRO VISTA DR LOT #124 9043 CERRO VISTA DR LOT #109					1	12/30/2019 12/5/2019	
11770033	9047 CERRO VISTA DR LOT #108					1	11/25/2019	
11771039 11771038	9115 MARISOL LN LOT #125 9111 MARISOL LN LOT #124		 <u> </u>	<u> </u>		1		
11771037 11771036	9110 MARISOL LN LOT #123 9114 MARISOL LN LOT #122	+	 		 	1	12/6/2019 12/19/2019	
11767032 11769024	9106 MARISOL LN LOT #32 8564 AVELIN PL LOT #24					1	12/4/2019 12/30/2019	
11769023	8560 AVELIN PL LOT #23					1	12/30/2019	
11769022 12357006	8556 AVELIN PL LOT #22 575 LACENECK COURT LOT #62				 	1	12/17/2019 12/26/2019	
12357006 12357007	565 LACENECK COURT LOT #61 3077 WHISTLING WAY LOT #72		 		 	1	12/17/2019 10/8/2019	
12357007	3071 WHISTLING WAY LOT #71					1	10/8/2019	
11770035	3065 WHISTLING WAY LOT #70 9039 CERRO VISTA DR LOT #110					1	12/31/2019	
12357007 12357007	1128 SENEGAL WAY LOT #110 1125 SENEGAL WAY LOT #105					1	12/27/2019 12/27/2019	
12357007 12357007	1143 SENEGAL WAY LOT #108 1137 SENEGAL WAY LOT #107					1	12/27/2019 12/23/2019	
12334008	7535 SANGIOVESE DR					1	3/14/2019	
12438026 11879007	1004 BELFIORE CT LOT #117 6016 LOUIS WAY LOT #7							
12436035 12438045	4040 TEVERE PL LOT #74 1001 BELFIORI COURT LOT #115							
11504016	4720 HOLLIDAY LANE LOT #110							
11504016 11504016	4714 HOLLIDAY LN LOT #109 4710 HOLLIDAY LN LOT #108							
11504016 11504016	933 MERRIL COURT LOT #19 941 MERRIL COURT LOT #18							
11771041 11770054	9127 MARISOL LN LOT #127 7086 PISMO DR LOT #129							
11770053	7082 PISMO DR LOT #128							
12357006 12357006	759 MINDORO COURT LOT #45 755 MINDORO COURT LOT #44							
11770041	9009 CERRO VISTA DR LOT #116							

20-0314 A 68 of 85

2019	(Jan. 1 - Dec. 31)				
1770039	9019 CERRO VISTA DR LOT #114				
1770058	7106 PISMO DR LOT #133 7102 PISMO DR LOT #132				
1770056	7094 PISMO DR LOT #131				
1770055 1504016	7090 PISMO DR LOT #130 947 MERRILL COURT LOT #17				
1504016	951 MERRILL COURT LOT #16 938 MERRILL COURT LOT #7				
1504016 1771054	934 MERRILL COURT LOT #6 8939 EL CIELO LN LOT #140				
1771053	8935 EL CIELO LN LOT #139				
1771052 1771051	8931 EL CIELO LN LOT #138 8927 EL CIELO LN LOT #137				
1771029	9142 MARISOL LN LOT #115 1150 HOGARTH WAY LOT #26				
2359005	1144 HOGARTH WAY LOT #25				
2359005	1141 HOGARTH WAY LOT #92 910 HOGARTH COURT LOT #28				
2359005	902 HOGARTH COURT LOT #27 8923 EL CIELO LN LOT #136				
1771049	8919 EL CIELO LN LOT #135				
1771044 1771043	8916 EL CIELO LN LOT #130 8920 EL CIELO LN LOT #129				
1771042 1770044	8924 EL CIELO LN LOT #128 9018 CERRO VISTA DR LOT #119				
1770043	9014 CERRO VISTA DR LOT #118				
1770042 2357006	9010 CERRO VISTA DR LOT #117 774 MINDORO CT LOT #53				
2357006	780 MINDORO CT LOT #52 777 MINDORO CT LOT #48				
2357006	768 MINDORO CT LOT #54				
2357006 2357006	771 MINDORO CT LOT #47 765 MINDORO CT LOT #46				
504016 504016	957 MERRILL COURT LOT #15 965 MERRILL COURT LOT #14				
1504016 1504016	971 MERRILL COURT LOT #13 976 MERRILL COURT LOT #8				
357007	1113 SENEGAL WAY LOT #103				
357007 357007	1109 SENEGAL WAY LOT #102 1101 SENEGAL WAY LOT #101				
363014 363013	617 JARDIN CT LOT #107 623 JARDIN CT LOT #106				
863004	626 JARDIN CT LOT #97				
363003 774118	620 JARDIN CT LOT #96 6981 PISMO DR LOT #205				
74117 74116	6973 PISMO DR LOT #204 6971 PISMO DR LOT #203				
774115 774122	6965 PISMO DR LOT #202 6995 PISMO DR LOT #209				
1774121	6993 PISMO DR LOT #208				
774120 774119	6987 PISMO DR LOT #207 6983 PISMO DR LOT #206				
357007 357007	4078 ZENAIDA WAY LOT #121 1097 SENEGAL WAY LOT #100				
357007	1091 SENEGAL WAY LOT #99				
74309 74308	3042 MADRID DR LOT #239 3044 MADRID DR LOT #238				
74214	3045 MADRID DR LOT #223 3043 MADRID DR LOT #222				
774311 774310	3036 MADRID DR LOT #241 3038 MADRID DR LOT #240				
774212	3039 MADRID DR LOT #221				
74211 359005	3035 MADRID DR LOT #220 917 HOGARTH COURT LOT #31				
59005 59005	926 HOGARTH COURT LOT #30 916 HOGARTH COURT LOT #29				
357007	4084 ZENAIDA WAY LOT #120				
57007 57007	4090 ZENAIDA WAY LOT #119 4091 ZENAIDA WAY LOT #113				
57007 57007	1085 SENEGAL WAY LOT #98 1079 SENEGAL WAY LOT #97				
57007	1075 SENEGAL WAY LOT #96 1228 VAN GOGH DRIVE LOT #34				
859005 859005	1222 VAN GOGH DRIVE LOT #33				
59005 74515	911 HOGARTH WAY LOT #32 1110 CATALINA WAY LOT #279				
774514	2913 CALYPSO CIR LOT #278 2907 CALYPSO CIR LOT #277				
774512	2905 CALYPSO CIR LOT #276				
774305 774304	3056 MADRID DR LOT #235 3058 MADRID DR LOT #234				
774218	3059 MADRID DR LOT #227 3057 MADRID DR LOT #226				
774307	3050 MADRID DR LOT #237				
774306 774216	3052 MADRID DR LOT #236 3051 MADRID DR LOT #225				
774215 774114	3049 MADRID DR LOT #224 6963 PISMO DR LOT #201				
774113	6955 PISMO DR LOT #200 6953 PISMO DR LOT #199				
04016	977 MERRILL COURT LOT #12				
04016 04016	981 MERRILL COURT LOT #11 985 MERRILL COURT LOT #10				
504016 357006	980 MERRILL COURT LOT #9 784 MINDORO COURT LOT #51				
357006	790 MINDORO COURT LOT #50				
357006 377002	781 MINDORO COURT LOT #49 346 EAGLE CREEK COURT LOT #7				
71045 07002	8912 EL CIELO LN LOT #131 1329 SENECA CIRCLE LOT #55				
07002	1335 SENECA CIRCLE LOT #54				
07002	1341 SENECA CIRCLE LOT #53 1347 SENECA CIRCLE LOT #52				
57007 57007	4094 ZENAIDA WAY LOT #118 4101 ZENAIDA WAY LOT #115				
57007 74511	4095 ZENAIDA WAY LOT #114 3023 MADRID DR LOT #275				
74510	3019 MADRID DR LOT #274				
74502 74501	3022 MADRID DR LOT #266 3024 MADRID DR LOT #265				
74303 74302	3064 MADRID DR LOT #233 3066 MADRID DR LOT #232				
774301	3070 MADRID DR LOT #231				
1774221 1774220	3069 MADRID DR LOT #230 3065 MADRID DR LOT #229				
1774219 2359005	3063 MADRID DR LOT #228 1248 VAN GOGH DRIVE LOT #37				
2359005	1242 VAN GOGH DRIVE LOT #36 1236 VAN GOGH DRIVE LOT #35				
642115	2823 SANTA CLAUS DR				
633002 042227	1171 LOMOND DR LOT #2 3648 ROBLE CT				
533202 366020	6299 LOG CABIN LN 5218 DA VINCI DR				
	1700 BEARFOOT RD				
0029 68015	430 FORNI RD				

Unincorporated

20-0314 A 69 of 85

Unincorporated						
2019	(Jan. 1 - Dec. 31)					
11910010	4341 SILVER DOVE WAY	1				
12366006 927051	5187 DA VINCI DR 7126 STACY LN					
7006363	2190 CERCIS CT 2768 VIA FIORI					
3524610 3342313	2429 BLITZEN RD 1726 DELAWARE ST					
32542024 9333007	3386 MOREL WAY 7020 NUTMEG LN					
8310121 12366019	3434 MAJAR CT 5200 DA VINCI DR					
3429415 9525005	1218 APACHE AVE 4303 OMO RANCH RD					
7041032 8703080	3191 CHASEN DR 8126 SOUTH SHINGLE RD					
12613044 12412053	2060 SPYGLASS DR 3215 BORDEAUX DR					
10947016 12516133	7099 STEEPLE CHASE DR 1036 ELMWOOD CT					
3521309 9038020	2185 MINAL ST 4456 GALAXY CT					
12366022 3384124	5242 DA VINCI DR 548 KORU ST 4401 HIDDEN CANYON					
4808034 4812168 8006101	3209 NEWTOWN RD 1861 MINNICONJOU DR					
3524608 633201	2419 BLITZEN RD 400 COLOMA HEIGHTS RD					
8014706	1275 PROSPECTOR TRL 5235 DA VINCI DR					
9111005 3475407	1520 LARELYN LN 1827 CRYSTAL AIR DR					
12413019 3330407	245 PLIO CT 1396 PEBBLE BEACH DR					
1510206 4175102	7118 EIGHTH AVE 5194 PINE RIDGE CT					
3465406 8217401	1838 OSAGE CIR 3669 CAMBRIDGE RD					
8807047 1515210	6760 OLYMPUS DR 7149 NINTH AVE					
12627114 3363116	4204 KILT CIR 1651 HEKPA DR					
3384115 3234206	504 KORU ST 211 GLENMORE WAY					
8328245 8106212	3421 SANTOS CT 1464 CRYSTAL AIR DR					
8410011 11046089	7285 MOSQUITO RD 162 GUADALUPE DR					
8219309 3524108	2867 GLADSTONE LN 2404 WASABE DR					
10522051 8820003	EAST EL LARGO DR 5590 GARDEN VALLEY RD 1179 TOMAHAWK LN					
3425104 8317203 3471226	3161 BONANZA DR 1748 SAPONI ST					
10434015 2573407	4200 SOARING HAWK LN 2387 SIERRA HOUSE TRAIL					
11911017 4189111	4271 MARBLE RIDGE RD 7318 SOUTH VIEW DR					
3411104 10906017	1857 HAIDAS CIR 4432 BENTON WAY					
10932046 31905030	4984 BARNETT RANCH RD 5350 GRASSY RUN RD					
3381305 3417205	1278 BOREN WAY 1593 IROQUOIS CIR					
8008120 12329008	1897 SUSQUEHANA DR 3924 GREENVIEW DR					
1537022 2574315	7153 STATE HWY 89 1955 HIGH MEADOW TRL					
12366012 8547018	5121 DA VINCI DR 2980 HASSLER RD					
4172107 12353005 8515103	5263 GOLDEN ASPEN DR 226 ROSCOMMON CT 2971 SWANSBORO RD					
8225103 10230001	2901 COUNTRY CLUB DR 3500 FOUR SPRINGS RD					
7013122 7233108	4130 CARLSON CT 2019 BOGUS POINT CT					
12041104 11002036	3304 BEATTY DR 1783 LAKEHILLS DR					
8554042 4671005	3750 NORTH CANYON RD 3102 SQUIRREL HOLLOW					
8571502 7211312	2950 LAWYER DR 1730 DEADWOOD CT					
7017257 33162018	3519 ROSEBUD 7076 Shinn Ranch Road					
10451031 3234305	110 OPUS ONE CT 2366 HIGHLANDS DR					
10523039 12424015	1325 LOWER LAKE CT 601 THALASSA CT					
8527405 4681012	3192 BUCKEYE CT 3137 BIG OAK CT					
3337125 8317308	543 COCHISE CIR 3217 BOEING RD					
7041015 9015103	3216 CHASEN DR 4293 LORRAIN ST					
9015104 12330023	4285 LORRAIN STREET 5005 DA VINCI DR					
12329002 7820071 10205007	3840 GREENVIEW DR 4050 BLACKHAWK LN 1111 OLD NEUMANN RD					
6140107 4272012	5611 HOLLOW LN 4647 JENKINSON CIR					
9602098 12060011	3121 TEXAS HILL RD 2791 VIA FIORI					
12424009 1610131	2841 CAPETANIOS DR 8581 ALICE LN					
3419213 6246010	2120 LOST LN 3495 MOSSWOOD RD					
8911084 11059051	2736 HAY RANCH RD 1065 LA SIERRA DR					
10516077 11055209	4527 WHISTLING WIND WY 1621 ENCINA CT				1	1/
8310115 9255031	3429 MAJAR CT 1970 Goldorado Trl				1	10
4179305 4177402	5251 MILLWOOD DR 5435 BLUE MOUNTAIN DR				1	6
8231113 8428006	3709 SHERIDAN RD 3234 WASATCH RD				1	
11505107 8234304 7216100	2201 DEER VALLEY RD 3620 CHELSEA RD				1	10
7316109 12015002 12406306	1943 BLUE BELL CT 3630 PARK DR 401 CONSTANTINE CT	_		 	1	3/
12406306 4639028 8824216	401 CONSTANTINE CT 6271 TWILANE RD 5910 GARDEN PARK DR	_		 	1	3/ 3/ 10/
	SOLO GANDEN FARM DR					. 10/

 Sriezon
 1

 Sriezon
 1

 10/17/2019
 1

 6/14/2019
 1

 11/202019
 1

 11/202019
 1

 3/15/2019
 1

 3/15/2019
 1

 3/22/2019
 1

 3/22/2019
 1

 10/22/2019
 1

 12/22/2019
 1

 12/23/2019
 1

 20-0314
 A 70 of 855

Unincorporated	
2019	(Jan. 1 - Dec. 31)

7010010				1	1					
7819046	4480 BONITA VISTA DR					1		1	12/13/2019	
12354017	3426 GREENVIEW DR			1		1		1	12/19/2019	
12354016	3434 GREENVIEW DR							1	12/5/2019	
12354015	3442 GREENVIEW DR							1	11/12/2019	
7341105	1960 LAKE CITY CT							1	11/25/2019	
8720021	7040 BEAVER POND RD							1	11/21/2019	
8228209	3453 KIMBERLY RD							1	12/12/2019	
3468229	1545 OGLALA CT							1	11/15/2019	
903011	1001 ELK RANCH RD							1	9/26/2019	
10932014	5520 STAMPEDE LN							1	10/31/2019	
4151104	7174 CAPPS CROSSING RD									
1614307	8620 NORTH LN									
32307008	2520 RISING HILL RD									
31913006	4461 STUDEBAKER RD									
1605110	8241 MEEKS BAY AVE									
1610114	8579 MEEKS BAY AVE									
1610183	8523 MEEKS BAY AVE									
1829204	2089 SUGAR PINE RD									
1432408	7305 ANTELOPE WAY									
1615139	8601 STATE HWY 89									
7901069	4091 ALAMEDA RD									
1819121	2200 CASCADE RD									
9311054	5205 ROOSTER LN									
7743111	4690 PASO CT									
9903017	4880 WOODLAND DR							1	11/18/2019	
10121030	6125 PONY EXPRESS TRL							1	1/11/2019	
6928019	4081 THUNDERBIRD LN							1	7/9/2019	
10518016	2230 BURRMAC LN							1	8/19/2019	
31919036	4200 IRISH PORT LN							1	11/25/2019	
7806014	4336 ALAMEDA RD							1	6/17/2019	
8802115	5970 GARDEN VALLEY RD							1	5/6/2019	
633201	400 COLOMA HEIGHTS RD							1	5/3/2019	
10508087	4001 BARKING DOG RD							1	6/21/2019	
10009011	1881 HENRY PL							1	5/24/2019	
31921047	3161 SHINGLE SPRINGS DR							1	5/7/2019	
1530430	7307 SEVENTH AVE							1	9/4/2019	
9027024	5978 WILDCREST RD	-			1	1		4	10/7/2019	
4627017	5251 BUCKS BAR RD				1	+		1	10/30/2019	
9817042	4821 VICTORY MINE RD				1	+		1	6/28/2019	
10204012	1351 KANAKA VALLEY RD				1	+		1	12/18/2019	
9416038								1	9/18/2019	
4322601	3180 RUNNING CREEK RD 3998 HARRIS RD							1	9/18/2019	
4322601 7627001						1		1	9/4/2019	
	5509 PONY EXPRESS TRL					1		1		
2120116	261 FALLEN LEAF RD A					1		1	10/11/2019	
9804021	1260 ZANDONELLA RD					1		1	10/3/2019	
8706033	8600 LOST HORIZON RD		1			1	1	1	12/16/2019	

Project Identifier			Streamlining	Infill	Housing with Finar and/or Deed F		Housing without Financial Assistance or Deed Restrictions	Term of Affordability or Deed Restriction			l Units	Notes
	1	13	14	15	16	17	18	19		20		21
Current APN	Street Address	How many of the units were Extremely Low Income?*	Was Project <u>APPROVED</u> using GC 65913.4(b)? (SB 35 Streamlining) Y/N	Infill Units? Y/N*	Assistance Programs for Each Development (see instructions)	Deed Restriction Type (see instructions)	For units affordable without financial assistance or deed restrictions, explain how the locality determined the units were affordable (see instructions)	Term of Affordability or Deed Restriction (years) (if affordabie in perpetuity enter 1000)*	Number of Demolished/Dest royed Units*	Demolished or Destroyed Units⁺	Demolished/Des troyed Units Owner or Renter*	Notes*
art Data Entry Below 329112013	East Road	0	0 N	N	HOME		Income Restricted Loans	15	0	36	0	
11617108 43240039	2845 Hotchkiss Ct 2801 Westview Drive	0	N N N	N N	GSAF		Income Restricted Loans Income Restricted Loans	3				Funded in 2019 Funded in 2019
329402010 331522005	3260 Grace Drive 515 CAPPELLA DRIVE		N	N	GSAF		Income Restricted Loans	3				Funded in 2019 Funded in 2019
41381010 51502001	5032 Mount Pleasant Drive 1496 Sean Drive		N	N	GSAF		Income Restricted Loans Income Restricted Loans	3				Funded in 2019 Funded in 2019
329162059 79121022	4331 BLANCHARD RD 4360 Fairglade Rd		N	N	GSAF GSAF		Income Restricted Loans	3				Funded in 2019 Funded in 2019
94020014 43224017	6500 Perry Creek Road 2901 Elmer St.		N	N	GSAF GSAF		Income Restricted Loans Income Restricted Loans	3				Funded in 2019 Funded in 2019
73313026 54422036	3085 Talking Mountain Trl 4243 Toyan Drive		N	N	GSAF GSAF		Income Restricted Loans Income Restricted Loans	30 30				Funded in 2019 Funded in 2019
62390035 61061017	3158 Brauer Road 4231 Wild Lilac Lane		N	N	GSAF GSAF		Income Restricted Loans Income Restricted Loans	30 30				Funded in 2019 Funded in 2019
101252059 8816006	3001 Polaris Ct 7055 UNION FLAT LN		N	N	GSAF		Income Restricted Loans Demonstrated Rents	30				Funded in 2019
31704003 5130040	1332 GOLD STRIKE DR 3421 TOWHEE LN		N	N			Demonstrated Rents Demonstrated Rents					
31723047 6922025	2022 CABIAO RD 2680 NORTH SHINGLE RD		N	N			Demonstrated Rents Demonstrated Rents					
12431115 31725036	660 HILLVIEW CT 2519 MORTARA CIR		N	N			Demonstrated Rents Demonstrated Rents					
8550007	3418 RIO VISTA WAY		N	N			Demonstrated Rents Demonstrated Rents					Permit not finaled
32503012 8219204 11053128	6973 SUNRISE LN 3119 ROYAL DR 734 CRESTA CT		N N N	N N			Demonstrated Rents Demonstrated Rents Demonstrated Rents					Permit not finaled Permit not finaled
9030011 10230013	4609 HILLWOOD DR 2449 SANFORD DR		N N	N N			Demonstrated Rents Demonstrated Rents					Permit not finaled Permit not finaled
7020008	3303 PONDEROSA RD 2515 BARNETT RANCH CT		N	N			Demonstrated Rents Demonstrated Rents					Permit not finaled Permit not finaled
4812168 9502104	3211 NEWTOWN RD 3141 OMO RANCH RD		N	N			Demonstrated Rents Demonstrated Rents					Permit not finaled Permit not finaled
10011011 9913038	1359 CABLE RD 4054 GRINDSTONE WAY		N	N			Demonstrated Rents					Permit not finaled Permit not finaled
9020052 8227102	4864 CRESCENT HILL LN		N	N			Demonstrated Rents Demonstrated Rents					Permit not finaled Permit not finaled
32707037	3164 OAKWOOD RD 4047 SAYOMA LN		N	N			Demonstrated Rents					Permit not finaled
9115017 10508048	1654 PAMPAS LN 1081 EL CAMPO RD		N	N			Demonstrated Rents Demonstrated Rents					Permit not finaled Permit not finaled
10919125 7104031	5076 HIGHCREST DR 826 ORCHARD CT		N N	N N			Demonstrated Rents Demonstrated Rents					Manufactured Home Manufactured Home
7021043 7026107	4151 CARLSON CT 3755 LILY LN		N N	N N			Demonstrated Rents Demonstrated Rents					Manufactured Home Manufactured Home
10907186 4604185	3969 LAKEVIEW DR 6216 LADIES VALLEY RD		N N	N			Demonstrated Rents Demonstrated Rents					Manufactured Home Manufactured Home
8722016 7013111	3521 COTHRIN RANCH RD 2821 SIERRA VISTA RD		N N	N N			Demonstrated Rents Demonstrated Rents					Manufactured Home Manufactured Home
9111040 6914037	1565 LARELYN LN 2544 WHITE OAK RD		N	N N			Demonstrated Rents Demonstrated Rents					Manufactured Home Manufactured Home
7013126 7629060	2828 CARLSON DR 6220 LYNX TRL		N	N			Demonstrated Rents Demonstrated Rents					Manufactured Home Manufactured Home
10214068 10508087	1400 RIO TIERRA CT		N	N			Demonstrated Rents Demonstrated Rents					Manufactured Home Manufactured Home
31719028	4001 BARKING DOG RD 5502 MEESHA LN		N	N			Demonstrated Rents					Manufactured Home
9903017 7026138	4880 WOODLAND DR 3681 SOAP PLANT LN		N N	N			Demonstrated Rents Demonstrated Rents					Manufactured Home Manufactured Home
5153025 6910112	3518 BIG CUT RD 2122 SLEEPY HOLLOW DR		N N	N N			Demonstrated Rents Demonstrated Rents					Manufactured Home Manufactured Home
31920016 8912028	5860 GOLD LEAF LN 1250 RANCHO VISTA LANE		N N	N N			Demonstrated Rents					Manufactured Home
9416038	4123 SOTTILE LN 3180 RUNNING CREEK RD		N N	N N								
8545008 9207049	3060 GREENBROOK DR 5085 UNION MINE RD		N	N								
9802132 9243009	4625 NORTHBEND RD 6835 SODALITE ST		N N	N N								
31924056 9919043	4862 MAGGIE CT 4940 LAKESIDE DRIVE		N N	N N								
7104031 9802126	820 ORCHARD CT 4564 CEDAR RAVINE RD		N N	N								Permit not finaled Permit not finaled
961014 10518016	9610 BROCKLISS CANYON RD		N N N	N								Permit not finaled Permit not finaled
9804021	2230 BURRMAC LN 1260 ZANDONELLA RD		N N N	N								Permit not finaled Permit not finaled Permit not finaled
4627017 6155046 4182020	5251 BUCKS BAR RD 2303 GEORGIA SLIDE RD		N	N								Permit not finaled
4182029 7804017	4925 DIGGINS TRL 4781 PLEASANT VALLEY GRANGE RD		N N	N								Permit not finaled Permit not finaled
8901067 4650053	5391 THOMPSON HILL RD 5525 MEANDER LANE		N N	N N								Permit not finaled Permit not finaled
6011032 7701172	5140 MAC LEOD TRL 5000 CAMPINI WAY		N N	N N								Permit not finaled Permit not finaled
7411046 9243020	3225 MAGIC MORGAN TRL 3450 RAMALES LN		N	N								Permit not finaled Permit not finaled
8844012 4269031	6080 PROSPECTORS RD 2743 AMBER TRAIL		N	N								Permit not finaled Permit not finaled
9206058 9039022	4040 MAISY LN 3512 HIGHBURY LN		N N N	N								Permit not finaled Permit not finaled
6150017 9209053	2699 GEORGIA SLIDE RD 4983 TULLIS MINE RD		N N N	N N N								Permit not finaled Permit not finaled Permit not finaled
9209053 4816038 12357006	3047 BRAEBURN LN		N N N	N N N								Permit not finaled
12357006	9075 BRONZEWING PLACE LOT #9 9069 BRONZEWING PLACE LOT #8		N	N								
12357006 12357006	9061 BRONZEWING PLACE LOT #7 3009 WHISTLING WAY LOT #63		N N	N								
12357006 12359005	9017 BRONZEWING PLACE LOT #1		N	N								
12359005 12359005 12359005	1095 HOGARTH WAY LOT #99 1110 HOGARTH WAY LOT #20 1104 HOGARTH WAY LOT #19		N	N								
12359005 11771022 11771021	1104 HOGARTH WAY LOT #19 6541 PRIMAVERA LN LOT #108 6533 PRIMAVERA LN LOT #107		N N	N								
11771021 11771016 11771015	6533 PRIMAVERA LN LOT #107 6530 PRIMAVERA LN LOT #102 6534 PRIMAVERA LN LOT #101		N N N	N N N								
12357006 12357006	6534 PRIMAVERA LN LOT #101 3012 WHISTLING WAY LOT #147 2015 WHISTLING WAY LOT #64		N N N	N N N								
12357006	3015 WHISTLING WAY LOT #64 3006 WHISTLING LANE LOT #148		N N	N								

Unincorporated									
2019	(Jan. 1 - Dec. 31)								
12357006 12352019	9025 BRONZEWING PLACE LOT #2 730 WYETH CT LOT #211		N	N					
12347001 12352028	2582 ORSAY WAY LOT #69 707 WYETH CT LOT #220		N	N					
12351006 12347016	3242 FABRIANO WAY LOT #110		N	N					
12347012	2504 ORSAY WAY LOT #84 2524 ORSAY WAY LOT #80		N	N					
12438003 12365022	5192 PADOVA DR LOT #94 6247 WESTERN SIERRA WAY LOT #62		N	N					
11771012 11771023	6546 PRIMAVERA LN LOT #98 6545 PRIMAVERA LN LOT #109		N	N					
11771014 11771013	6538 PRIMAVERA LN LOT #100 6542 PRIMAVERA LN LOT #99		N	N					
12438022 12357006	5103 PADOVA DR LOT #113 3018 WHISTLING WAY LOT #146		N	N			1		
12357006	3024 WHISTLING WAY LOT #145		N	N					
12357006 11771025	3021 WHISTLING WAY LOT #65 6557 PRIMAVERA LN LOT #111		N	N					
11771024 11771011	6549 PRIMAVERA LN LOT #110 6550 PRIMAVERA LN LOT #97		N	N					
11771010 12436045	6554 PRIMAVERA LN LOT #96 1586 ELMORES WAY LOT #127		N N	N					
11769013	8511 AVELIN PL LOT #13		N	N					
11769012 11769011	8515 AVELIN PL LOT #12 8519 AVELIN PL LOT #11		N N	N					
11769010 11770026	8523 AVELIN PL LOT #10 7034 PISMO DR LOT #101		N N	N					
11770025 11770020	7028 PISMO DR LOT #100 7029 PISMO DR LOT #95		N	N			-		
11770019 11774607	7035 PISMO DR LOT #94		N	N			Ţ		
11774606	1087 CATALINA WAY LOT #291 1081 CATALINA WAY LOT #290		N	N					
11774605 12359005	1079 CATALINA WAY LOT #289 1101 HOGARTH WAY LOT #98		N N	N			 L		
12359005 12359005	1109 HOGARTH WAY LOT #97 1118 HOGARTH WAY LOT #21		N N	N			 F		
11769017 11769016	8536 AVELIN PL LOT #17		N	N			Ļ		
11769009	8532 AVELIN PL LOT #16 8527 AVELIN PL LOT #9		N	N			L		
11769008 11774604	8531 AVELIN PL LOT #8 1071 CATALINA WAY LOT #288		N N	N			 L	-	
11774603 11774602	1069 CATALINA WAY LOT #287 1059 CATALINA WAY LOT #286		N N	N			F		
11774601 11770028	1057 CATALINA WAY LOT #285 7046 PISMO DR LOT #103		N	N			-		
11770027	7038 PISMO DR LOT #102		N	N					
11770018 11770017	7039 PISMO DR LOT #93 7047 PISMO DR LOT #92		N N	N			 L		
12357006 12357006	3030 WHISTLING WAY LOT #144 3033 WHISTLING WAY LOT #67		N N	N			 +		
12357006 11771027	3027 WHISTLING WAY LOT #66 6569 PRIMAVERA LN LOT #113		N	N			-		
11771026	6561 PRIMAVERA LN LOT #112		N	N			L		
11771009 11771008	6558 PRIMAVERA LN LOT #95 6562 PRIMAVERA LN LOT #94	<u> </u>	N N	N			 F		
11769021 11769020	8552 AVELIN PL LOT #21 8548 AVELIN PL LOT #20		N N	N					
11769019 11770030	8544 AVELIN PL LOT #19 7058 PISMO DR LOT #105		N	N			-		
11769018	8540 AVELIN PL LOT #18		N	N					
11770029 11770016	7050 PISMO DR LOT #104 7051 PISMO DR LOT #91	<u> </u>	N N	N			 L		
11770015 12357006	7059 PISMO DR LOT #90 3036 WHISTLING WAY LOT #143		N	N					
12357006	3042 WHISTLING WAY LOT #142		N	N			t		
12357006 12357006	3048 WHISTLING WAY LOT #141 3045 WHISTLING WAY LOT #68		N N	N			t		
12436003 11769007	8125 TREVI WAY LOT #12 606 EVANS CT LOT #7		N	N			 $\left \right $		
11769006	610 EVANS CT LOT #6		N	N			ļ		
11769001	8557 AVELIN PL LOT #5 601 EVANS CT LOT #1		N	N			t		
11771028 11771007	6573 PRIMAVERA LN LOT #114 6566 PRIMAVERA LN LOT #93	<u> </u>	N N	N			 ╞		
11771006 11771005	6570 PRIMAVERA LN LOT #92 6574 PRIMAVERA LN LOT #91		N	N			F		
11770013	7071 PISMO DR LOT #88		N	N			t		
11770032 11770031	7070 PISMO DR LOT #107 7062 PISMO DR LOT #106		N N	N			 ł		
11770014 12357006	7063 PISMO DR LOT #89 551 LACENECK COURT LOT #58		N N	N			 f		
12357006	545 LACENECK COURT LOT #57		N	N			ļ		
12359005 12359005	1115 HOGARTH WAY LOT #96 1132 HOGARTH WAY LOT #23		N	N			t		
12359005 11771004	1124 HOGARTH WAY LOT #22 6578 PRIMAVERA LN LOT #90		N N	N			╞		
11771003 11771002	6586 PRIMAVERA LN LOT #89 6590 PRIMAVERA LN LOT #88		N	N			₽		
11771001	6589 PRIMAVERA LN LOT #87		N	N			t		
11770050 11770049	9048 CERRO VISTA DR LOT #125 9046 CERRO VISTA DR LOT #124		N N	N			t		
11770034 11770033	9043 CERRO VISTA DR LOT #109 9047 CERRO VISTA DR LOT #108		N N	N			\vdash		
11771039 11771038	9115 MARISOL LN LOT #125 9111 MARISOL LN LOT #124		N	N			-		
11771037	9110 MARISOL LN LOT #123		N	N					
11771036 11767032	9114 MARISOL LN LOT #122 9106 MARISOL LN LOT #32	<u> </u>	N N	N					
11769024 11769023	8564 AVELIN PL LOT #24 8560 AVELIN PL LOT #23		N N	N					
11769022	8556 AVELIN PL LOT #22		N	N			1		
12357006 12357006	575 LACENECK COURT LOT #62 565 LACENECK COURT LOT #61		N N	N			 L		
12357007 12357007	3077 WHISTLING WAY LOT #72 3071 WHISTLING WAY LOT #71		N N	N			\vdash		
12357007 12357007 11770035	3065 WHISTLING WAY LOT #70 9039 CERRO VISTA DR LOT #110		N	N					
12357007	1128 SENEGAL WAY LOT #110		N	N			t		
12357007 12357007	1125 SENEGAL WAY LOT #105 1143 SENEGAL WAY LOT #108		N N	N			+		
12357007 12334008	1137 SENEGAL WAY LOT #107 7535 SANGIOVESE DR		N	N			ł		
12438026	1004 BELFIORE CT LOT #117		N	N			+		
11879007 12436035	6016 LOUIS WAY LOT #7 4040 TEVERE PL LOT #74		N N	N			 $\frac{1}{2}$		
12438045 11504016	1001 BELFIORI COURT LOT #115 4720 HOLLIDAY LANE LOT #110		N	N			F		
11504016	4714 HOLLIDAY LN LOT #109		N	N			L		
11504016 11504016	4710 HOLLIDAY LN LOT #108 933 MERRIL COURT LOT #19		N	N					
11504016 11771041	941 MERRIL COURT LOT #18 9127 MARISOL LN LOT #127		N	N			 -		
11770054	7086 PISMO DR LOT #129 7082 PISMO DR LOT #128		N	N					
11770050	LUDZ FIOWU UK LUT #128			N		1			
11770053 12357006	759 MINDORO COURT LOT #45		N						
11770053			N N	N N N					

2019	(Jan. 1 - Dec. 31)]				
11770039	9019 CERRO VISTA DR LOT #114		N	N		Permit not fi
11770058 11770057	7106 PISMO DR LOT #133 7102 PISMO DR LOT #132		N N	N N		Permit not fir Permit not fir
11770056 11770055	7094 PISMO DR LOT #131 7090 PISMO DR LOT #130		N N	N N		Permit not fir Permit not fir
11504016 11504016	947 MERRILL COURT LOT #17 951 MERRILL COURT LOT #16		N N	N N		Permit not fi Permit not fi
11504016 11504016	938 MERRILL COURT LOT #7 934 MERRILL COURT LOT #6		N N	N N		Permit not fi Permit not fi
11771054 11771053	8939 EL CIELO LN LOT #140 8935 EL CIELO LN LOT #139		N	N N		Permit not fi Permit not fi
11771052 11771051	8931 EL CIELO LN LOT #138 8927 EL CIELO LN LOT #137		N N	N N		Permit not fi Permit not fi
11771029 12359005	9142 MARISOL LN LOT #115 1150 HOGARTH WAY LOT #26		N	N N		Permit not fi Permit not fi
12359005 12359005	1144 HOGARTH WAY LOT #25 1141 HOGARTH WAY LOT #92		N	N		Permit not fi Permit not fi
12359005 12359005	910 HOGARTH COURT LOT #28 902 HOGARTH COURT LOT #27		N	N		Permit not fi Permit not fi
11771050	8923 EL CIELO LN LOT #136 8919 EL CIELO LN LOT #135		N	N		Permit not fir Permit not fir
11771044 11771043	8916 EL CIELO LN LOT #130 8920 EL CIELO LN LOT #129		N N	N N		Permit not fi Permit not fi
11771042 11770044	8924 EL CIELO LN LOT #128 9018 CERRO VISTA DR LOT #119		N	N N		Permit not fi Permit not fi
11770043 11770042	9014 CERRO VISTA DR LOT #118 9010 CERRO VISTA DR LOT #117		N	N		Permit not fi Permit not fi
12357006	774 MINDORO CT LOT #53 780 MINDORO CT LOT #52		N	N		Permit not fi Permit not fi
12357006	777 MINDORO CT LOT #48 768 MINDORO CT LOT #54		N	N		Permit not fir Permit not fir
12357006 12357006	771 MINDORO CT LOT #47 765 MINDORO CT LOT #46		N	N		Permit not fir Permit not fir
11504016 11504016	957 MERRILL COURT LOT #15 965 MERRILL COURT LOT #14		N	N		Permit not fi Permit not fi
11504016 11504016	971 MERRILL COURT LOT #13 976 MERRILL COURT LOT #8		N	N		Permit not fi Permit not fi
12357007 12357007	1113 SENEGAL WAY LOT #103 1109 SENEGAL WAY LOT #102		N	N		Permit not fi Permit not fi
12357007 12357007 8363014	1103 SENEGAL WAY LOT #102 1101 SENEGAL WAY LOT #101 617 JARDIN CT LOT #107		N N	N		Permit not fi
8363013 8363004	623 JARDIN CT LOT #106 626 JARDIN CT LOT #97		N	N		Permit not fir Permit not fir
8363003 11774118	620 JARDIN CT LOT #96 6981 PISMO DR LOT #205		N	N		Permit not fir Permit not fir
11774110 11774117 11774116	6973 PISMO DR LOT #203 6971 PISMO DR LOT #204		N	N		Permit not fill Permit not fill
11774115 11774122	6965 PISMO DR LOT #202 6995 PISMO DR LOT #209		N	N		Permit not fil Permit not fil
11774122 11774121 11774120	6993 PISMO DR LOT #209 6993 PISMO DR LOT #208 6987 PISMO DR LOT #207		N	N		Permit not fill Permit not fill
11774120 11774119 12357007	6983 PISMO DR LOT #207 6983 PISMO DR LOT #206 4078 ZENAIDA WAY LOT #121		N	N		Permit not fi Permit not fi
12357007	1097 SENEGAL WAY LOT #100		N	N		Permit not fi Permit not fi
12357007 11774309 11774308	1091 SENEGAL WAY LOT #99 3042 MADRID DR LOT #239 3044 MADRID DR LOT #238		N	N		Permit not fill Permit not fill
11774214 11774213	3044 MADRID DR LOT #238 3045 MADRID DR LOT #223 3043 MADRID DR LOT #222		N	N		Permit not fi Permit not fi
11774311	3036 MADRID DR LOT #241		N N	N N N		Permit not fir Permit not fir
11774310 11774212	3038 MADRID DR LOT #240 3039 MADRID DR LOT #221		N	N N		Permit not fill Permit not fill Permit not fill
11774211 12359005	3035 MADRID DR LOT #220 917 HOGARTH COURT LOT #31		N N	N N		Permit not fi Permit not fi Permit not fi
12359005 12359005 12357007	926 HOGARTH COURT LOT #30 916 HOGARTH COURT LOT #29 4084 ZENAIDA WAY LOT #120		N	N		Permit not fill Permit not fill
12357007 12357007 12357007	4084 2ENAIDA WAY LOT #120 4090 ZENAIDA WAY LOT #119 4091 ZENAIDA WAY LOT #113		N	N		Permit not fi Permit not fi
12357007 12357007 12357007	1085 SENEGAL WAY LOT #113 1079 SENEGAL WAY LOT #98		N	N		Permit not fir
12357007	1075 SENEGAL WAY LOT #96		N	N		Permit not fi Permit not fi
12359005 12359005	1228 VAN GOGH DRIVE LOT #34 1222 VAN GOGH DRIVE LOT #33		N	N		Permit not fill Permit not fill
12359005 11774515	911 HOGARTH WAY LOT #32 1110 CATALINA WAY LOT #279		N N	N N		Permit not fill Permit not fill Permit not fill
11774514 11774513	2913 CALYPSO CIR LOT #278 2907 CALYPSO CIR LOT #277		N	N N		Permit not fi
11774512 11774305	2905 CALYPSO CIR LOT #276 3056 MADRID DR LOT #235		N	N N		Permit not fil Permit not fil
11774304 11774218	3058 MADRID DR LOT #234 3059 MADRID DR LOT #227		N	N		Permit not fil Permit not fil
11774217 11774307	3057 MADRID DR LOT #226 3050 MADRID DR LOT #237		N	N		Permit not fil Permit not fil
11774306 11774216	3052 MADRID DR LOT #236 3051 MADRID DR LOT #225		N N	N N		Permit not fi
11774215 11774114	3049 MADRID DR LOT #224 6963 PISMO DR LOT #201		N N	N N		Permit not fir Permit not fir
11774113 11774112	6955 PISMO DR LOT #200 6953 PISMO DR LOT #199		N	N		Permit not fil Permit not fil
11504016 11504016	977 MERRILL COURT LOT #12 981 MERRILL COURT LOT #11		N	N		Permit not fil Permit not fil
11504016 11504016	985 MERRILL COURT LOT #10 980 MERRILL COURT LOT #9		N	N		Permit not fil Permit not fil
12357006 12357006	784 MINDORO COURT LOT #51 790 MINDORO COURT LOT #50		N	N		Permit not fil Permit not fil
12357006 11877002	781 MINDORO COURT LOT #49 346 EAGLE CREEK COURT LOT #7		N	N		Permit not fil Permit not fil
11771045 12007002	8912 EL CIELO LN LOT #131 1329 SENECA CIRCLE LOT #55		N	N		Permit not fir
12007002 12007002	1335 SENECA CIRCLE LOT #54 1341 SENECA CIRCLE LOT #53		N N	N N		Permit not fi
12007002 12357007	1347 SENECA CIRCLE LOT #52 4094 ZENAIDA WAY LOT #118		N N	N N		Permit not fir Permit not fir
12357007 12357007	4101 ZENAIDA WAY LOT #115 4095 ZENAIDA WAY LOT #114		N N	N N		Permit not fi Permit not fi
11774511 11774510	3023 MADRID DR LOT #275 3019 MADRID DR LOT #274		N N	N N		Permit not fi Permit not fi
11774502 11774501	3022 MADRID DR LOT #266 3024 MADRID DR LOT #265		N N	N		Permit not fi Permit not fi
11774303 11774302	3064 MADRID DR LOT #233 3066 MADRID DR LOT #232		N N	N		Permit not fi Permit not fi
11774301 11774221	3070 MADRID DR LOT #231 3069 MADRID DR LOT #230		N	N		 Permit not fi Permit not fi
11774220	3065 MADRID DR LOT #229 3063 MADRID DR LOT #228		N	N		Permit not fi Permit not fi
12359005 12359005	1248 VAN GOGH DRIVE LOT #37 1242 VAN GOGH DRIVE LOT #36		N	N		Permit not fir Permit not fir
12359005 3642115	1236 VAN GOGH DRIVE LOT #35 2823 SANTA CLAUS DR		N	N		Permit not fil Permit not fil
12633002 12042227	1171 LOMOND DR LOT #2 3648 ROBLE CT		N	N		Permit not fi Permit not fi
8533202 12366020	6299 LOG CABIN LN 5218 DA VINCI DR		N	N		Permit not fil Permit not fil
			N	N	 1	Permit not fi

20-0314 A 74 of 85

12366006 S 127601 7 7006383 2 12080016 2 33524610 2 33524610 2 33524610 2 33524610 2 33524610 2 33524610 2 33524611 2 9333007 3 12336019 3 32429415 1 9525005 44 7041032 3 8703080 8 1243044 2 12412053 3 3251700 2 326120 4 4120503 3 326120 4 40320602 4 40320602 4 40320602 4 43264006 11 12366002 2 3320407 11 13475407 11 13475407 11 1413902 5 <tr< th=""><th>1341 SILVER DOVE WAY 1347 SILVER DOVE WAY 1367 DA VINCI DR 1367 DA VINCI DR 1360 CERCIS CT 1260 CERCIS CT 1276 WIA FIORI 2429 BUTZEN RD 1276 DELAWARE ST 3386 MOREL WAY 1276 DELAWARE ST 3386 MOREL WAY 1270 DUTINE CIN 3391 MORACHE AND 330 MO RANCH RD 3312 GOARACHE RD 3121 GARACHE ANE 2363 OUT SHITNEE CN 200 DA VINCI DR 218 SOUTH SHINGLE RD 2003 ST STEPLE CHASE DR 2018 DETENLE NAR 218 SMIRAL ST 448 GOALWY CT 2260 A VINCI DR 2361 A VINCI DR 2362 A VINCI DR 2363 A VINCI DR 2364 HOLDON CANYON 237 HOROSPECTOR TRL 2363 DA VINCI DR 2364 DA VINCI DR 2364 DA VINCI DR 2367 A VINCI DR 2368 DA VINCI DR 2369 DA VINCI DR 2360 A VINCI DR 2367 A VINCI DR 2367 A VIN</th><th>N N N N N N N N N N N N N N N N N N N</th><th>N N N N N N N N N N N N N N N N N N N</th><th></th><th></th><th></th><th></th><th>Permit not finaled Permit not finaled</th></tr<>	1341 SILVER DOVE WAY 1347 SILVER DOVE WAY 1367 DA VINCI DR 1367 DA VINCI DR 1360 CERCIS CT 1260 CERCIS CT 1276 WIA FIORI 2429 BUTZEN RD 1276 DELAWARE ST 3386 MOREL WAY 1276 DELAWARE ST 3386 MOREL WAY 1270 DUTINE CIN 3391 MORACHE AND 330 MO RANCH RD 3312 GOARACHE RD 3121 GARACHE ANE 2363 OUT SHITNEE CN 200 DA VINCI DR 218 SOUTH SHINGLE RD 2003 ST STEPLE CHASE DR 2018 DETENLE NAR 218 SMIRAL ST 448 GOALWY CT 2260 A VINCI DR 2361 A VINCI DR 2362 A VINCI DR 2363 A VINCI DR 2364 HOLDON CANYON 237 HOROSPECTOR TRL 2363 DA VINCI DR 2364 DA VINCI DR 2364 DA VINCI DR 2367 A VINCI DR 2368 DA VINCI DR 2369 DA VINCI DR 2360 A VINCI DR 2367 A VINCI DR 2367 A VIN	N N N N N N N N N N N N N N N N N N N	N N N N N N N N N N N N N N N N N N N					Permit not finaled Permit not finaled
927051 7 700353 2 12060016 22 3324513 21 334213 31 3234213 33 333007 7 8310121 9 342415 11 9525005 4 9625005 4 9704080 8 8703080 8 12615341 11 3252139 21 9238002 4 403080 4 12616133 11 3254090 2 93380424 5 4800304 4 9238002 4 8004701 11 12546133 11 3264080 24 93380424 5 48014705 31 13254608 2 333011 4 911005 11 124596002 5 3475407 11	7126 STACY LN 7126 STACY LN 7126 STACY LN 7126 STACY LN 7269 UNFER DN 72769 UNFER DN 72769 UNFER DN 72769 UNFER DN 72769 UNFER DN 7276 UNFER DN 7276 UNFER DN 7276 STACHAR DN	N N N N N N N N N N N N N N N N N N N	N N N N N N N N N N N N N N N N N N N					Permit not finaled Permit not finaled
7006383 22 1200016 21 3324610 22 3324610 22 3324313 11 3254610 22 3332313 11 3254610 22 3333007 7 8310121 3 3429415 11 9635005 44 701032 3 8703060 24 12813044 21 12412053 33 19970167 7 12516133 11 12361022 55 3384124 55 3384124 55 3384124 55 9010005 11 3524006 22 633201 44 4612168 32 8006101 11 3236002 24 633201 4 412126802 33 3330407 11 112366002 23 <	2190 CERCIS CT 2780 VA FIORI 2429 BUTZEN RD 2429 BUTZEN RD 2429 BUTZEN RD 2429 BUTZEN RD 2429 BUTZEN RD 2400 NUTKE CI N 2400 NUTKE CI N 2500 DA VINC DR 219 AACHE AVE 219 AACHE AVE 219 AACHE AVE 219 BOR ACHE RD 3126 SOUTH SHINGLE RD 200 SPYGLAS DR 217 BORDEAUX DR 200 SPYGLAS DR 218 DINNE CONVON 220 A VINCI DR 230 A VENTOWN RD 320	N N N N N N N N N N N N N N N N N N N	N N N N N N N N N N N N N N N N N N N					Permit not linaled Permit not linaled
3524610 22 3624313 11 32524024 33 12306019 25 32429415 11 3252605 44 32429415 11 3252605 44 32429415 11 3252605 44 1213944 22 32429415 11 1243032 33 8703080 24 124310344 22 12442053 33 10947016 7 12556133 11 10947016 7 12556133 11 10947016 7 12556133 11 10947016 7 12556133 11 12456133 11 125660 22 3384124 55 3384124 55 338415 348415 348415 3484555 34845555 3484555555	2429 BUTZEN RD 2429 BUTZEN RD 2420 DELWARE ST 3386 MOREL WAY 2300 AUTIKE OLN 3386 MOREL WAY 2300 AUTIKE OLN 2300 AUTIKE OLN 2300 AUTIKE OLN 2300 AUTIKE DR 2300 AUTIKE AUTIKE 3300 AUTIKE AUTIKE 2300 AUTIKE AUTIKE 3300 AUTIKE AUTIKE 3300 AUTIKE AUTIKE 3300 AUT	N N N N N N N N N N N N N N N N N N N	N N N N N N N N N N N N N N N N N N N					Permit not finaled Permit not finaled
2254024 3:3 9333007 77 8310121 3-9 12286019 55 3429415 11 9552005 34 7741052 3 87703060 87 12156133 11 1947016 77 12516133 11 1325103044 22 90038020 45 4400234 44 42026334 44 421268 33 3354426 52 3334124 55 3334124 55 3334124 55 3334124 55 3334124 55 3354000 24 4402034 4 8006101 11 3354006 22 6332011 4 911005 11 3475407 11 13475407 11 3465406 12 3465407 13	3386 MOREL WAY 2020 NUTKEE LN 3336 MUANAR CT 3336 MUANAR CT 1218 APACHE AVE 1228 APACHE AVE 1228 APACHE AVE 1239 APACHE AVE 1239 APACHE AVE 1239 APACHE AVE 1230 APACHE AVE 1330 APACHE AVE 1340 APACHE AVE 13	N N N N N N N N N N N N N N N N N N N	N N N N N N N N N N N N N N N N N N N					Permit not finaled Permit not finaled
9333007 77 7 93310121 3 3 12366019 55 3429415 11 9625005 4 4 7201032 3 8703980 8 12813023 3 8703980 8 128142053 53 10947016 3 124142053 53 10947016 3 124142053 53 10947016 3 12516133 11 12516133 11 1251613 11 125161	343 MAJAR CT 2340 PA VINCI DR 1218 APACHE AVE 1218 APACHE AVE 1218 APACHE AVE 1218 APACHE AVE 1328 SOUTH SHINGLE RD 1328 SOUTH SHINGLE RD 1328 SOUTH SHINGLE RD 1328 SOUTH SHINGLE RD 1329 STEEPLE CHASE DR 1330 SELWYOOD CT 1216 MINAL ST 1466 GALAXY CT 1226 MINAL ST 1466 GALAXY CT 1232 AV INCI DR 2320 AV VINCI DR 2320 AV VINCI DR 2320 AV VINCI DR 2320 AV VINCI DR 1481 MINNICONJOU DR 1498 MINNIC SHOULD ND 1217 BROSPECTOR TRL 1226 DA VINCI DR 1520 LARELYN LN 1520 LARELYN LN 1520 LARELYN LN 1520 LARELYN LN 1520 LARELYN LN 1530 LARELYN LN	N N N N N N N N N N N N N N N N N N N	N N N N N N N N N N N N N N N N N N N					Permit not finaled Permit not finaled
1236019 St 2000 St 200	2300 DA VINCI DR 2300 DA VINCI DR 2303 CMO RANCH RD 2319 CHASEN DR 2319 CHASEN DR 2319 CHASEN DR 2319 CHASEN DR 2316 SOUTH SHINGLE RD 2305 DR 2315 BORDEAUX DR 2305 ST BORDEAUX DR 2305 ST BORDEAUX DR 2305 DR 2315 CHASE DR 1306 ELMWOOD CT 2316 JNINAL ST 2405 CHASEN CONCOUNCE 2405 AUNICI DR 2405 AUNICI DR 2405 AUNICI DR 2405 AUNICI DR 2405 AUNICI DR 2405 AUNICI DR 2419 BUTZEN RD 2530 CANFOL DR 1530 LARELYN LN 1530 LARELYN LN 1530 ELESECH DR 1530 LAREL BEACH DR 1540 FFBEL BEACH DR 155	N N N N N N N N N N N N N N N N N N N	N N N N N N N N N N N N N N N N N N N					Permit not finaled Permit not finaled
9825005 44 7011032 33 8703980 8 12813044 21 12412053 33 10347018 33 10347018 37 12516133 11 32612309 24 9030020 44 12366022 3384124 4802034 44 4812168 33 8006101 11 133260022 55 93304124 54 48014706 11 12386002 25 93304170 11 12380002 55 9111005 11 1238002 57 3304070 11 1510206 7 3465406 13 8807047 13 8807047 13 8807047 13 8807047 14 1515210 7 12627114 33 338316 <t< td=""><td>3333 GMO RANCH RD 3310 CHASEN DR 3110 CHASEN DR 3126 SOLTH SHINGLE RD 3208 SPYGLASS DR 3215 BORDEAUX DR 3216 SHINALST 4460 HINDER CANYON 3240 AVINCI DR 3250 AVINCI DR 3250 AVINCI DR 3250 AVINCI DR 3250 LARELYN LN 1827 CRYSTAL AUR OR 3264 PUIO CT 3360 FEBBLE BEACH DR 3114 BIOHTAVE 3140 AVIE 3140 AV</td><td>N N N N N N N N N N N N N N N N N N N</td><td>N N N N N N N N N N N N N N N N N N N</td><td></td><td></td><td></td><td></td><td>Permit not finaled Permit not finaled</td></t<>	3333 GMO RANCH RD 3310 CHASEN DR 3110 CHASEN DR 3126 SOLTH SHINGLE RD 3208 SPYGLASS DR 3215 BORDEAUX DR 3216 SHINALST 4460 HINDER CANYON 3240 AVINCI DR 3250 AVINCI DR 3250 AVINCI DR 3250 AVINCI DR 3250 LARELYN LN 1827 CRYSTAL AUR OR 3264 PUIO CT 3360 FEBBLE BEACH DR 3114 BIOHTAVE 3140 AVIE 3140 AV	N N N N N N N N N N N N N N N N N N N	N N N N N N N N N N N N N N N N N N N					Permit not finaled Permit not finaled
7041032 3' 8703080 8' 12813044 22 12412053 33 10947016 7' 12516133 11 3251399 29 9039020 4 4280023 53 3384124 54 4800234 4 4812168 33 800610 12 30364124 54 800610 12 8036101 12 32364125 54 800610 12 8036101 12 1246002 55 33474767 11 12413019 24 3364506 12 3476407 11 11510206 7 3465406 12 3465407 13 8807047 13 8807047 13 1515200 7 1515200 7 12827114 14	1910 CHASEN DR 1910 CHASEN DR 2000 SPYGLASS DR 2010 SPYGLASS DR 2015 BORDEAUX DR 2016 DREALX DR 2018 CHASEN CHASEN 2018 CHASEN CHASEN 2018 CHASEN CHASEN 2018 CHASEN CHASEN 2019 CHASEN CHASEN 2019 CHASEN CHASEN 2010 CHASEN CHASEN 2011 CHASEN CHASEN 2012 CHASEN CHASEN 2013 CHASEN CHASEN 2014 CHASEN CHASEN 2015 CHASEN CHASEN 2015 CHASEN CHASEN 2016 CHASEN CHASEN 2017 C	N N N N N N N N N N N N N N N N N N N	N N N N N N N N N N N N N N N N N N N					Permit not finaled Permit not finaled
12613044 22 1241053 33 1947016 77 12516133 11 33521399 23 9039020 44 1286022 55 3384124 54 4809034 44 4812168 33 8006101 12 8006101 12 8006101 12 8006101 12 1236002 52 911005 12 3344707 11 12413019 24 330407 12 3475407 11 1510206 5 3465406 13 8807047 13 8807047 16 1515200 7 1515200 7 1262714 3363116	2000 SPYGLASS DR 2016 SDR 2014 DR 2018 SDR 2014 DR 2018 SDR 2014 DR 2165 MINAL ST 2165 MINAL ST 2165 MINAL ST 2458 KORU ST 4456 GALAYY CT 2450 A VINCI DR 2450 A VINCI DR 2450 A VINCI DR 2419 BUTZEN RD 2419 BUTZEN RD 2419 SUTZEN RD 2420 SURCE DR 2350 A VINCI DR 1520 LARELYN LN 1520 LARELYN LN 1520 LARELYN LN 1520 CH RD 245 PLO CT 154 FINCI DR 245 PLO CT 154 FINCI DR 254 PLO CT 154 FINCI DR 254 PLO CT 356 PEBBLE BEACH DR 116 EIGHTH AVE 5164 FINCI RD 256 OLYMPUS DR	N N N N N N N N N N N N N N N N N N N	N N N N N N N N N N N N N N N N N N N					Permit not finaled Permit not finaled
10947016 77 12516133 11 33521309 24 9038302 44 12366022 55 3384124 54 4809034 44 4812168 33 8006101 12 3534202 5 8005101 42 833201 44 8014706 2 811026 2 9111025 12 3474607 11 1510206 7 3465406 13 8807047 65 3465405 11 8807047 13 8807047 13 9155210 7 12625214 3363116	7099 STEEPLE CHASE DR 1098 ELM/OOD CT 2116 SIMAJ. ST 4216 SUAJY CT 5242 DA VINCI DR 5242 DA VINCI DR 5242 DA VINCI DR 5242 DA VINCI DR 5249 SUTONN RD 5200 NAVEVTOWN RD 5210 SUTONNOU DR 5211 SUTONNOU DR 5210 SUTON TRL 522 DA VINCI DR 520 LARELYN LM 520 CHASELYN LM 520 FRSTAL AR DR 526 PEBBLE BEACH DR 5164 FINE RIDGE CT 5164 FINE RIDGE CT 5460 CL/MPU SD R	N N N N N N N N N N N N N N N N N N N	N N N N N N N N N N N N N N N N N N N					Permit not finaled Permit not finaled Permit not finaled Permit not finaled Permit not finaled Permit not finaled Permit not finaled
12516133 11 1 3521309 21 90038020 44 12366022 55 3384124 55 4480222 55 3384124 55 4480234 44 412168 23 48006101 11 3524008 22 633001 44 8014706 12 123366002 52 9111005 11 13475407 11 124313019 22 3330407 12 1510206 77 4175102 57 4175102 57 3465406 11 1515120 77 1262714 3 38807047 15	138 ELWWOOD CT 136 MINAL ST 1465 GALAXY CT 1465 GALAXY CT 1465 GALAXY CT 1465 GALAXY CT 1460 CALAXY CT 1470 EXTONNO DR 1470 EXTONNO DR 1470 EXTONNO DR 1470 EXTONNO DR 1470 EXTONNO DR 1470 EXTONNO DR 1470 CALAX AND R 1470 CALAX AND R	N N N N N N N N N N N N N N	N N N N N N N N N N					Permit not finaled Permit not finaled Permit not finaled Permit not finaled Permit not finaled
9003820 44 12366022 55 3384124 55 4009034 44 4812168 32 8006101 11 3524005 22 83301 44 8112168 32 93524005 22 9330407 11 12336002 23 9111005 11 1243019 22 3330407 11 1510206 77 4175102 57 3465406 11 8807047 63 1515210 77 1265201 71 12627114 32 3363116 11	4465 GALAXY CT 4465 GALAXY CT 548 KORU ST 401 HIDDEN CANYON 3209 NEWTOWN RD 3209 NEWTOWN RD 3219 BUTTEN RD 400 COLOMA HEIGHTS RD 400 COLOMA HEIGHTS RD 3250 LARELYN LN 1827 CRYSTAL AIR OR 1827 CRYSTAL AIR OR 1827 CRYSTAL AIR OR 1826 PLOICT 118 EIGHTH AVE 5194 PINE RIDGE CT 5194 PINE RIDGE CT 5800 CLMPRUS DR	N N N N N N N N N N N N N	N N N N N N N N N N					Permit not finaled Permit not finaled Permit not finaled Permit not finaled
384124 - 5-5 408030-4 44 480803-4 44 812168 - 33 8006101 11 3326408 - 24 633201 - 44 8014705 - 11 12336602 - 25 9111005 - 11 3375407 - 11 12433019 - 24 3330407 - 11 1512026 - 7 4175102 - 57 4175102 - 57 4175102 - 57 3465405 - 11 8217401 - 33 8807047 - 63 1515210 - 7 1262714 - 3 336316 - 11	548 KORU ST 404 THIDDEN CANYON 3209 NEWTOWN RD 3209 NEWTOWN RD 181 MINNICONJOU DR 2419 BUTZEN RD 105 COLOMA HEIGHTS RD 1275 PROSPECTOR TRL 5225 DA VINCI DR 1255 COLSPECTOR TRL 520 LARELYN LN 1827 CRYSTAL AIR OR 454 PLUC CT 3369 FEBBLE BEACH DR 711 BEIGHTH AVE 5154 PHINE RIDGE CT 3540 CHARDES DR	N N N N N N N N N N N	N N N N N N N N N					Permit not finaled Permit not finaled
4808034 44 4812168 33 8006101 11 13 3534090 22 46332011 44 80147005 11 12386002 55 9111005 11 3475407 11 151420607 11 15142067 11 1516206 71 4175102 5 3465406 11 8217401 39 8807047 61 51515210 7 7 12652714 4 3368316 11	4401 HIDDEN CANYON 2009 NEWTOWN RD 1861 MINNICONJOU DR 2419 BLITZEN RD 040 COLOMA HEIGHTS RD 1275 PROSPECTOR TRL 1275 PROSPECTOR TRL 2520 LARELYN LN 1820 CH TR 1520 LARELYN LN 1820 FEBLE BEACH DR 245 PLIO CT 1309 FEBLE BEACH DR 2119 FIGHTH AVE 15149 FINE RIDGE CT 1580 OSAGE CIR 2660 CL/MPUS DR	N N N N N N N N N	N N N N N N					
B006101 11 3524060 22 6332011 44 8014706 12 12366002 55 911005 11 12436002 55 911005 11 12413019 22 3330407 11 1610206 71 3465405 11 8807047 61 1515210 77 12627114 32 3363116 11	1881 MININICONJOU DR 1891 AIMINICONJOU DR 400 COLOMA HEIGHTS RD 400 COLOMA HEIGHTS RD 1275 PROSPECTOR TRL 2250 AVINCI DR 1520 LARELYN LN 1520 LARELYN LN 245 PLIOCT 330 PEBBLE BEACH DR 7118 EIGHTH AVE 5134 PINE RIDGE CT 380 OSAGE CIR 9669 CAMBRIDGE RD 560 OLYMPUS DR	N N N N N N N N N	N N N N N				1	Permit not finaled
B33201 44 B014706 11 12366002 55 9111005 11 3375407 11 121330107 12 3330407 11 1510206 7 3465406 11 8807047 61 1515210 7 1565210 7 12652714 33 335316 11	400 COLOMA HEIGHTS RD 1275 PROSPECTOR TRL 5236 DA VINCI DR 5230 LARELYN LN 5260 LARELYN LN 5267 CRYSTAL AIR DR 526 PLOT 1389 FEBBLE BEACH DR 5119 FINE BLOGE CT 1380 OSAGE CIR 5600 CLYMPUS DR	N N N N N	N N N N					Permit not finaled
8014706 11.1 12366002 55 9111005 11 3475407 11 12431019 22 3330407 12 1510206 17 14175102 57 3465406 11 8217401 33 8807047 67 1515210 7 125210 7 12627114 3363116	1275 PROSPECTOR TRL 2250 AV INFO DR 1520 LARRELYN LN 1520 LARRELYN LN 1520 LARD RA 245 FLIO CT 1366 PEBBLE BEACH DR 116 EIGHTH AVE 116 EIGHTH	N N N N	N N N					Permit not finaled Permit not finaled
9111005 11 3475407 11 12413019 24 3330407 12 1510206 77 4175102 55 3465406 11 8217401 33 8807047 66 1515210 77 12627114 42 33663116 11	1520 LARELYN LN 1527 CRYSTAL AIR DR 245 FULO CT 1366 PEBBLE BEACH DR 118 EIGHTH AVE 5194 FINE RIDGE CT 1589 CAMBRIDGE CIR 3669 CAMBRIDGE RD 3660 OLYMPUS DR	N N N	N	1				Permit not finaled Permit not finaled
12413019 24 3330407 15 1510206 77 4175102 55 3465406 116 8217401 33 8807047 66 1515210 77 12627114 42 3365116 11	245 PLIO CT 1396 PEBBLE BEACH DR 1718 EIGHTH AVE 5194 PINE RIDGE CT 1838 OSAGE CIR 8669 CAMBRIDGE RD 36760 OLYMPUS DR	N	N					Permit not finaled
3330407 11 1510206 7' 4175102 5' 3465406 11 8217401 36 8807047 6' 1515210 7' 12627114 4' 3363116 11	1396 PEBBLE BEACH DR 7118 EIGHTH AVE 5194 PINE RIDGE CT 1838 OSAGE CIR 3696 CAMBRIDGE RD 6760 OLYMPUS DR	N	N					Permit not finaled Permit not finaled
4175102 5 3465406 118 8217401 38 8807047 67 1515210 77 12627114 44 3363116 16	5194 PINE RIDGE CT 1838 OSAGE CIR 3669 CAMBRIDGE RD 6760 OLYMPUS DR	NI.	N					Permit not finaled
8217401 36 8807047 67 1515210 7 ⁻¹ 12627114 42 3363116 16	3669 CAMBRIDGE RD 6760 OLYMPUS DR	N	N					Permit not finaled Permit not finaled
8807047 67 1515210 7 12627114 42 3363116 16	6760 OLYMPUS DR	N	N			 		 Permit not finaled Permit not finaled
12627114 42 3363116 16	INS NINTEAVE	N	N					Permit not finaled
3363116 16	4204 KILT CIR	N	N		 	 		Permit not finaled Permit not finaled
	1651 HEKPA DR 504 KORU ST	N	N			 		 Permit not finaled Permit not finaled
3234206 21	211 GLENMORE WAY	N	N					Permit not finaled
8106212 14	3421 SANTOS CT 1464 CRYSTAL AIR DR	N	N		 	 		Permit not finaled Permit not finaled
8410011 72	7285 MOSQUITO RD 162 GUADALUPE DR	N	N			 		 Permit not finaled Permit not finaled
8219309 28	2867 GLADSTONE LN	N	N					 Permit not finaled Permit not finaled
10522051 E	2404 WASABE DR EAST EL LARGO DR	N	N					Permit not finaled
	5590 GARDEN VALLEY RD 1179 TOMAHAWK LN	N	N					Permit not finaled Permit not finaled
8317203 31	3161 BONANZA DR	N	N					Permit not finaled
	1748 SAPONI ST 4200 SOARING HAWK LN	N	N					Permit not finaled Permit not finaled
2573407 23	2387 SIERRA HOUSE TRAIL 4271 MARBLE RIDGE RD	N	N					Permit not finaled Permit not finaled
4189111 73	7318 SOUTH VIEW DR	N	N					Permit not finaled
	1857 HAIDAS CIR 4432 BENTON WAY	N	N					Permit not finaled Permit not finaled
10932046 49	4984 BARNETT RANCH RD	N	N					Permit not finaled Permit not finaled
3381305 12	5350 GRASSY RUN RD 1278 BOREN WAY	N	N					Permit not finaled
	1593 IROQUOIS CIR 1897 SUSQUEHANA DR	N	N					Permit not finaled Permit not finaled
12329008 39	3924 GREENVIEW DR	N	N					Permit not finaled Permit not finaled
2574315 19	7153 STATE HWY 89 1955 HIGH MEADOW TRL	N	N					Permit not finaled
	5121 DA VINCI DR 2980 HASSLER RD	N	N					Permit not finaled Permit not finaled
4172107 52	5263 GOLDEN ASPEN DR	N	N					Permit not finaled Permit not finaled
8515103 29	226 ROSCOMMON CT 2971 SWANSBORO RD	N	N					Permit not finaled
	2901 COUNTRY CLUB DR 3500 FOUR SPRINGS RD	N	N					Permit not finaled Permit not finaled
7013122 41	4130 CARLSON CT 2019 BOGUS POINT CT	N	N					Permit not finaled Permit not finaled
12041104 33	3304 BEATTY DR	N	N					Permit not finaled
	1783 LAKEHILLS DR 3750 NORTH CANYON RD	N	N					Permit not finaled Permit not finaled
	3102 SQUIRREL HOLLOW 2950 LAWYER DR	N	N					Permit not finaled Permit not finaled
7211312 17	1730 DEADWOOD CT	N	N					Permit not finaled
	3519 ROSEBUD 7076 Shinn Ranch Road	N	N					Permit not finaled Permit not finaled
10451031 11	110 OPUS ONE CT 2366 HIGHLANDS DR	N	N		 	 		 Permit not finaled Permit not finaled
10523039 13	1325 LOWER LAKE CT	N	N	ļ				Permit not finaled
8527405 31	601 THALASSA CT 3192 BUCKEYE CT	N	N		 	 		Permit not finaled Permit not finaled
4681012 31	3137 BIG OAK CT 543 COCHISE CIR	N	N			 		 Permit not finaled Permit not finaled
8317308 32	3217 BOEING RD	N	N					Permit not finaled
9015103 42	3216 CHASEN DR 4293 LORRAIN ST	N	N		 	 		Permit not finaled Permit not finaled
9015104 42	4285 LORRAIN STREET 5005 DA VINCI DR	N	N		 	 		 Permit not finaled Permit not finaled
12329002 38	3840 GREENVIEW DR	N	N					Permit not finaled
10205007 11	4050 BLACKHAWK LN 1111 OLD NEUMANN RD	N	N		 	 		Permit not finaled Permit not finaled
	5611 HOLLOW LN 4647 JENKINSON CIR	N	N		 	 		 Permit not finaled Permit not finaled
9602098 31	3121 TEXAS HILL RD	N	N					Permit not finaled
12424009 28	2791 VIA FIORI 2841 CAPETANIOS DR	N	N		 	 		Permit not finaled Permit not finaled
1610131 85	8581 ALICE LN 2120 LOST LN	N	N		 	 		 Permit not finaled Permit not finaled
6246010 34	3495 MOSSWOOD RD	N	N					Permit not finaled
11059051 10	2736 HAY RANCH RD 1065 LA SIERRA DR	N N	N N			 		Permit not finaled Permit not finaled
10516077 45	4527 WHISTLING WIND WY 1621 ENCINA CT	N	N		 	 		 Permit not finaled
8310115 34	3429 MAJAR CT	N	N					1
	1970 Goldorado Trl 5251 MILLWOOD DR	N	N	+				 +
4177402 54	5435 BLUE MOUNTAIN DR 3709 SHERIDAN RD	N	N					-
8428006 32	3234 WASATCH RD	N	N					1
	2201 DEER VALLEY RD 3620 CHELSEA RD	N	N	+				 +
7316109 19	1943 BLUE BELL CT 3630 PARK DR	N	N					1
12406306 40	401 CONSTANTINE CT	N	N					1
	6271 TWILANE RD 5910 GARDEN PARK DR	N	N			 		 +
3466508 20	2028 HIDATSA CIR 5309 DA VINCI DR	N	N					

Unincorporated

2019

(Jan. 1 - Dec. 31)

20-0314 A 75 of 85

2019	(Jan. 1 - Dec. 31)					
7819046	4480 BONITA VISTA DR	N	N		1	
12354017	3426 GREENVIEW DR	N	N			
12354016	3434 GREENVIEW DR	N	N			
12354015	3442 GREENVIEW DR	N	N			
7341105	1960 LAKE CITY CT	N	N			
8720021	7040 BEAVER POND RD	N	N			
8228209	3453 KIMBERLY RD	N	N			
3468229	1545 OGLALA CT	N	N			
903011	1001 ELK RANCH RD	N	N			
10932014	5520 STAMPEDE LN	N	N			
4151104	7174 CAPPS CROSSING RD	N	N		1	Permit not finaled
1614307	8620 NORTH LN	N	N		1	Permit not finaled
32307008	2520 RISING HILL RD	N	N		1	Permit not finaled
31913006	4461 STUDEBAKER RD	N	N		1	Permit not finaled
1605110	8241 MEEKS BAY AVE	N	N		1	Permit not finaled
1610114	8579 MEEKS BAY AVE	N	N		1	Permit not finaled
1610183	8523 MEEKS BAY AVE	N	N		1	Permit not finaled
1829204	2089 SUGAR PINE RD	N	N		1	Permit not finaled
1432408	7305 ANTELOPE WAY	N	N		1	Permit not finaled
1615139	8601 STATE HWY 89	N	N		1	Permit not finaled
7901069	4091 ALAMEDA RD	N	N		1	Permit not finaled
1819121	2200 CASCADE RD	N	N		1	Permit not finaled
9311054	5205 ROOSTER LN	N	N		1	Permit not finaled
7743111	4690 PASO CT	N	N		1	Permit not finaled
9903017	4880 WOODLAND DR	N	N		1	
10121030	6125 PONY EXPRESS TRL	N	N		1	
6928019	4081 THUNDERBIRD LN	N	N		1	
10518016	2230 BURRMAC LN	N	N		1	
31919036	4200 IRISH PORT LN	N	N		1	
7806014	4336 ALAMEDA RD	N	N		1	
8802115	5970 GARDEN VALLEY RD	N	N		1	
633201	400 COLOMA HEIGHTS RD	N	N		1	
10508087	4001 BARKING DOG RD	N	N		1	
10009011	1881 HENRY PL	N	N		1	
31921047	3161 SHINGLE SPRINGS DR	N	N		1	
1530430	7307 SEVENTH AVE	N	N		1	
9027024	5978 WILDCREST RD	N	N		1	
4627017	5251 BUCKS BAR RD	N	N		 1	
9817042	4821 VICTORY MINE RD	N	N		 1	
10204012	1351 KANAKA VALLEY RD	N	N		1	
9416038	3180 RUNNING CREEK RD	N	N		1	
4322601	3998 HARRIS RD	N	N		 1	I
7627001	5509 PONY EXPRESS TRL	N	N		1	
2120116	261 FALLEN LEAF RD A	N	N		1	L
9804021	1260 ZANDONELLA RD	N	N		1	
8706033	8600 LOST HORIZON RD	N	N		1	<u> </u>

Unincorporated

Jurisdiction	El Dorado County - Unincorporated	
Reporting Year	2019	(Jan. 1 - Dec. 31)

ANNUAL ELEMENT PROGRESS REPORT

Housing Element Implementation (CCR Title 25 §6202)

This table is auto-populated once you enter your jurisdiction name and current year data. Past year	Ī
information comes from previous APRs.	

Please contact HCD if your data is different than the material supplied here

						Table E	3						
					Regional Hou	using Needs /	Allocation Pro	gress					
					Permitted	Units Issued	by Affordabi	lity					
		1					2					3	4
Inc	come Level	RHNA Allocation by Income Level	2013	2014	2015	2016	2017	2018	2019	2020	2021	Total Units to Date (all years)	Total Remaining RHNA by Income Level
L				•		•						1	
	Deed Restricted	1086	42	1			16					59	1027
Very Low	Non-Deed Restricted	1000											1027
	Deed Restricted	762	29	55	53	57	31		1			254	508
Low	Non-Deed Restricted	102					28					2.54	500
	Deed Restricted	823							15			106	717
Moderate	Non-Deed Restricted	023	7	13		12	15		44			100	111
Above Moderate		1757	685	343	512	656	697	452	476			3821	
Total RHNA		4428											
Total Units			763	412	565	725	787	452	536			4240	2252

Note: units serving extremely low-income households are included in the very low-income permitted units totals

Cells in grey contain auto-calculation formulas

Jurisdiction Reporting Year	Unincorporated 2019	(Jan. 1 - Dec. 31)											s an optional field in auto-calculation fe	rmulas			
				I		Si	tes Identified or	Tabl Rezoned to Acco	e C ommodate Shor	tfall Housing N	ed						
	Project Iden	tifier		Date of Rezone	RHM	IA Shortfall by Hou	sehold Income Cate	igory	Type of Shortfall	5	6	7	si	tes Description	9	10	11
APN	Street Address	Project Name*	Local Jurisdiction Tracking ID*	Date of Rezone	Very Low-Income	Low-Income	Moderate-Income	Above Moderate- Income	Type of Shortfall		General Plan Designation	Zoning	Minimum Density Allowed	Maximum Density Allowed	Realistic Capacity		Description of Existing Uses
Summary Row: Start I	Data Entry Below		Tracking ID														
			-			-			-	-				-			
					Ē								Ē		Ē		
											-						
I	1	1		I	I	L			L	l		I	i	l	I	L	

ANNUAL ELEMENT PROGRESS REPORT Housing Element Implementation

(CCR Title 25 §6202)

Jurisdiction	El Dorado County - Unincorporated	(CCR Title 25 §6202)	1
Reporting Year	2019	(Jan. 1 - Dec. 31)	
	D	Table D	
	Program Implementa	•	
Describe progress of all		ing Programs Progress R tal constraints to the mainte element.	eport enance, improvement, and development of housing as identified in the housing
1	2	3	4
Name of Program	Objective	Timeframe in H.E	Status of Program Implementation
Measure 1	Review land use patterns to identify areas for future housing objectives. (Government Code Section 65583, Government Code Section 65302[a[, and Government Code 65860	Ongoing	Completed and ongoing.
2	Consider amending multi-family density and provide for a variety of housing types. Government Code 65583.2(c)(iv) and (e), Policies HO-1.1 and HO-1.2	Two Years	Completed 12/15/15, as part of Zoning Ordinance Update approved by Board of Supervisors. Multi-family density was retained at 24 units.
3	Review and identify adequate sites for future affordable housing without need to fund major infrastructure. (California Government Code 65583.2(c)(iv) and (e). [Policies HO-1.1, HO-1.6 and HO-1.9])	One Year	Completed and ongoing. Reviewed annually with update of Capital Improvement Program (CIP). Completed Major Five-Year CIP update in 2016.
4	Develop incentive based policy for affordable housing development. [Policies HO-1.6, HO-1.7, HO-1.16, HO-1.18, HO-1.21 and HO-1.24]	Two Years	Completed and ongoing.
5	Establish an interdepartmental and interagency working group to develop and coordinate the short- and long-term Transportation Plan. [Policy HO-1.17]	Annually	Completed and ongoing. Completed Major Five-Year Capital Improvement Program (CIP) update 2016.
6	Develop incentive based policy for affordable housing development. [Policies HO-1.6, HO-1.7, HO-1.16, HO-1.18, HO-1.21 and HO-1.24]	Two Years	Completed and ongoing.
7	Develop and adopt an incentive-based Oak Woodland Management policy for affordable housing. [Policies HO-1.3 and HO-1.18]	Two Years	Completed and ongoing. On 10/24/17, the Board of Supervisors adopted the Oak Resources Management Plan and Oak Resources Conservation Ordinance which includes some exemptions and mitigation reductions for projects with affordable housing (Ordinance No. 5061, Section 130.39.050(E) and (K)).
8	Track and record second dwelling units and hardship mobile homes. [Policies HO-1.1 and HO-1.24]	One Year	Completed and ongoing.
9	Develop a local monitoring program to support hardship mobile homes on private properties that have a properly functioning sewage disposal system. [Policies HO-1.1 and HO-1.24]	One Year	Completed. County updated Ordinance 5049 amending in its entirety Chapter 110.32, Ordinance 4542, of the El Dorado County Ordinance Code pertaining to private sewage disposal systems effective May 13, 2018. The new Ordinance allows more flexible, largely performance- based standards for the siting, design and installation of onsite wastewater treatment systems ("OWTS," also known as septic systems), including system requirements for hardship mobile homes.
10	Provide more creativity and flexibility in development standards and guidelines as incentives for affordable housing. [Policies HO-1.3, HO-1.8 and HO-1.18]	One Year	Completed and ongoing.
11	Work with Tahoe Regional Planning Agency (TRPA) on Tahoe Regional Plan to facilitate the construction of more affordable and workforce housing in Tahoe Region (225 units). [Policies HO-1.14 and HO-3.10]	Ongoing	Completed and ongoing. MOU adopted and County is working cooperatively with TRPA and the Meyers Community Advisory Council (MCAC), formerly known as the Meyers Roundtable.
12	Establish flexible, locally controlled source of funds dedicated to meeting local affordable housing needs for low income households. [Policies HO-1.10, HO-1.15 and HO-1.18]	Two Years	Completed and ongoing. The County administers a dedicated predevelopment revolving loan fund for affordable housing projects with Board approval. County is exploring additional revenue opportunities.
13	Identify additional opportunities to further streamline the procedures for affordable housing projects while maintaining adequate levels of public review (300 units). (Government Code Section 65583 and Government Code Section 65920 et seq.) [Policies HO-1.3, HO-1.7, HO-1.16 and HO-1.18]	One Year	In progress. The County has developed a "Fast-Tracking" process (priority status) for projects that include Affordable Housing units. The County has also embarked on a Community Planning project to establish community design guidelines to include multifamily development resulting in more a streamlined ministerial review process. The County is subject to SB35 Streamlining for residential projects that include 50 percent or more of restricted multifamily affordable housing for lower-income households.
14	Assist developers with incentives addressing barriers to infill development. (150 units) [Policy HO-1.5]	Two Years	In progress. The Targeted General Plan Amendment adopted by the Board of Supervisors on 12/15/15 (Resolution 196-2015) included the addition of several policies and implementation measures to address barriers to infill development [Policy 2.1.4.3, 2.2.3.1(C), 2.4.1.5, Measure LU-Q County is exploring development of an Infill Ordinance.
15	Support a legislative platform for affordable housing, especially in the Tahoe Basin. (225 units). [Policy HO-1.14]	Ongoing	Completed and ongoing. MOU adopted and County is working cooperatively with TRPA and the Meyers Community Advisory Counci (MCAC), formerly known as the Meyers Roundtable.

	Program Implementa	Table D tion Status pursuant	to GC Section 65583
	Housi	ing Programs Progress F	Report
Describe progress of all	programs including local efforts to remove government	tal constraints to the maint element.	enance, improvement, and development of housing as identified in the housing
1	2	3	4
Name of Program	Objective	Timeframe in H.E	Status of Program Implementation
16	Establish interdepartmental working group to ensure cooperation between departments, CAO and Board of Supervisors in the implementation of Housing Element . [Policy HO-1.17]	Ongoing	Completed and ongoing.
17	Track the approval and status of employee housing, including farm worker housing. [Policies HO-1.9 and HO-1.21]	Three Years	In progress. Program to track workforce housing in place. Continue developing method to study agricultural worker housing needs.
18	Amend the Planned Development combining zone district to provide adequate developer incentives to encourage inclusion of affordable housing. [Policy HO-1.18]	One Year	Completed 12/15/15, as part of the Targeted General Plan Amendment- Zoning Ordinance Update approved by Board of Supervisors. (Policy 2.2.3.1, Title 130 - Zoning Ordinance, Chapter 130.28 - Planned Development (-PD) Combining Zone).
19	Continue to apply for funding in support of a first-time homebuyers program (24 units). [Policy HO-1.22]	Ongoing	Completed and ongoing. Awarded Home Investment Partnership Housing Acquisition Grant 15-HOME-10891 in July 2016. CDBG grant application submitted December 2017 for first time homebuyer Ioan program funding and not warded. County will apply for future HOME and CDBG grants to support housing programs.
20	Apply for funds in support of housing rehabilitation and weatherization programs for low income households (735 units). [Policies HO-2.1 and HO-2.2]	Ongoing	Completed and ongoing. County adopted HCD approved CDBG Program Income Reuse Plan for housing programs including rehabilitation loans on 8/30/16. Application submitted to CDBG December 2019 for housing rehabilitation program funding though funding was not awarded.
21	Support County application for funds from a variety of sources in support of public improvements and/or community development on behalf of development for, and services that assist, affordable housing. [Policies HO-1.4 and HO-1.10]	Ongoing	In progress. The County is working with a potential developer of affordable housing to secure Tax Credit funding for an 81-unit income- restricted project in the Diamond Springs area.
22	Continue to administer Housing Choice Voucher Program (HCV) program (formerly Section 8). [Policies HO-3.5 and HO-3.11]	Ongoing	Completed and ongoing. The El Dorado County Public Housing Authority (PHA) continues to be recognized as a high performing agency by HUD. The PHA has a total of 374 Housing Choice Vouchers and is working with HUD on additional Project Based Vouchers and VASH vouchers for Veterans.
23	Adopt measures to encourage retention of mobile home and manufactured home housing, aid in relocation and provide compensation to owners and residents. [Policies HO-2.5, HO-3.3 and HO-3.4]	Two Years	In progress. Working with park residents, park owners and concerned community gorups to explore rent stabilization or voluntary programs to address local issues.
24	Work with Code Enforcement and property owners to preserve the existing housing stock. [Policies HO-2.4 and HO-3.12]	Ongoing	Completed and ongoing. County Board of Supervisor's Policy B-11 provides hardship fee deferrals for very-low income residents to bring their homes into compliance with code standards.
25	Track dwelling units subsidized by government funding or affordable housing developed through local regulations or incentives by income category as identified in the regional housing allocation. [Policies HO-1.21and HO- 3.11]	Annually	Completed and ongoing.
26	Adopt an ordinance, pursuant to the Fair Housing Amendments Act of 1988, to establish a process for making requests for reasonable accommodations to land use and zoning decisions and procedures regulating the siting, funding, development and use of housing for people with disabilities. Title 24 accessibility standards [Policies HO-4.2 and HO-4.7]	Three Years	Completed and ongoing.
27	Explore models to encourage the creation of housing for persons with special needs, including developmental disabilities. Government Code Section 65583(e),[Policies HO-4.2 and HO-4.3]	Two Years	In progress. County is meeting with representatives from service providers and stakeholders to explore policy development and/or policy revisions that will encourage options for housing for persons with special needs, especially those with developmental disabilities.
28	Continue working with community and local organizations to build upon Continuum of Care Strategy and develop 10-year plan to end homelessness. [Policies HO-4.4, HO-4.5 and HO- 4.6]	Ongoing	Complete and ongoing. County continues to meet with Continuum of Care (CoC) stakeholders to address long-term homeless and transitional housing needs in the community and are involved in the Theory of Change workgroup with a number of other service providers countywide to address a coordinated response for those who lack stable housing.
29	As part of the Zoning Ordinance update, clearly define zone districts within which emergency shelters or transitional housing may be established by right. (Government Code Section 65583) [Policy HO-4.4]	One Year	Completed. County currently considers shelters as Community Care Facilities allowed by right in three of four Commercial zones.

		Table D	
	Program Implementa	tion Status pursuant	to GC Section 65583
Describe progress of all		ng Programs Progress R al constraints to the mainte element.	eport enance, improvement, and development of housing as identified in the housing
1	2	3	4
Name of Program	Objective	Timeframe in H.E	Status of Program Implementation
30	Improve energy and water use efficiency in existing homes and new construction that support the Environmental Vision for El Dorado County, Resolution 29-2008 for positive environmental change. [Policies HO-5.1 and 5.2]	One Year	Complete and ongoing. In 2015, the County adopted Resolutions 156- 2015, 157-2015, 158-2015 and 162-2015, to allow for provision of the Property Assessed Clean Energy Program (PACE) to finance distributed generation renewable energy sources, energy and water efficiency improvements and electric vehicle charging infrastructure for county residents and businesses. The County's Energy & Home Weatherization Program is ongoing.
31	Amend Zoning Ordinance to permit mixed use development within Commercial zones by right, subject to standards that encourages compact urban form, access to non-auto transit, and energy efficiency. Government Code Section 65583.2 [Policy HO-1.8]	One Year	Completed. In 2017, El Dorado County was recognized with the Award of Excellence in Urban Design from the American Planning Association, California Sacramento Valley Section Chapter, for its Mixed Use Design Manual adopted by the Board of Supervisors on 12/15/15.
32	As part of the Zoning Ordinance update, comply with Health and Safety Code Section 17021.6 and encourage agricultural employee housing. [Policies HO-1.3 and HO-1.21]	One Year	Completed.
33	Continue to make rehabilitation loans to qualifying very low and low income households. [Policies HO-2.1 and HO-3.12]	Ongoing	Completed and ongoing as funding allows.
34	Economic analysis for all 50+ unit residential developments to ensure that appropriate public services and facilities fees provide necessary public facilities and services to the project. [Policies HO-1.25 and HO-1.26]	One Year	Completed and ongoing. Analysis of individual projects is ongoing as needed. Model study for analysis of potential fiscal impacts initiated. Evaluation of a funding program for economic analysis of affordable housing projects in progress.
35	Analyze anticipated lower trip generation and traffic benefits of a variety of housing types to determine if a reduction of TIM fees can be accomplished. [Policy HO-1.25]	Annually	Completed and ongoing. The County completed a Major 5-Year Traffic Impact Mitigation (TIM) Fee Program update in December 2016 providing fee reductions in several areas of the county effective 2/13/17. The Board of Supervisors adopted a minor Traffic Impact Mitigation Fee Update 12/12/17. The 2021 TIM Fee study is in progress.
36	Explore options to expand the TIM Fee Offset for Developments with Affordable Housing policy to include developments of less than five units along with incentives for affordable workforce housing, including agricultural employee housing. [Policy HO-1.25]	Two Years	In progress. The County removed Traffic Impact Mitigation (TIM) fee for all second dwelling units. Ordinance 5045, adopted 12/6/16, and effective February 2017.
37	Explore options that will encourage and assist in the retention and rehabilitation of rental housing stock to conserve the rental stock. [Policies HO-2.3 and HO-2.4]	Two Years	In progress. Code Enforcement activity is ongoing.
38	Fair Housing - Continue to refer people who suspect discrimination in housing to the appropriate agency or organization for help. Continue to distribute fair housing information as a part of its housing programs. [Policy HO- 1.23]	Two Years	Completed and ongoing.
39	Identify funding sources to preserve at-risk units and identify qualified entities who are interested in purchasing government- subsidized multifamily housing projects.	Ongoing	Completed and ongoing. Strategy developed by HUD and USDA Rural Development is in place and administered by County to assist organizations in preserving subsidized housing units.
40	As part of the Zoning Ordinance Update, ensure that the permit processing procedures for transitional and supportive housing do not conflict with Government Code Section 65583. [Policies HO-1.3 and HO-4.5]	One Year	Completed.

Jurisdiction	Unincorporated	
Reporting Period	2019	(Jan. 1 - Dec. 31)

ANNUAL ELEMENT PROGRESS REPORT

Housing Element Implementation (CCR Title 25 §6202)

Note: "+" indicates an optional field Cells in grey contain auto-calculation formulas

	Table E Commercial Development Bonus Approved pursuant to GC Section 65915.7								
Project Identifier Unit						cted as Part of Agree		Description of Commercial Development Bonus	Commercial Development Bonus Date Approved
		1			2			3	4
APN	Street Address	Project Name*	Local Jurisdiction Tracking ID*	Very Low Income	Low Income	Moderate Income	Above Moderate Income	Description of Commercial Development Bonus	Commercial Development Bonus Date Approved
Summary Row: Star N/A	t Data Entry Below								
					-				
									<u> </u>
				-					
				i	•	i	·	·	

Unincorporated	-
2019	(Jan. 1 - Dec. 31)
	Unincorporated

ANNUAL ELEMENT PROGRESS REPORT

Housing Element Implementation (CCR Title 25 §6202) Note: "+" indicates an optional field

Cells in grey contain auto-calculation formulas

	Table F								
	Units Rehabilitated, Preserved and Acquired for Alternative Adequate Sites pursuant to Government Code section 65583.1(c)(2)								
			may only be credited	to the table below wh		cluded a progra	, m in its housing eler		table as progress toward RHNA, please contact HCD at e, preserve or acquire units to accommodate a portion of its
Activity Type	Units that Do Not Count Towards RHNA* Listed for Informational Purposes Only			Units that Count Towards RHNA * Note - Because the statutory requirements severely limit what can be counted, please contact HCD to receive the password that will enable you to populate these fields.			The description should adequately document how each unit complies with subsection (c)(7) of		
	Extremely Low- Income ⁺	Very Low-Income*	Low-Income*	TOTAL UNITS*	Extremely Low- Income*	Very Low- Income*	Low-Income*	TOTAL UNITS*	Government Code Section 65583.1*
	1								
Rehabilitation Activity									
Preservation of Units At-Risk									
Acquisition of Units									
Total Units by Income									

Jurisdiction	Unincorporated	
Reporting Period	2019	(Jan. 1 - Dec.

NOTE: This table must only be filled out if the housing element sites inventory contains a site which is or was owned by the reporting jurisdiction, and has been sold, leased, or otherwise disposed of during the reporting year.

Note: "+" indicates an optional field Cells in grey contain auto-calculation formulas

ANNUAL ELEMENT PROGRESS REPORT

Housing Element Implementation

(CCR Title 25 §6202)

	Table G Locally Owned Lands Included in the Housing Element Sites Inventory that have been sold, leased, or otherwise disposed of						
	Project Identifier						
	1					4	
APN	Street Address	Project Name [*]	Local Jurisdiction Tracking ID ⁺	Realistic Capacity Identified in the Housing Element	Entity to whom the site transferred	Intended Use for Site	
Summary Row: Start I	Data Entry Below						
N/A							
+							
T							
├─────╂							
						<u> </u>	
L							
┟──────╄							
L							
┟──────╄							
┟─────╄							
ił							
L							
ł						<u> </u>	
├─────							
						<u> </u>	
ł							
<u> </u>							
_							
┝─────┤							
├────┼							
ł							
├──────							
┟─────╂							
ł						<u> </u>	
┟──────╂							
		I	I			l	

Jurisdiction	El Dorado County - Unincorporated			
Reporting Year	2019	(Jan. 1 - Dec. 31)		

Building Permits Issued by Affordability Summary				
Income Leve	Income Level			
Vorulow	Deed Restricted	0		
Very Low	Non-Deed Restricted	0		
Low	Deed Restricted	1		
	Non-Deed Restricted	0		
Moderate	Deed Restricted	15		
INIOGETALE	Non-Deed Restricted	44		
Above Moderate		476		
Total Units		536		

Note: Units serving extremely low-income households are included in the very low-income permitted units totals

Housing Applications Summary				
Total Housing Applications Submitted:	14			
Number of Proposed Units in All Applications Received:	892			
Total Housing Units Approved:	123			
Total Housing Units Disapproved:	0			

Use of SB 35 Streamlining Provisions				
Number of Applications for Streamlining	1			
Number of Streamlining Applications Approved	0			
Total Developments Approved with Streamlining	0			
Total Units Constructed with Streamlining	0			

Units Constructed - SB 35 Streamlining Permits								
Income	Rental Ownership Total							
Very Low	0	0	0					
Low	0	0	0					
Moderate	0	0	0					
Above Moderate	0	0	0					
Total	0	0	0					

Cells in grey contain auto-calculation formulas