

EDC COB <edc.cob@edcgov.us>

COMMENTS ON TODAY'S AGENDA: Protect El Dorado County's Significant Historic Buildings - 4-21-20 Agenda - File #20-0544, Item #2 & #28

3 messages

Jennifer Chapman <jenchapman415@gmail.com>

Tue, Apr 21, 2020 at 7:30 AM

To: Shiva Frentzen <bostwo@edcgov.us>, John Hidahl <bosone@edcgov.us>, Sue Novasel <bosfive@edcgov.us>, "Parlin, Lori" <bosfour@edcgov.us>, Brian Veerkamp <bosthree@edcgov.us>, Clerk of the Board <edc.cob@edcgov.us>, Donald Ashton <don.ashton@edcgov.us>

Cc: Sue Taylor <Sue-Taylor@comcast.net>, Nisenan Mewuk <tribalcouncil@eldoradonisenanmewuk.com>, LMP <lisa@tinsaucer.com>, Fran Duchamp <francescaduchamp@att.net>, Evelyn <evelynvdr@gmail.com>, Kirk <kirkcallansmith@mindspring.com>, kkellum@mtdemocrat.net, Pat Lakey <plakey@mtdemocrat.net>, dhodson@mtdemocrat.net, dennis.shanahan@fox40.com, Ezra David Romero <ezra.romero@capradio.org>, Carolyn Gilmore <wildrose.ranch@icloud.com>, "Janssen, Heather" <heather.janssen@cbs.com>, Bill Tuikka <wtuikka@gmail.com>, Kara Brunzell <kara.brunzell@yahoo.com>, Merrilee Posner <maposner@yahoo.com>

April 21, 2020

El Dorado County Board of Supervisors 330 Fair Lane, Building A Placerville, California, 95667

RE: Open Forum Comments on Historic Buildings at 515 & 525 Main Street, Placerville -- 4-21-20 Agenda - File #20-0544, Item #2 & #28

Dear El Dorado County Supervisors,

In fairness to your constituents across El Dorado County whom you have a duty serve, please remove item #2 pertaining to 515 & 525 Main Street, Placerville from the consent calendar, and do not proceed with action item #28. The fate of these historic buildings needs to be the outcome of a transparent and genuine public process. They are part of a nationally significant historic district that represents the Gold Mining Period (1848-1942), from the discovery of gold in California to the end of non-essential gold mining in support of WWII under President Franklin D. Roosevelt .

1) By transferring these properties to the City of Placerville, the County would knowingly put them on a path that is aimed at destroying the historic integrity of the buildings, and the historic district they are a part of.

The City of Placerville and the El Dorado County Arts Council (aka Arts and Culture El Dorado) have been engaged in private collaboration to develop a "Master Plan" for these and other historic buildings without meaningful public involvement.

The City of Placerville has a track record of destroying historic assets:

a. it demolished the 1861 Ivy House where the Ivy House Archaeological Site still remains b. it condemned the 1855 Herrick Building which was restored by intervening citizens and the help of the state Office of Historic Preservation

b. it plans to destroy the historic context of the 1926 Druid Monument, remove it from its historic location, and destroy an associated 1926 bridge and remnant of the Lincoln Highway historic streetscape

4/21/2020

c. based on the work of City staff, the City's planning commission approved demolition of a 1899-1939 historic house in a residential historic district that is associated with the history of the timber industry

d. it failed to properly survey the Upper Broadway project area for archaeological resources which almost caused the destruction of a major Native American site last week

2) The County has an obligation to hear public comment before making this decision. As the current owner of these significant historic assets, the County has a critical role in ensuring their stewardship.

The Board of Supervisors and its constituents should be fully informed about these resources before any decisions are made.

Please review the attached Primary Record forms for 515 & 525 Main Street were developed by a historian / consultant who completed an initial survey of the Placerville Historic District for the Friends of Historic Hangtown. Also attached is a map of the Placerville Historic District proposed in 2012 by a Historical Advisory Committee which the City has inactivated.

<u>Please review</u> the attached "Alternative Master Plan" presentation (6 slides) for a summary of alternative concepts for these buildings, which is also online at:

https://1848gold.files.wordpress.com/2020/01/alternative-master-plan-v2-.pdf

<u>Please review</u> the July 2019 "Gateway to the Motherlode" presentation by the Wopumnes Tribe on behalf of El Dorado Mineral and Gem Society for another Alternative vision:

https://www.realmiwoktribe.com/gateway-to-the-motherlode

<u>Please review</u> the website of the California Trail Interpretive Center in Elko, NV to consider a possible role for the BLM Motherlode Field Office in the destiny of these buildings:

https://www.californiatrailcenter.org/

<u>Please review</u> this background information on the New Deal era WPA mural located within the historic post office at 515 Main Street.

The "Living New Deal" Advisory Board should also be consulted about this building.

https://livingnewdeal.org/projects/el-dorado-das-office-mural-placerville-ca/

** The 1941 "Forest Genetics" mural located at 515 Main Street is about the timber industry in El Dorado County. The historic 1939 Post Office also reflects the programs of the New Deal. The Pony Express was the origin of the U.S. Postal Service, and has important history associated with Main Street Placerville as part of the Pony Express National Historic Trail.**

3) If and when, after being fully informed about its decision, the County proceeds with transferring these historic assets to the City of Placerville, it should only be with conditions that ensure historic preservation.


Please respect the local preservation advocacy and the public at large by a) removing action on 515 & 525 Main Street from the consent calendar (#2), and b) opposing action on any real estate negotiation or transfer of property until you c) hear public comment on this subject.

The underlying issue at hand is that the unrealized possibilities of heritage tourism as an alternative path to growth and development needs to be fully considered for El Dorado County before any more historic or prehistoric resources are destroyed.

Sincerely,

Jennifer Chapman /s/

Jennifer Chapman 2701 Clay Street Placerville, CA 95667



Wopumnes Tribe <tribalcouncil@eldoradonisenanmewuk.com> To: Jennifer Chapman <jenchapman415@gmail.com> Tue, Apr 21, 2020 at 8:11 AM

Cc: Shiva Frentzen

bostwo@edcgov.us>, John Hidahl <bosone@edcgov.us>, Sue Novasel

bosfive@edcgov.us>, "Parlin, Lori"

bosfour@edcgov.us>, Brian Veerkamp

bosthree@edcgov.us>, Clerk of the Board <edc.cob@edcgov.us>, Donald Ashton <don.ashton@edcgov.us>, Sue Taylor <Sue-Taylor@comcast.net>, LMP <lisa@tinsaucer.com>, Fran Duchamp <francescaduchamp@att.net>, Evelyn <evelynvdr@gmail.com>, Kirk <kirkcallansmith@mindspring.com>, kkellum@mtdemocrat.net, Pat Lakey <plakey@mtdemocrat.net>, dhodson@mtdemocrat.net, dennis.shanahan@fox40.com, Ezra David Romero <ezra.romero@capradio.org>, Carolyn Gilmore <wildrose.ranch@icloud.com>, "Janssen, Heather" <heather.janssen@cbs.com>, Bill Tuikka <wtuikka@gmail.com>, Kara Brunzell <kara.brunzell@yahoo.com>, Merrilee Posner <maposner@yahoo.com>

[Quoted text hidden]

Tribal Council, Wopumnes Nisenan-Mewuk Tribe of El Dorado County www.RealMiwokTribe.com PO Box 1712 Shingle Springs, CA 95682 530-350-5075

CONFIDENTIALITY NOTICE: If you've received this email by mistake please let the sender know and delete it. This communication with its contents may contain confidential and/or legally privileged information. It is solely for the use of

4/21/2020 Edcgov.us Mail - COMMENTS ON TODAY'S AGENDA: Protect El Dorado County's Significant Historic Buildings - 4-21-20 Agenda - File ...

the intended recipient(s). Unauthorized interception, review, use or disclosure is prohibited and may violate applicable laws including the Electronic Communications Privacy Act.

Gateway to the Motherlode letter to BOS.pdf

EDC COB <edc.cob@edcgov.us> To: Wopumnes Tribe <tribalcouncil@eldoradonisenanmewuk.com> Tue, Apr 21, 2020 at 8:55 AM

Thank you. Appropriate public comment provided for upcoming agenda items will be added to the corresponding file.

Office of the Clerk of the Board El Dorado County 330 Fair Lane, Placerville, CA 95667 530-621-5390

CONFIDENTIALITY NOTICE: This electronic communication with its contents may contain confidential and/or privileged information. It is solely for the use of the intended recipient(s), except as otherwise permitted. Unauthorized interception, review, use, or disclosure is prohibited and may violate applicable laws including the Electronic Communications Privacy Act. If you are not the intended recipient, or authorized to receive for the intended recipient, please contact the sender and destroy all copies of the communication. Thank you for your consideration.


[Quoted text hidden]

State of California-The Res DEPARTMENT OF PARKS	• •	Primary # HRI #	
PRIMARY RECOR	RD Other Listings	Trinomial NRHP Status Code <u>3B</u>	
L	Review Code	Reviewer	Date
Page <u>1</u> of	*R	esource Name or #: (Assigned b	by recorder) 515 Main Street
P1. Other Identifier:	Placerville	Post Office	
*P2. Location: Not f	or Publication 🛛 Uni	*a. County <u>El Dorado</u>	
and (P2b and P2	c or P2d. Attach a Locatio	on Map as necessary.)	•
*b. USGS 7.5'	Quad <u>Placerville, C</u>	A Date <u>1973</u> T <u>10N</u> R	<u>11E</u> S ½ of SE ¼ of Sec. <u>7, MD</u> BM
c. Address <u>51</u>	5 Main Street	City Placer	ville Zip25667
d. UTM: (Give r	nore than one for large an	d/or linear resources) Zone 10	mE/
e. Other Location	onal Data: e.g., parcel #	, directions to resource, elevation,	, etc., as appropriate). APN 001-151-021
Lot XX, Block	29 of Placerville Town	site	

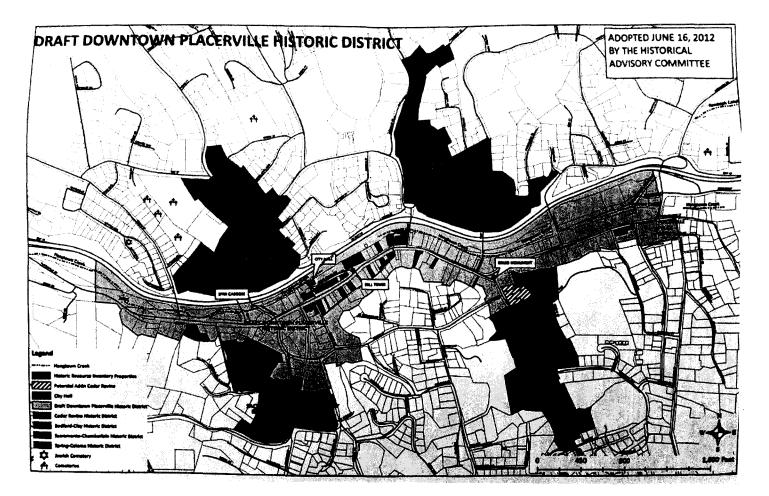
*P3a. Description: Describe resource and its major elements. Include design, materials, condition, alterations, size, setting, and boundaries).

This Art Deco Post Office was designed by architect Louis A. Simon and built by the Federal Works Department. Built of reinforced concrete, the one-story building has five bays and a hip roof. Entry is via double glass and frame doors, accessed by concrete stairs from the sidewalk, and protected by a projecting canopy. Art Deco grille work and a golden eagle are located above the entry doors. Two windows, behind decorative Art Deco grilles, flank the entry on each side and are set in recessed panels; they continue along the side elevations.

*P3b. Resource Attributes: (List attributes and codes) <u>HP14, Post Office</u> *P4. Resources Present: ☑ Building □ Structure □ Object □ Site □ District ☑ Element of District □ Other (Isolates, etc.)



report and other sources, or enter "none.") None




State of California–The Re DEPARTMENT OF PARK	0,0	Primary # HRI #	
PRIMARY RECO	RD	Trinomial	
	Other Listings		NRHP Status Code <u>3D</u>
	Review Code	Reviewer	Date
P1. Other Identifier: *P2. Location: □ Not •	for Publication 🗹 Uni		*a. County <u>El Dorado</u>
,	2c or P2d. Attach a Location Quad Placerville, C		R <u>11E</u> S ½ of SE ¼ of Sec. <u>7, MD</u> BM
c. Address_52	25 Main Street	City Placer	ville Zip <u>95667</u>
d. UTM: (Give	more than one for large an	d/or linear resources) Zone <u>10</u>	mE/
e. Other Locat	ional Data: e.g., parcel #	, directions to resource, elevation,	, etc., as appropriate). APN 001-151-031
Lot XX, Block	29 of Placerville Town	site	

*P3a. Description: Describe resource and its major elements. Include design, materials, condition, alterations, size, setting, and boundaries).

This simple Art Deco building has a rectangular mass and a flat roof. The building is constructed of reinforced concrete. The primary façade features three traditional flat pilasters separating a fixed tripartite window and a recessed doorway. Fenestration on the side elevations consists of 2/2 light frame sash windows, double-hung.

***P3b. Resource Attributes:** (List attributes and codes) HP14, Board of Supervisors Meeting Room *P4. Resources Present: I Building I Structure I Object I Site I District I Element of District I Other (Isolates, etc.)



report and other sources, or enter "none.") None


*Attachments: INONE I Location Map I Sketch Map I Continuation Sheet I Building, Structure, and Object Record □ Archaeological Record □ District Record □ Linear Feature Record □ Milling Station Record □ Rock Art Record □ Artifact Record □ Photograph Record □ Other (List)

P5b. Description of Photo: (View, date, accession #) View NE, June 2018

*P6. Date Constructed/Age and Sources: I Historic Prehistoric □ Both 1936

* P8. Recorded by: (Name, affiliation, address)
Judith Marvin
Foothill Resources, Ltd.
P.O. Box 2040
Murphys, CA 95247
*P9. Date Recorded: 6/6/2018

*P10. Survey Type (Describe): Reconnaissance *P11. Report Citation: (Cite survey



Alternative Master Plan for the use of publicly owned build in the Placerville Historic Distric



Interpretive Visitor & Park Headquarte 487 – 489 Main Str

487 – Confidence Fire House

- Artifacts from the history of the fire service
- Significant fire events
- Fire safety messages for today

489 – Emigrant Jane Building

- Artifacts from local California Indian culture
- Story of the Wopumnes Niesenan-Mewuk Tribe
- Messages of self-determination for today

Admin. Office for California Gold Rush NHP







El Dorado Coun Courthouse & Center for Justi 495 Main Stree⁻

495 – Courthouse

- Regular courthouse business Monday Friday
- Courthouse history exhibit
- Weekend Programs on the history of justice in El Dorado County
 - How Hangtown got its name
 - o El Dorado Indian War (1850-1851)
 - o Land Claims & Treaties
 - Water Rights
 - Mining Claims




New Deal Ce Natural Reso 515 Main Stre

515 – Post Office

- Geology Sierra Nevada Geology & the "Motherlode"
- Mining History of mining until WWI
- Water Ditch systems, reservoirs & hydro-electric power
- Timber History of forest management & wood products
- WPA / CCC Works Progress Administration and Civilian Conservation Corps projects





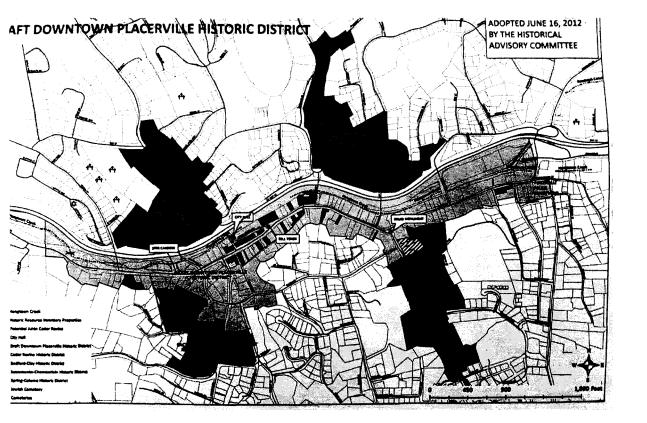
Trails & Transportation Center 525 Main Street

525 – Annex Building

- · California National Historic Trail
- Pony Express National Historic Trail
- Lincoln Highway / Highway 50
- Southern Pacific Railroad







Placerville Hi District (1848

...represents the Gold Mini the discovery of gold in 18 of non-essential gold minir order of the War Productic President Franklin D. Roose

- Residential Historical Districts (1981, ordinance 1280) Spring Street – Coloma Street * Bedford Avenue -Clay Street * Cedar Ravine * Sacramento Street – Cham
- Commercial Historic District (TBD)
- National Historic District / National Landmark (TBD)

April 21, 2020

El Dorado County Board of Supervisors 330 Fair Lane, Building A Placerville, California, 95667

RE: Open Forum Comments on Historic Buildings at 515 & 525 Main Street, Placerville -- 4-21-20 Agenda - File #20-0544, Item #2 & #28

Dear El Dorado County Supervisors,

In fairness to your constituents across El Dorado County whom you have a duty serve, please remove item #2 pertaining to 515 & 525 Main Street, Placerville from the consent calendar, and do not proceed with action item #28. The fate of these historic buildings needs to be the outcome of a transparent and genuine public process. They are part of a nationally significant historic district that represents the Gold Mining Period (1848-1942), from the discovery of gold in California to the end of non-essential gold mining in support of WWII under President Franklin D. Roosevelt .

1) By transferring these properties to the City of Placerville, the County would knowingly put them on a path that is aimed at destroying the historic integrity of the buildings, and the historic district they are a part of.

The City of Placerville and the El Dorado County Arts Council (aka Arts and Culture El Dorado) have been engaged in private collaboration to develop a "Master Plan" for these and other historic buildings without meaningful public involvement.

The City of Placerville has a track record of destroying historic assets:

a. it demolished the 1861 Ivy House where the Ivy House Archaeological Site still remains

b. it condemned the 1855 Herrick Building which was restored by intervening citizens and the help of the state Office of Historic Preservation

b. it plans to destroy the historic context of the 1926 Druid Monument, remove it from its historic location, and destroy an associated 1926 bridge and remnant of the Lincoln Highway historic streetscape

c. based on the work of City staff, the City's planning commission approved demolition of a 1899-1939 historic house in a residential historic district that is associated with the history of the timber industry

d. it failed to properly survey the Upper Broadway project area for archaeological resources which almost caused the destruction of a major Native American site last week

2) The County has an obligation to hear public comment before making this decision. As the current owner of these significant historic assets, the County has a critical role in ensuring their stewardship.

The Board of Supervisors and its constituents should be fully informed about these resources before any decisions are made.

<u>Please review</u> the attached Primary Record forms for 515 & 525 Main Street were developed by a historian / consultant who completed an initial survey of the Placerville Historic District for the Friends of Historic Hangtown. Also attached is a map of the Placerville Historic District proposed in 2012 by a Historical Advisory Committee which the City has inactivated.

<u>Please review</u> the attached "Alternative Master Plan" presentation (6 slides) for a summary of alternative concepts for these buildings, which is also online at:

https://1848gold.files.wordpress.com/2020/01/alternative-master-plan-v2-.pdf

<u>Please review</u> the July 2019 "Gateway to the Motherlode" presentation by the Wopumnes Tribe on behalf of El Dorado Mineral and Gem Society for another Alternative vision:

https://www.realmiwoktribe.com/gateway-to-the-motherlode

<u>Please review</u> the website of the California Trail Interpretive Center in Elko, NV to consider a possible role for the BLM Motherlode Field Office in the destiny of these buildings:

https://www.californiatrailcenter.org/

<u>Please review</u> this background information on the New Deal era WPA mural located within the historic post office at 515 Main Street. The "Living New Deal" Advisory Board should also be consulted about this building.

https://livingnewdeal.org/projects/el-dorado-das-office-mural-placerville-ca/

** The 1941 "Forest Genetics" mural located at 515 Main Street is about the timber industry in El Dorado County. The historic 1939 Post Office also reflects the programs of the New Deal. The Pony Express was the origin of the U.S. Postal Service, and has important history associated with Main Street Placerville as part of the Pony Express National Historic Trail.**

3) If and when, after being fully informed about its decision, the County proceeds with transferring these historic assets to the City of Placerville, it should only be with conditions that ensure historic preservation.

Please respect the local preservation advocacy and the public at large by a) removing action on 515 & 525 Main Street from the consent calendar (#2), and b) opposing action

on any real estate negotiation or transfer of property until you c) hear public comment on this subject.

The underlying issue at hand is that the unrealized possibilities of heritage tourism as an alternative path to growth and development needs to be fully considered for El Dorado County before any more historic or prehistoric resources are destroyed.

Sincerely,

Jennifer Chapman /s/

Jennifer Chapman 2701 Clay Street Placerville, CA 95667

Enclosures

Primary Record Forms – 515 & 525 Main Street

Placerville Historic District Map

Alternative Master Plan for the Reuse of Publicly Owned Buildings (presentation)

Diblicomo

April 21, 2020

El Dorado County Board of Supervisors 330 Fair Lane, Building A Placerville, California, 95667

RE: Open Forum Comments on Historic Buildings at 515 & 525 Main Street, Placerville -- 4-21-20 Agenda - File #20-0544, Item #2 & #28

Dear El Dorado County Supervisors,

In fairness to your constituents across El Dorado County whom you have a duty serve, please remove item #2 pertaining to 515 & 525 Main Street, Placerville from the consent calendar, and do not proceed with action item #28. The fate of these historic buildings needs to be the outcome of a transparent and genuine public process. They are part of a nationally significant historic district that represents the Gold Mining Period (1848-1942), from the discovery of gold in California to the end of non-essential gold mining in support of WWII under President Franklin D. Roosevelt .

1) By transferring these properties to the City of Placerville, the County would knowingly put them on a path that is aimed at destroying the historic integrity of the buildings, and the historic district they are a part of.

The City of Placerville and the El Dorado County Arts Council (aka Arts and Culture El Dorado) have been engaged in private collaboration to develop a "Master Plan" for these and other historic buildings without meaningful public involvement.

The City of Placerville has a track record of destroying historic assets:

a. it demolished the 1861 Ivy House where the Ivy House Archaeological Site still remains

b. it condemned the 1855 Herrick Building which was restored by intervening citizens and the help of the state Office of Historic Preservation

b. it plans to destroy the historic context of the 1926 Druid Monument, remove it from its historic location, and destroy an associated 1926 bridge and remnant of the Lincoln Highway historic streetscape

c. based on the work of City staff, the City's planning commission approved demolition of a 1899-1939 historic house in a residential historic district that is associated with the history of the timber industry

d. it failed to properly survey the Upper Broadway project area for archaeological resources which almost caused the destruction of a major Native American site last week

2) The County has an obligation to hear public comment before making this decision. As the current owner of these significant historic assets, the County has a critical role in ensuring their stewardship.

The Board of Supervisors and its constituents should be fully informed about these resources before any decisions are made.

Please review the attached Primary Record forms for 515 & 525 Main Street were developed by a historian / consultant who completed an initial survey of the Placerville Historic District for the Friends of Historic Hangtown. Also attached is a map of the Placerville Historic District proposed in 2012 by a Historical Advisory Committee which the City has inactivated.

<u>Please review</u> the attached "Alternative Master Plan" presentation (6 slides) for a summary of alternative concepts for these buildings, which is also online at:

https://1848gold.files.wordpress.com/2020/01/alternative-master-plan-v2-.pdf

<u>Please review</u> the July 2019 "Gateway to the Motherlode" presentation by the Wopumnes Tribe on behalf of El Dorado Mineral and Gem Society for another Alternative vision:

https://www.realmiwoktribe.com/gateway-to-the-motherlode

<u>**Please review</u>** the website of the California Trail Interpretive Center in Elko, NV to consider a possible role for the BLM Motherlode Field Office in the destiny of these buildings:</u>

https://www.californiatrailcenter.org/

<u>Please review</u> this background information on the New Deal era WPA mural located within the historic post office at 515 Main Street. The "Living New Deal" Advisory Board should also be consulted about this building.

https://livingnewdeal.org/projects/el-dorado-das-office-mural-placerville-ca/

** The 1941 "Forest Genetics" mural located at 515 Main Street is about the timber industry in El Dorado County. The historic 1939 Post Office also reflects the programs of the New Deal. The Pony Express was the origin of the U.S. Postal Service, and has important history associated with Main Street Placerville as part of the Pony Express National Historic Trail.**

3) If and when, after being fully informed about its decision, the County proceeds with transferring these historic assets to the City of Placerville, it should only be with conditions that ensure historic preservation.

Please respect the local preservation advocacy and the public at large by a) removing action on 515 & 525 Main Street from the consent calendar (#2), and b) opposing action

on any real estate negotiation or transfer of property until you c) hear public comment on this subject.

The underlying issue at hand is that the unrealized possibilities of heritage tourism as an alternative path to growth and development needs to be fully considered for El Dorado County before any more historic or prehistoric resources are destroyed.

Sincerely,

Jennifer Chapman /s/

Jennifer Chapman 2701 Clay Street Placerville, CA 95667

Enclosures

Primary Record Forms – 515 & 525 Main Street

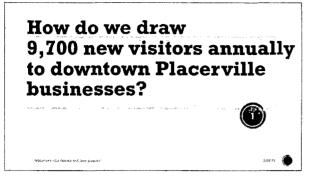
Placerville Historic District Map

Alternative Master Plan for the Reuse of Publicly Owned Buildings (presentation)


4/21/2020, Comments for Transfering buildings to City of Placerville

Dear El Dorado County BOS... you can have...


. "Gateway to the Motherlode" and "Confidence and Jane Visitor's Hub"



"a complete plan to revitalize the economics of the downtown"



"Learning centers for both the local community and visitors with curated rotating exhibits from over 14 partners including UC Davis"




VS.

the City of Placerville and Arts Council unimaginative "Master Plan" to turn the Confidence and Jane buildings into "APARTMENTS" and the Post Office Building into a "DANCE HALL". The Arts Council proposal does not maximize use and exposure / happiness. On Thursday, April 16, 2020, the City was going to turn Placervilles Ancient Wopumnes Tribe Grinding Rock Village site into a "DRIVEWAY".

Any questions?

Regards, Lisa Perdichizzi, lisa@tinsaucer.com



Alternative Master Plan for the use of publicly owned build in the Placerville Historic Distric



Interpretive Visitor & Park Headquarte 487 – 489 Main Str

487 – Confidence Fire House

- Artifacts from the history of the fire service
- Significant fire events
- Fire safety messages for today

489 – Emigrant Jane Building


- Artifacts from local California Indian culture
- Story of the Wopumnes Niesenan-Mewuk Tribe
- Messages of self-determination for today

Admin. Office for California Gold Rush NHP









El Dorado Coun Courthouse & Center for Justi 495 Main Stree

495 – Courthouse

- Regular courthouse business Monday Friday
- Courthouse history exhibit
- Weekend Programs on the history of justice in El Dorado County
 - How Hangtown got its name
 - o El Dorado Indian War (1850-1851)
 - Land Claims & Treaties
 - o Water Rights
 - Mining Claims



New Deal Ce Natural Reso 515 Main Stre

515 – Post Office

- Geology Sierra Nevada Geology & the "Motherlode"
- Mining History of mining until WWII
- Water Ditch systems, reservoirs & hydro-electric power
- Timber History of forest management & wood products
- WPA / CCC Works Progress Administration and Civilian Conservation Corps projects





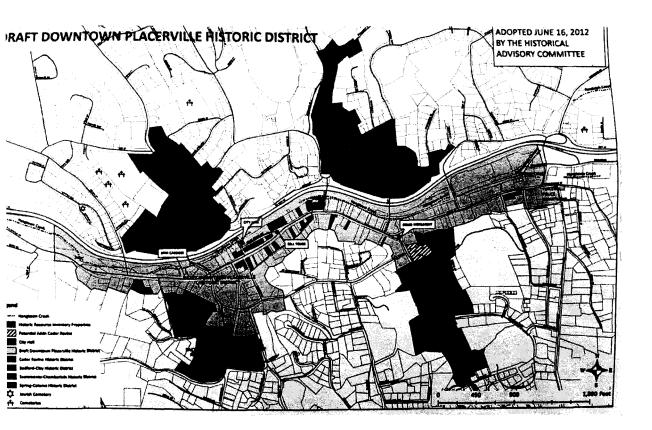
Trails & Transportation Center 525 Main Street

525 – Annex Building

- California National Historic Trail
- Pony Express National Historic Trail
- Lincoln Highway / Highway 50
- Southern Pacific Railroad







Placerville Hi District (1848

...represents the Gold Mini the discovery of gold in 18⁴ of non-essential gold minir order of the War Productic President Franklin D. Roose

- Residential Historical Districts (1981, ordinance 1280) Spring Street – Coloma Street * Bedford Avenue -Clay Street * Cedar Ravine * Sacramento Street – Cham
- Commercial Historic District (TBD)
- National Historic District / National Landmark (TBD)



EDC COB <edc.cob@edcc

COMMENTS ON TODAY'S AGENDA: Protect El Dorado County's Significant Historic Buildings - 4-21-20 Agenda - File #20-0544, Item #2 & #28

2 messages

Jennifer Chapman <jenchapman415@gmail.com>

Tue, Apr 21, 2020 at 7:30 AM To: Shiva Frentzen <bostwo@edcgov.us>, John Hidahl <bosone@edcgov.us>, Sue Novasel <bosfive@edcgov.us>, "Parlin, Lori" <bosfour@edcgov.us>, Brian Veerkamp <bosthree@edcgov.us>, Clerk of the Board <edc.cob@edcgov.us>, Donald Ashton <don.ashton@edcgov.us>

Cc: Sue Taylor <Sue-Taylor@comcast.net>, Nisenan Mewuk <tribalcouncil@eldoradonisenanmewuk.com>, LMP <kirkcallansmith@mindspring.com>, kkellum@mtdemocrat.net, Pat Lakey <plakey@mtdemocrat.net>. dhodson@mtdemocrat.net, dennis.shanahan@fox40.com, Ezra David Romero <ezra.romero@capradio.org>, Carolyn Gilmore <wildrose.ranch@icloud.com>, "Janssen, Heather" <heather.janssen@cbs.com>, Bill Tuikka <wtuikka@gmail.com>, Kara Brunzell <kara.brunzell@yahoo.com>, Merrilee Posner <maposner@yahoo.com>

April 21, 2020

El Dorado County Board of Supervisors 330 Fair Lane, Building A Placerville, California, 95667

RE: Open Forum Comments on Historic Buildings at 515 & 525 Main Street, Placerville -- 4-21-20 Agenda - File #20-0544, Item #2 & #28

Dear El Dorado County Supervisors,

In fairness to your constituents across El Dorado County whom you have a duty serve, please remove item #2 pertaining to 515 & 525 Main Street, Placerville from the consent calendar. and do not proceed with action item #28. The fate of these historic buildings needs to be the outcome of a transparent and genuine public process. They are part of a nationally significant historic district that represents the Gold Mining Period (1848-1942), from the discovery of gold in California to the end of non-essential gold mining in support of WWII under President Franklin D. Roosevelt.

1) By transferring these properties to the City of Placerville, the County would knowingly put them on a path that is aimed at destroying the historic integrity of the buildings, and the historic district they are a part of.

The City of Placerville and the El Dorado County Arts Council (aka Arts and Culture El Dorado) have been engaged in private collaboration to develop a "Master Plan" for these and other historic buildings without meaningful public involvement.

The City of Placerville has a track record of destroying historic assets:

a, it demolished the 1861 Ivv House where the Ivv House Archaeological Site still remains b. it condemned the 1855 Herrick Building which was restored by intervening citizens and the help of the state Office of Historic Preservation

b. it plans to destroy the historic context of the 1926 Druid Monument, remove it from its historic location, and destroy an associated 1926 bridge and remnant of the Lincoln Highway historic streetscape

4/21/2020

c. based on the work of City staff, the City's planning commission approved demolition of a 1899-1939 historic house in a residential historic district that is associated with the history of the timber industry

d. it failed to properly survey the Upper Broadway project area for archaeological resources which almost caused the destruction of a major Native American site last week

2) The County has an obligation to hear public comment before making this decision. As the current owner of these significant historic assets, the County has a critical role in ensuring their stewardship.

The Board of Supervisors and its constituents should be fully informed about these resources before any decisions are made.

Please review the attached Primary Record forms for 515 & 525 Main Street were developed by a historian / consultant who completed an initial survey of the Placerville Historic District for the Friends of Historic Hangtown. Also attached is a map of the Placerville Historic District proposed in 2012 by a Historical Advisory Committee which the City has inactivated.

<u>Please review</u> the attached "Alternative Master Plan" presentation (6 slides) for a summary of alternative concepts for these buildings, which is also online at:

https://1848gold.files.wordpress.com/2020/01/alternative-master-plan-v2-.pdf

<u>**Please review</u>** the July 2019 "Gateway to the Motherlode" presentation by the Wopumnes Tribe on behalf of El Dorado Mineral and Gem Society for another Alternative vision:</u>

https://www.realmiwoktribe.com/gateway-to-the-motherlode

<u>Please review</u> the website of the California Trail Interpretive Center in Elko, NV to consider a possible role for the BLM Motherlode Field Office in the destiny of these buildings:

https://www.californiatrailcenter.org/

<u>Please review</u> this background information on the New Deal era WPA mural located within the historic post office at 515 Main Street.

The "Living New Deal" Advisory Board should also be consulted about this building.

https://livingnewdeal.org/projects/el-dorado-das-office-mural-placerville-ca/

** The 1941 "Forest Genetics" mural located at 515 Main Street is about the timber industry in El Dorado County. The historic 1939 Post Office also reflects the programs of the New Deal. The Pony Express was the origin of the U.S. Postal Service, and has important history associated with Main Street Placerville as part of the Pony Express National Historic Trail.**

3) If and when, after being fully informed about its decision, the County proceeds with transferring these historic assets to the City of Placerville, it should only be with conditions that ensure historic preservation.


Please respect the local preservation advocacy and the public at large by a) removing action on 515 & 525 Main Street from the consent calendar (#2), and b) opposing action on any real estate negotiation or transfer of property until you c) hear public comment on this subject.

The underlying issue at hand is that the unrealized possibilities of heritage tourism as an alternative path to growth and development needs to be fully considered for El Dorado County before any more historic or prehistoric resources are destroyed.

Sincerely,

Jennifer Chapman /s/

Jennifer Chapman 2701 Clay Street Placerville, CA 95667



Wopumnes Tribe <tribalcouncil@eldoradonisenanmewuk.com> To: Jennifer Chapman <jenchapman415@gmail.com> Tue, Apr 21, 2020 at 8:11 AM

Cc: Shiva Frentzen <bostwo@edcgov.us>, John Hidahl <bosone@edcgov.us>, Sue Novasel <bosfive@edcgov.us>, "Parlin, Lori" <bosfour@edcgov.us>, Brian Veerkamp <bosthree@edcgov.us>, Clerk of the Board <edc.cob@edcgov.us>, Donald Ashton <don.ashton@edcgov.us>, Sue Taylor <Sue-Taylor@comcast.net>, LMP LMP LMP Lisa@tinsaucer.com>, Fran Duchamp
<francescaduchamp@att.net>, Evelyn <evelynvdr@gmail.com>, Kirk <kirkcallansmith@mindspring.com>, kkellum@mtdemocrat.net, Pat Lakey <plakey@mtdemocrat.net>, dhodson@mtdemocrat.net, dennis.shanahan@fox40.com, Ezra David Romero <ezra.romero@capradio.org>, Carolyn Gilmore <wildrose.ranch@icloud.com>, "Janssen, Heather" <heather.janssen@cbs.com>, Bill Tuikka <wtuikka@gmail.com>, Kara Brunzell <kara.brunzell@yahoo.com>, Merrilee Posner <maposner@yahoo.com>

[Quoted text hidden]

Tribal Council, Wopumnes Nisenan-Mewuk Tribe of El Dorado County www.RealMiwokTribe.com PO Box 1712 Shingle Springs, CA 95682 530-350-5075

CONFIDENTIALITY NOTICE: If you've received this email by mistake please let the sender know and delete it. This communication with its contents may contain confidential and/or legally privileged information. It is solely for the use of

4/21/2020

Edcgov.us Mail - COMMENTS ON TODAY'S AGENDA: Protect El Dorado County's Significant Historic Buildings - 4-21-20 Agenda - File ...

the intended recipient(s). Unauthorized interception, review, use or disclosure is prohibited and may violate applicable laws including the Electronic Communications Privacy Act.

Gateway to the Motherlode letter to BOS.pdf



EDC COB <edc.cob@edcgov.us>

File #20-0544, Item #2 & File# 20-0524, Item #28 on the April 21, 2020 Board of Supervisor's Agenda

1 message

Sue Taylor <sue-taylor@comcast.net> Reply-To: Sue Taylor <sue-taylor@comcast.net> Mon, Apr 20, 2020 at 7:36 PM

To: Shiva Frentzen <bostwo@edcgov.us>, John Hidahl <bosone@edcgov.us>, Sue Novasel <bosfive@edcgov.us>, "Parlin, Lori" <bosfour@edcgov.us>, Brian Veerkamp <bosthree@edcgov.us>, Donald Ashton <don.ashton@edcgov.us>, Clerk of the Board <edc.cob@edcgov.us>

A note to the Board of Supervisors and Don Ashton,

I appreciate Shiva having added the option back on May 8, 2018 to "explore all other options for the property" in order for a steering committee of organizations to have the opportunity to meet with Don Ashton and Laura Schwartz to discuss a plan for the Old Post Office and Utility Buildings.

I ask that item #2 be pulled from the Consent Calendar in order to have a discussion of the item prior to heading straight into closed session to negotiate with the City of Placerville.

It is not clear how this process works and where it actually is in the process. Our Steering Committee last meet with the CAO's office on July 9, 2019. In order for our organizations to have an audience with the Board did we need to also request a discussion to be held in closed session? When was this decided to actually send out offers for sale of the buildings? When does CEQA come into play? Prior to relinquishing stewardship of these buildings to the City, shouldn't the public be involved as to what the future use will be? Will the County require conditions be placed on the buildings in order to protect the historical elements still remaining inside the buildings?

We have been told that these items being voted on is not a final step in the process for the City of Placerville to acquire the buildings. If not then what is the next step? If so we ask that you pause to hear the presentation from the Steering Committee. There has been much time, money and energy put into the work we presented to the CAO Office by numerous people. Please give us a chance to make our plead.

Thank you, Sue Taylor EDCHS Building Preservation Chair