

PLANNING AND BUILDING DEPARTMENT

PLANNING DIVISION

www.edcgov.us/Government/Planning

PLACERVILLE OFFICE: 2850 Fairlane Court, Placerville, CA 95667 <u>BUILDING</u> (530) 621-5315 / (530) 622-1708 Fax <u>bldgdept@edcgov.us</u> <u>PLANNING</u> (530) 621-5355 / (530) 642-0508 Fax planning@edcgov.us LAKE TAHOE OFFICE: 924 B Emerald Bay Rd South Lake Tahoe, CA 96150 (530) 573-3330 (530) 542-9082 Fax

NOTICE OF AVAILABILITY OF A DRAFT ENVIRONMENTAL IMPACT REPORT FOR THE MONTANO DE EL DORADO PHASE I AND II MASTER PLAN (State Clearinghouse No. 2017072027)

Date:May 29, 2020To:Interested Agencies and IndividualsFrom:Planning and Building Department, Planning Division

The Planning and Building Department, Planning Division, as the Lead Agency, has prepared a Draft Environmental Impact Report (DEIR) for the proposed Montano De El Dorado Phase I and II Master Plan Project. The DEIR has been prepared in accordance with the California Environmental Quality Act (CEQA) (Public Resources Code [PRC] Sections 2100 et seq. and the CEQA Guidelines (14 California Code of Regulations [CCR] Sections 1500 et seq.).

DOCUMENT AVAILABILITY AND REVIEW PERIOD: This DEIR is available for public and agency review for a 45-day period beginning <u>Saturday, May 30, 2020 and ending Monday, July 13, 2020</u>. The purpose of this comment period is to consider the content of the DEIR and the potential environmental impacts that may result from project implementation, not the positive or negative attributes of the Project itself. Comments pertaining to the impact analysis, criteria and thresholds, mitigation measures, and alternatives presented in the DEIR will be considered by the County during preparation of the Final EIR (FEIR). The FEIR will include copies of comments and the County's responses to comments pertaining to the environmental analysis provided in the DEIR. The DEIR and supporting information may be reviewed and/or obtained at the following location:

Planning and Building Department- Planning Services Webpage: <u>https://www.edcgov.us/government/Planning</u>.

To comply with social distancing requirements and the stay at home order from Governor Gavin Newsom, the public counter at the Planning and Building Department and the County libraries identified below is closed until further notice. In the event the existing order is modified and/or lifted, copies of the DEIR may be available at one or more of the locations below:

El Dorado County Planning and Building Department 2850 Fairlane Court, Building C Placerville, CA 95667	El Dorado County Main Library 345 Fair Lane Placerville, California 95667	El Dorado County El Dorado Hills Library 7455 Silva Valley Pkwy. El Dorado Hills, CA 95762	El Dorado County Cameron Park Library 2500 Country Club Drive Cameron Park, CA 95682
---	--	---	---

All written public and agency comments on the DEIR must be received by 5:00 PM on <u>Monday, July 13, 2020</u> and should be directed to: El Dorado County Planning and Building Department, Planning Division, <u>Attention: Tom</u> <u>Purciel, 2850 Fairlane Court, Placerville, CA 95667</u>. Please include the name of the contact person of your agency, if applicable. Comments may be submitted via email to <u>montano@edcgov.us.</u> Comments submitted via email must either be included in the body text of the message or as an attachment in Microsoft® Word or Adobe® PDF format. Comments may also be submitted via fax to (530) 642-0508.

PUBLIC WORKSHOP: The DEIR is scheduled for a public workshop before the Planning Commission on <u>June 25</u>, <u>2020</u>. The purpose of this workshop is to present information on the DEIR and receive public input; **no action will be taken**. To subscribe to Planning Commission agendas and minutes visit:

<u>https://www.edcgov.us/Government/planning/Pages/planning_commission.aspx</u> and register your email address with the County's free email subscription service. When registering, please select "Planning Commission agenda" from the list of topics provided. Planning Commission agendas are posted online no less than 72 hours prior to the meeting at: <u>https://eldorado.legistar.com/Calendar.aspx</u>.

PROJECT INFORMATION

LOCATION:

The Montano De El Dorado existing Phase I and proposed Phase II Master Plan (project) is located in El Dorado Hills, California, an unincorporated area of El Dorado County, approximately 20 miles west of the City of Placerville. The project site is located approximately 0.5 miles south of U.S. Highway 50 on the east side of Latrobe road, 500 feet south of the intersection with White Rock Road (see Exhibits 1 and 2 in the Draft EIR). Access to the project site is provided from White Rock Road. Existing land uses adjacent to the project site include single-family residential uses along Monte Verde Drive (Creekside Greens Development) to the east/southeast and the commercial development of El Dorado Hills Town Center to the north. Latrobe Road borders the west/southwest boundary of the site with developed and undeveloped land located just west of Latrobe Road. The southernmost portion of the site tapers into a point just before the intersection of Latrobe Road and Monte Verde Drive. The project site is identified as Assessor's Parcel Number 118-010-012.

PROJECT DESCRIPTION:

The Phase I project site is an existing commercial center consisting of five structures totaling 39,645 square feet in size located on four parcels totaling 20.1 acres. Uses include retail, restaurants, and a bank.

The proposed Phase II project site is approximately 16.8 acres (731,808 square feet) of undeveloped nonnative grassland and ranges in elevation from approximately 575 to 640 feet above sea level sloping gently north to south.

Project Characteristics

1. Site Design

The Phase II expansion of the existing commercial center (Phase I of the Montano de El Dorado Master Plan) located south of the project site that would include additional retail space, an office building, a hotel, and a small amphitheater to host occasional events (see Exhibit 3). Architectural design of proposed Phase II would match the design of existing Phase I. Other than minor parking improvements, the Phase I site would remain unaffected.

The proposed retail element of the project consists of the development of eight buildings containing approximately 74,000 square feet (sq. ft.) of retail space. These buildings would range in size from 3,200 sf to 30,000 sf with suite sizes ranging from 1,000 sq. ft. to a maximum of 30,000 square feet. As shown in Exhibit 3, the retail buildings would be dispersed along the eastern and western boundaries of the site with one of the retail buildings located near the center of the site. The retail buildings would be between 24 and 50 feet in height, with some architectural elements reaching 70 feet in height.

A proposed office building containing approximately 6,000 sq. ft. of office space would be in the southernmost portion of the site with a maximum height of 43 feet.

An approximate 63,000 square foot hotel is proposed on the north-western portion of the project site at Latrobe Road (south of the existing Pottery World Building). The hotel would include up to 99 guest rooms, two ground level conference rooms (approximately 1,000 square feet each), a lobby area, and other typical amenities featured in boutique non-full-service hotels (e.g., a small sundry sales area and minimal bar area). The hotel building would be diagonally positioned along the western boundary of the project site. To compensate for hillside elevation variations, the hotel would be terraced where the parking area on the north side of the building is at the second level of the hotel and the west side of the building hosts the main entrance at the first level with the porte-cochere facing the proposed

main signalized entrance to the shopping center is at Post Street and Latrobe Road. The hotel would be four-stories and 47 feet in height, with some architectural elements reaching 52 feet in height.

A small amphitheater is proposed near the center of the site to host occasional local events for the El Dorado Hills community and others who are visiting the area. Typical events may include plays, music, and local celebrations. The amphitheater would be constructed in a lowered grade configuration to minimize and contain noise levels from travelling into nearby neighborhoods. Specifically, the stage area would be located approximately 15 feet lower than the top of the viewing area to the south, and approximately 20 feet lower than the grade level of a retail building proposed just north (see Exhibit 3). Sound barrier walls would surround the stage at approximately 20 feet below grade on three sides and heavy landscaping would further dampen noise as well as add ambiance. The seating area facing the stage would be a combination concrete/grass "step down" area that gradually transitions to the lowered stage area.

2. Access, Circulation, and Parking

The north entrance to the project would be at the existing signalized Post Street and White Rock Road intersection that introduces an extension of Post Street southward to the proposed Latrobe Road entrance. The primary roadway that bisects through the shopping center would be Post Street, which will extend from the currently constructed Post Street at White Rock Road extending southward through the plaza and terminating at the proposed new signalized Latrobe Road entrance. An existing secondary point of ingress/egress (right in/right out only) for the existing retail center is located along White Rock Road. A proposed secondary point of ingress/egress (right in/right out only) is proposed on Latrobe Road near the southern tip of the project site. Approximately 534 new parking spaces would be created to serve the site. Pedestrian circulation includes a sidewalk extension and connection to Monte Verde Way.

3. Improvements and Infrastructure

The project would extend infrastructure into the site to serve the proposed commercial use, including an off-site sewer facility improvement along Golden Foothill Parkway. Parking lot and building lighting would be "night sky friendly" consistent with Montano de El Dorado Phase 1. During installation of outdoor lighting at the project site, outdoor lighting at the existing retail center would be converted from incandescent to light-emitting diode (LED) to conform with proposed LED outdoor lighting of the project site. Water-efficient landscaping, including parking lot shade trees, would be provided throughout the site and consistent with the character of surrounding landscaping. Future improvements would also include on-site signage based on an approved sign program for the project parcels consistent with Chapter 130.36 (Signs) of County Code.

4. Outdoor Special Events

The project includes outdoor special events within existing Phase I and within the proposed amphitheater and parking lots within Phase II. Events at the proposed amphitheater would not conduct music more than once per week and would not be in operation for any music, plays, and presentations later than 9:00 p.m. All events would end no later than 9:00 p.m. except occasional outdoor movie nights (April-September) which would end at 10:00 p.m.

Potential outdoor events could consist of uses either the same or similar to the following:

Typical Month	Typical Events	Typical Location on Site - (see DEIR Figure 2-14)	Attendance Estimate
January	 Community Blood Drive at the Amphitheater 	Red	100
February	 Bridal Fashion Show at the Amphitheater 	Red	100
March	 Fashion Show at the Amphitheater Montano Chile Cookoff/plaza Wide Craft Fair Charity Event 	Red Green	100 200
April	► Easter Event/Egg Hunt	Orange	100

Table 2-11 Sample Outdoor Special Events Schedule (Illustrative Only)

Typical Month	Typical Events	Typical Location on Site - (see DEIR Figure 2-14)	Attendance Estimate
	 Monday Movie at Montano - Amphitheater 	Red	75
	 St. Patrick's Day Event 	Purple	75
May	 Memorial Day Music - Amphitheater 	Red	150
	 El Dorado Music Theater (EDMT) Play (4 days) 	Red	150
	► Local Wine Crush and Arts Festival	Green	350
	 Monday Movie at Montano - Amphitheater 	Red	75
	 Amphitheater Music – limited amplification 5:30pm-8:30pm 	Red	75
June	► Farmers Market 2 nd Saturday	Orange	175
	 Taste of El Dorado County – Food, Wine, and Crafts 	Green	150
	Monday Movie at Montano - Amphitheater	Red	75
	 Amphitheater Music – limited amplification 5:00 pm-8:00 pm 	Red	150
July	► July 4 th Celebration in Coordination with Town Center	Orange	300
	► Farmers Market 2 nd Saturday	Orange	175
	 Amphitheater Music – limited amplification 5:30pm-8:30pm (Saturdays) 	Red	150
	 Monday Movie at Montano - Amphitheater 	Red	150
August	► Farmers Market 2 nd Saturday	Orange	175
	 El Dorado Music Theater (EDMT) Play - Amphitheater 	Red	150
	 Amphitheater Music – limited amplification 5:30pm-8:30pm (Saturdays) 	Red	150
	 Perks and Paws Festival to Benefit Humane Society 	Orange	300
	 Monday Movie at Montano - Amphitheater 	Red	75
September	► 9/11 Patriots/Veterans Event	Blue	150
	► Farmers Market 2 nd Saturday	Orange	175
	 Monday Movie at Montano - Amphitheater 	Red	75
	 Amphitheater Music – limited amplification 5:30pm-8:30pm (Saturdays) 	Red	75
•	 Oktoberfest (2-4 days) Primarily at 36 Handles Pub. 	Purple	350
	Craft Brew Tasting and Blue Grass	Green	50
October	 Monday Movie at Montano - Amphitheater 	Red	50
	► Classic Car Show	Orange	150
November	 Cornish Craft Festival and Merchant Each Saturday (Thanksgiving to Christmas) Plaza Wide 	Phase I and II	250
	► Talent Show to Benefit Charity Groups	Red	150
December	 Cornish Craft and Merchant Festival Each Saturday (Thanksgiving to Christmas) Plaza Wide 	Phase I and II	250
	 Christmas Special/Charity Event 	Phase I and II	250

Table 2-11 Sample Outdoor Special Events Schedule (Illustrative Only)



Anticipated Locations of Proposed Special Events (Circled) [From DEIR Figure 2-14]

Proposed Entitlement Requests:

- A Rezone (Z15-0002) of the 16.85-acre Phase II property from Regional Commercial- Design Control (CR-DC) to Regional Commercial- Planned Development;
- A Commercial Tentative Parcel Map (P15-0006) on the 16.85-acre Phase II parcel creating a total of 12 commercial lots, ranging from 0.72 acres to 3.48 acres in size, as part of the proposed Montano De El Dorado Phase 2 Development Plan; and
- A Planned Development Permit (PD15-0004) for the existing Montano De El Dorado Phase 1 Development and the proposed Phase II expansion. The proposed Phase 2 of the development would include approximately 74,000 square feet of retail/commercial space within eight buildings, 6,000 square feet of office space, 63,000 square feet, 99-room hotel, and an amphitheater.
- Modifications to an existing Conditional Use Permit (S17-0015) for Phase I to allow outdoor special events and office uses within existing Phase 1 and the proposed Phase II.

Additional project information can be accessed via the following web link, using a search by project number:

https://edc-trk.aspgov.com/etrakit/Search/project.aspx

Significant Environmental Effects:

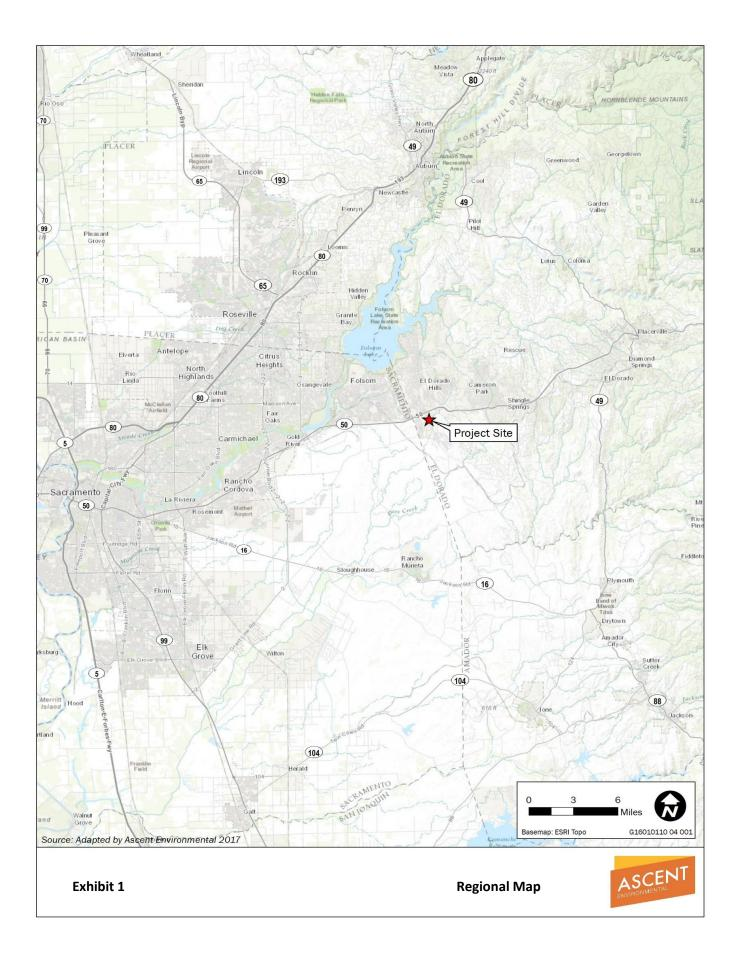
Significant environmental effects addressed in the Draft Environmental Impact Report (DEIR) include Aesthetics, Air Quality, Biological Resources, Cultural and Tribal Cultural Resources, Greenhouse Gas Emissions, Noise and Vibration and Transportation/Traffic.

Attachments:

Exhibit 1 – Regional Map

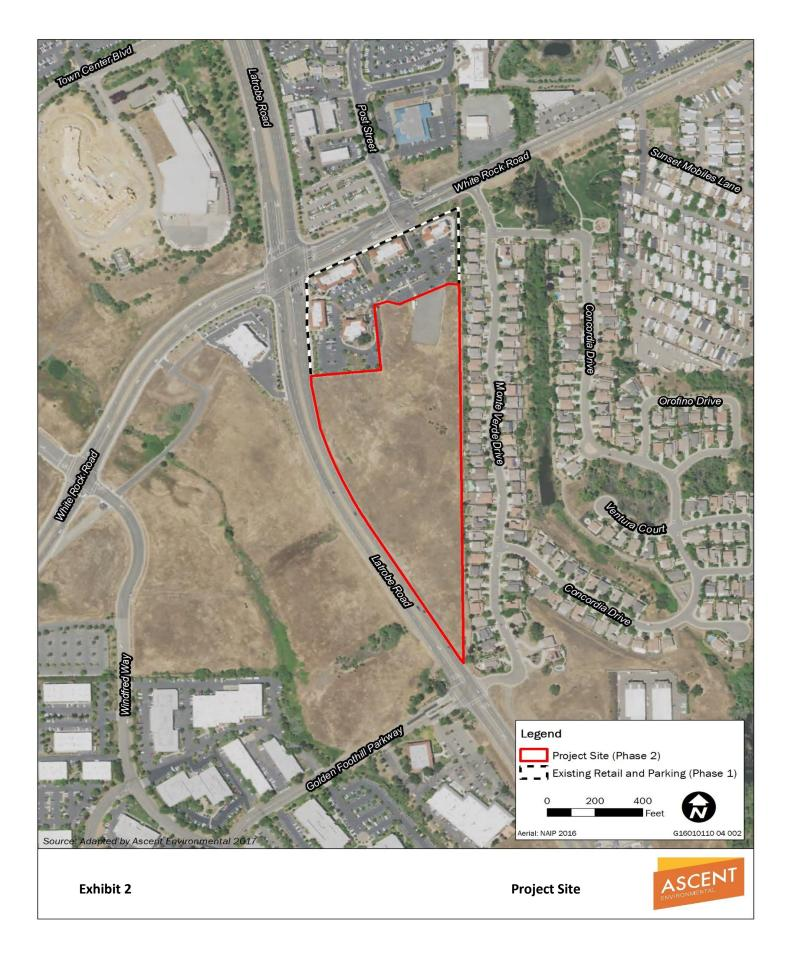
Exhibit 2 – Project Site

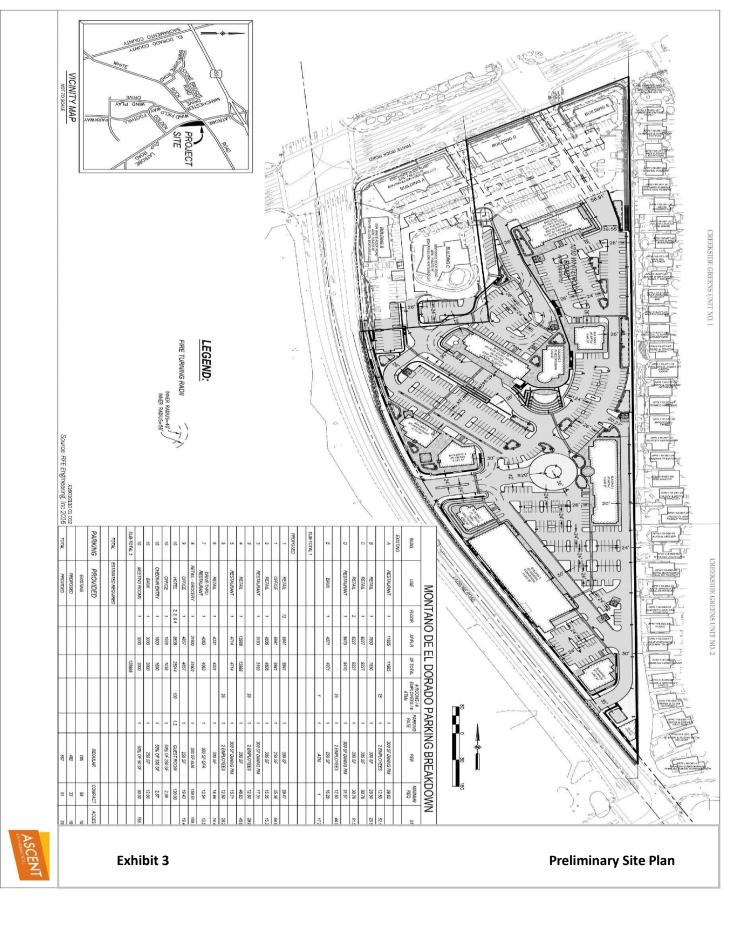
Exhibit 3 – Preliminary Site Plan



Montano De El Dorado Phase I and II Master Plan Notice of Availability (NOA) May 29, 2020 Page 6 of 8

20-0786 A 6 of 8





Montano De El Dorado Phase I and II Master Plan Notice of Availability (NOA) May 29, 2020 Page 8 of 8