RECORDING REQUESTED BY AND WHEN RECORDED MAIL TO:

County of El Dorado Department of Transportation Attn: ROW Unit 2850 Fairlane Ct. Placerville, CA 95667

APN: Por. 084-030-014 Seller: Sher Project #: 77126

Mail Tax Statements to above. Exempt from Documentary Tax Transfer Per Revenue and Taxation Code 11922 Above section for Recorder's use

GRANT DEED

FOR VALUABLE CONSIDERATION, receipt of which is hereby acknowledged, Benjamin D. Sher, Trustee of the Benjamin D. Sher Living Trust dated 10/28/1996, hereinafter referred to as "Grantor," grants to the COUNTY OF EL DORADO, a political subdivision of the State of California, hereinafter referred to as "County", in fee, all that certain real property situate in the unincorporated area of the County of El Dorado, State of California,

Described in Exhibit 'A' and depicted in Exhibit 'B' attached hereto and made a part hereof, which description is by this reference incorporated herein.

Easement Reservation

Grantor reserves to itself, as well its successors and assigns, lessees and licensees, a non-exclusive easement appurtenant, which shall run with the land, over the acquisition area described above for the following purposes only:

- To use the existing driveway/private road located within the easement area for vehicular and pedestrian ingress and egress, so long as that use does not unreasonably interfere with County's use of the property. This use does not include parking.
- 2. To use the existing driveway/private road located within the easement area to install and maintain utilities, provided that use does not unreasonably interfere with County's use of the property.

This easement granted will be permanent and perpetual.

The easement area is the area shown and described on Exhibit A4 & B4 attached hereto and made a part hereof, which description is by this reference incorporated herein in favor of the parcels listed below and described as:

The North half of the Southwest quarter of the Northeast quarter of Section 28, Township 11 North, Range 11 East, M.D.B.&M.

APN: 084-030-14

and;

The parcel described in the recorded deed on file at the El Dorado County Recorder's Office number 2017-0011194-00 as:

All that portion of the Southeast quarter of the Northwest quarter of Section 28, Township 11 North, Range 11 East, M.D.M., California, according to the Official Plat of the survey of the said line, returned to the General Land Office by the Surveyor-General, described as follows:

Beginning at a 1 1/2 inch capped iron pipe stamped L.S. 3750 set at the Southwest corner of the South half of the Southeast quarter of the Northwest quarter of said Section 28; thence from said point of beginning along the West line of the East half of the Southeast quarter of said Section 28, North 8 degrees 07' 23" West 1276.09 feet to the East- West centerline of the Northwest quarter of said Section 28; thence along said East- West centerline, North 88 degrees 36' 37" East 1374.50 feet to the West line of the parcel of land described in that certain Deed to Robert R. and Esther H. Selfridge, recorded in the Office of the El Dorado County Recorder, in Book 1171 of Deeds at page 374; thence along last said East line South 6 degrees 39' 46" East 1289.60 feet to the center of Section 28; thence along last South line South 89 degrees 19' 37" West 1343.95 feet, to the point of beginning.

A.P.N.: 084-030-13

Federal Funding Provisions

County will use federal funds for the acquisition of the land rights for this Project. County has entered into a Master Agreement, Administering Agency – State Agreement for Federal Aid Projects, Agreement No. 03-5925F15, effective October 18, 2016. County has agreed to comply with the terms and conditions of that Agreement, which include compliance with all Fair Employment Practices and with all Nondiscrimination Assurances as are contained in said Master Agreement.

TO HAVE AND TO HOLD said lands and interests therein unto COUNTY OF EL DORADO and its successors forever, subject, however, to the covenant, conditions, restrictions and reservations herein contained as follows, which will remain in effect for the period during which the real property or structures are used for a purpose for which federal financial assistance is extended or for another purpose involving the provision of similar services or benefits and shall be binding on COUNTY OF EL DORADO, its successors and assigns.

COUNTY OF EL DORADO does hereby covenant and agree as a covenant running with the land for itself, successors and assigns, that:

(a) no person shall on the grounds of race, color, sex, national origin, religion, age or disability, be excluded from participation in, be denied the benefits of, or be otherwise subjected to discrimination with regard to any facility located wholly or in part on, over, or under such lands hereby conveyed; and

(b) COUNTY OF EL DORADO shall use the lands and interests in land so conveyed, in compliance with all requirements imposed by or pursuant to Title 49, Code of Federal Regulations, Department of Transportation, Subtitle A, Office of the Secretary, Part 21, Non-discrimination in federally-assisted programs of the Department of Transportation – Effectuation of Title VI of the Civil Rights Act of 1964, and as Regulations may be amended; and

(c) in the event of breach of any of the above-mentioned nondiscrimination conditions, and only after determination that it is necessary in order to effectuate the purposes of Title VI of the Civil Rights Act of 1964, the U.S. Department of Transportation shall have a right to re-enter said lands and facilities on said land, and the above-described land and facilities shall thereon revert to and vest in and become the absolute property of the U.S. Department of Transportation and its assigns as such interest existed upon COUNTY OF EL DORADO's acquisition.

IN WITNESS WHEREOF, Grantor has herein subscribed its name on this $\frac{14^{44}}{14^{44}}$ day of $\frac{14^{44}}{14^{44}}$ day of

GRANTOR: Benjamin D. Sher, Trustee of the Benjamin D. Sher Living Trust dated 10/28/1996

Sher, Trustee

(All signatures must be acknowledged by a Notary Public)

EXHIBIT 'A'

All that certain real property situate in the North Half of the Southwest Quarter of the Northeast Quarter of Section 28, Township 11 North, Range 11 East, Mount Diablo Meridian, County of El Dorado, State of California, being a portion of the parcel described in that certain document number 2016-35637 filed in the official records of El Dorado County and as shown as Tract 1 on that certain Record of Survey filed in Book 19 of Surveys, Page 73 in said county more particularly described as follows:

AREA 1:

BEGINNING at a point on the northerly line of said parcel which bears South 88°38'06" West, 496.61 feet from the Northeast corner thereof; thence from said POINT OF BEGINNING continuing along said northerly line South 88°38'06" West, 237.71 feet to the beginning of a non-tangent curve concave southwesterly having a radius of 542.00 feet; thence southeasterly along said curve through a central angle of 14°54'04" an arc distance of 140.96 feet, said curve being subtended by a chord which bears South 61°53'20" East, 140.56 feet; thence South 35°33'42" West, 20.00 feet to the beginning of a non-tangent curve concave southwesterly having a radius of 522.00 feet; thence southeasterly along said curve through a central angle of 3°53'38" an arc distance of 35.48 feet, said curve being subtended by a chord which bears South 52°29'29" East, 35.47 feet; thence South 50°32'40" East, 223.87 feet; thence South 39°27'20" West, 46.45 feet; thence South 50°32'40" East, 126.54 feet; thence North 39°27'20" East, 212.90 feet; thence North 50°32'40" West, 126.54 feet; thence South 39°27'20" West, 46.45 feet; thence North 50°32'40" West, 218.60 feet; thence North 39°27'20" East, 26.49 feet to the POINT OF BEGINNING. Containing 64,443 square feet (1.48 acres) more or less.

TOGETHER WITH:

AREA 2:

BEGINNING at the Southeast corner of said parcel; thence along the easterly line of said parcel North 5°14'09" West, 143.75 feet; thence leaving said easterly line South 39°27'20" West, 159.92 feet; thence South 50°32'40" East, 33.46 feet to the southerly line of said parcel; thence along said southerly line North 88°58'37" East, 88.92 feet to the POINT OF BEGINNING. Containing 9,050 square feet (0.21 acres) more or less.

-End of Description-

See Exhibit 'B' attached hereto and made a part hereof.

The Basis of Bearings of the above description is grid North. Distances used in the above description are grid distances. Divide distances by 0.999845 to obtain ground distances.

Page 1 of 2

The purpose of the above description is to describe that portion of said parcel as a right of way for road purposes.

alla

Joseph C. Neely, P.L.S. 9026 Associate Land Surveyor El Dorado County Department of Transportation

10/14/19 Dated



Page 2 of 2

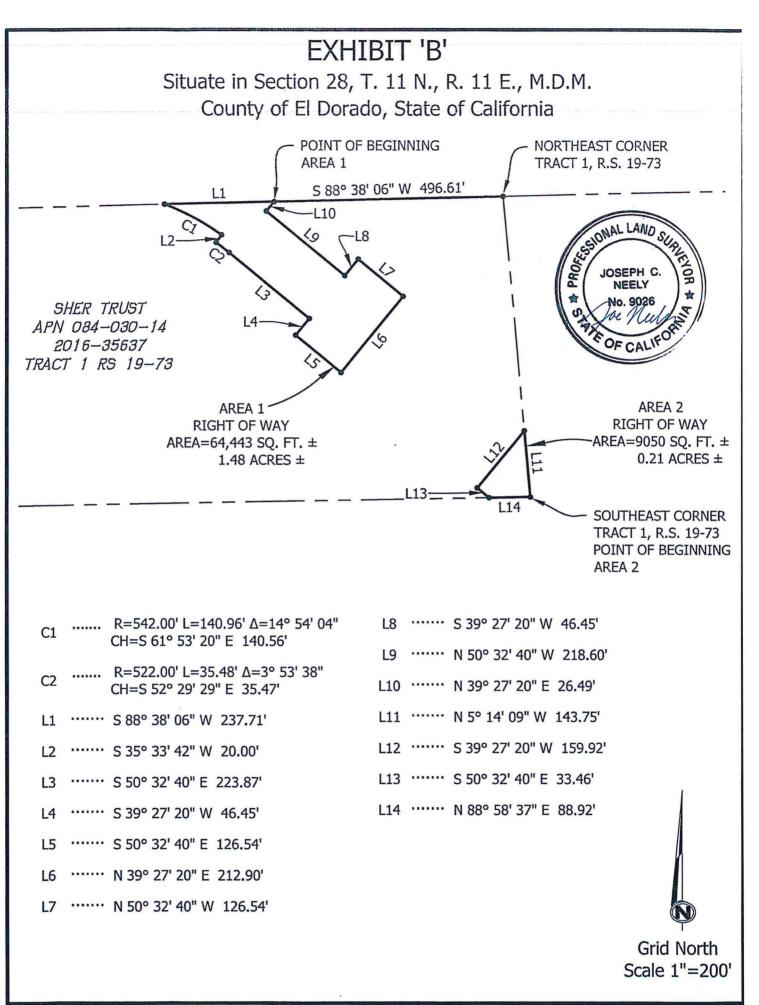


EXHIBIT 'A4'

All that certain real property situate in the North Half of the Southwest Quarter of the Northeast Quarter of Section 28, Township 11 North, Range 11 East, Mount Diablo Meridian, County of El Dorado, State of California, being a portion of the parcel described in that certain document number 2016-35637 filed in the official records of El Dorado County and as shown as Tract 1 on that certain Record of Survey filed in Book 19 of Surveys, Page 73 in said county more particularly described as follows:

COMMENCING at the Northeast corner of said parcel; thence along the northerly line of said parcel South 88°38'06" West, 496.61 feet; thence leaving said northerly line South 39°27'20" West, 26.49 feet; thence South 50°32'40" East, 130.60 feet to the POINT OF BEGINNING; thence continuing South 50°32'40" East, 55.50 feet; thence South 83°20'22" West, 110.48 feet; thence South 67°02'05" West, 45.55 feet; thence North 50°32'40" West, 45.13 feet; thence North 67°02'05" East, 72.17 feet; thence North 83°20'22" East, 77.74 feet to the POINT OF BEGINNING. Containing 6,119 square feet (0.14 acres) more or less.

-End of Description-

See Exhibit 'B4' attached hereto and made a part hereof.

The Basis of Bearings of the above description is grid North. Distances used in the above description are grid distances. Divide distances by 0.999845 to obtain ground distances.

The purpose of the above description is to describe that portion of said parcel as an easement for private road purposes.

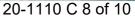
Joseph C. Neely, P.L.S. 9026

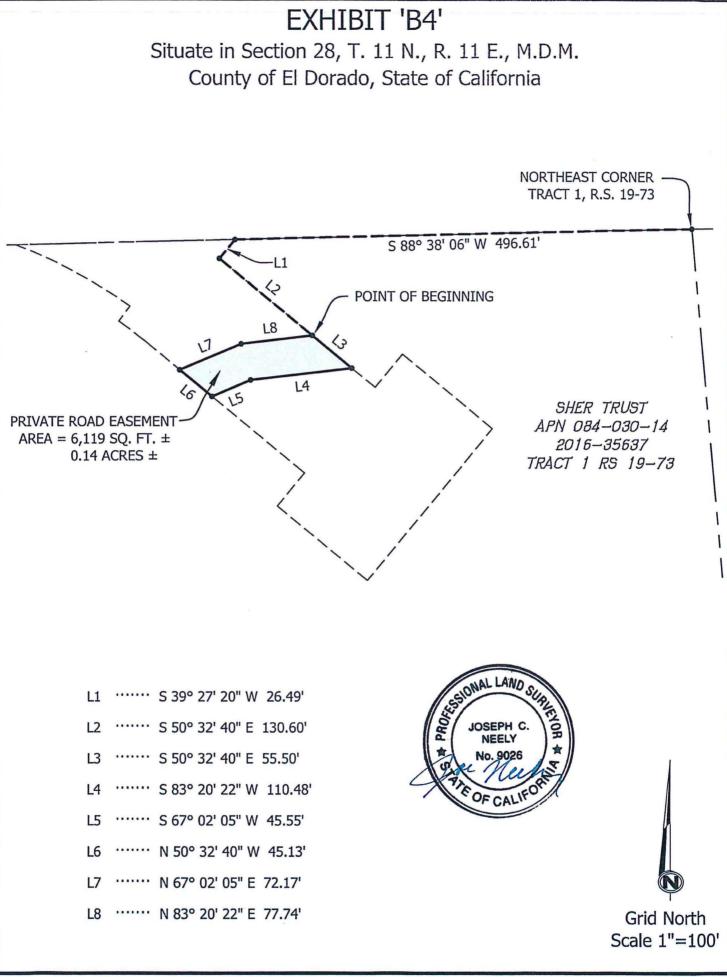
Joseph C. Neely, P.L.S. 9026 Associate Land Surveyor El Dorado County Department of Transportation

Date 7/15/2020



Page 1 of 1





CALIFORNIA ALL PURPOSE ACKNOWLEDGMENT

A notary public or other officer completing this certificate verifies only the identity of the individual who signed the document to which this certificate is attached, and not the truthfulness, accuracy, or validity of that document.

STATE OF CALIFORNIA }
COUNTY OF El Dorado
On <u>8-14-2020</u> before me,Kyle LassnerNotary Public,
Date (here insert name and title of the officer)
personally appeared <u>Benjamin</u> D. Sher
who proved to me on the basis of satisfactory evidence to be the person(s) whose name(s) is/are subscribed to the within instrument and acknowledged to me that he/she/they executed the same in his/hef/their authorized capacity(ies), and that by his/hef/their signature(s) on the instrument the person(s), or the entity upon behalf of which the person(s) acted, executed the instrument. I certify under PENALTY OF PERJURY under the laws of the State of California that the foregoing paragraph is true and correct. WITNESS my hand and official seal.
Signature:
OPTIONAL
Description of Attached Document
Title or Type of Document: <u>Grant Deed</u> Number of Pages: <u>8</u>
Document Date: <u>8-14-2020</u> Other: <u>5</u>
2015 Apostille Service, 707-992-5551 www.CaliforniaApostille.us California Mobile Notary Network www.CAMNN.com

RECORDING REQUESTED BY AND WHEN RECORDED RETURN TO:

County of El Dorado Board of Supervisors 330 Fair Lane Placerville, CA 95667

APN: Por. 084-030-014 Seller: Sher Project #: 77126

CERTIFICATE OF ACCEPTANCE

This is to certify that the interest in real property conveyed by the Grant Deed _____, 20____, from Benjamin D. Sher, Trustee of the dated Benjamin D. Sher Living Trust dated 10/28/1996, is hereby accepted by order of the County of El Dorado Board of Supervisors and the grantee consents to the recordation thereof by its duly authorized officer.

APN: 084-030-014

Dated this _____ day of _____, 20____.

COUNTY OF EL DORADO

By:

Brian K. Veerkamp, Chair Board of Supervisors

ATTEST:

Clerk of the Board of Supervisors

By: _____ Deputy Clerk