ACQUISITION AGREEMENT FOR PUBLIC PURPOSES

This Agreement ("Agreement") is made by and between THE COUNTY OF EL DORADO, a political subdivision of the State of California ("County"), and **Kathleen Bell, who acquired title as Kathleen Stymeist, as her sole and separate property,** referred to herein as ("Seller"), with reference to the following facts:

RECITALS

- A. Seller owns that certain real property located in an unincorporated area of the County of El Dorado, California, a legal description of which is attached hereto as Exhibit A (the "Property").
- B. Seller desires to sell and County desires to acquire for public purposes, a portion of the Property, in Fee by Grant Deed as described and depicted in Exhibit B and the exhibits thereto, a Slope and Drainage Easement as described and depicted in Exhibit C and the exhibits thereto, a Public Utilities Easement as described and depicted in Exhibit D and the exhibits thereto, and a Temporary Construction Easement as described and depicted in Exhibit E and the exhibits thereto, all of which are attached hereto and collectively referred to hereinafter as "the Acquisition Properties," on the terms and conditions herein set forth.

NOW, THEREFORE, in consideration of the mutual covenants and conditions herein contained, the parties hereto agree as follows:

Seller 1

AGREEMENT

1. ACQUISITION

Seller hereby agrees to sell to County and County, upon approval by Board of Supervisors, hereby agrees to acquire from Seller, the Acquisition Properties, as described and depicted in the attached Exhibits B, C, D, and E and the exhibits thereto. The terms of the Temporary Construction Easement shall be the terms set forth in Exhibit E, which is attached hereto and hereby incorporated by reference and made a part hereof. The Temporary Construction Easement is for a period of 84 months from the date of full execution of this Agreement. Construction is anticipated to take 84 months.

2. JUST COMPENSATION

The just compensation for the Acquisition Properties is in the amount of \$16,513 for the Fee Title, \$14,284 for the Slope and Drainage and Public Utility Easements, and \$8,595 for the Temporary Construction Easement, for a total amount of \$39,392 rounded to \$39,400 (thirty-nine thousand four-hundred dollars, exactly) which represents the total amount of compensation to Seller.

3. ESCROW

The acquisition of the Acquisition Properties shall be consummated by means of Escrow No. P-382818 which has been opened at Placer Title Company ("Escrow Holder"). This Agreement shall, to the extent possible, act as escrow instructions. The parties shall execute all further escrow instructions required by Escrow Holder. All such further escrow instructions, however, shall be consistent with this Agreement, which shall control. The "Close of Escrow"

Seller 1

is defined to be the recordation of the Grant Deed and Easement Deeds from Seller to County for the Acquisition Properties. Seller and County agree to deposit in escrow all instruments, documents, and writings identified or reasonably required to close escrow. The escrow must be closed no later than August 31, 2021 unless the closing date is extended by mutual agreement of the parties pursuant to the terms of this Agreement.

4. ESCROW AND OTHER FEES

County shall pay:

- A. The Escrow Holder's fees; and
- B. Recording fees, if applicable; and
- C. The premium for the policy of title insurance; and
- D. Documentary transfer tax, if any; and
- E. All costs of executing and delivering the Grant Deed and Easement Deeds; and
- F. All costs of any partial reconveyances of deeds of trust, if any.

5. <u>TITLE</u>

Seller shall by Grant Deed and Easement Deeds convey to the County, the Acquisition Properties free and clear of title defects, liens, encumbrances, taxes, and deeds of trust. Title

- A. Covenants, conditions, restrictions and reservations of record, if any; and
- B. Easements or rights of way over the land for public or quasi-public utility or public road purposes, as contained in Placer Title Company Preliminary Report Order No.
 P-382818, July 30, 2020, if any; and

Seller 1

C. Exceptions 1, 2, and 3 paid current and subject to items 4, 5, 6, 7, 8, 9, 10, 11, 12, 13, and 14 as listed in said preliminary title report.

Seller agrees all other exceptions to title will be removed prior to Close of Escrow. County will obtain a California Land Title Association standard policy of title insurance in the amount of the Purchase Price showing title vested in the County, insuring that title to the Acquisition Properties is vested in County free and clear of all title defects, liens, encumbrances, conditions, covenants, restrictions, and other adverse interests of record or known to Seller, subject only to those exceptions set forth hereinabove.

6. AGREEMENT DECLARING RESTRICTIVE COVENANTS (ADRC)

Seller acknowledges that County will use federal/state/local funds for the acquisition of the land rights for this Project. County has entered into a Master Agreement, Administering Agency – State Agreement for Federal Aid Projects, Agreement No. 03-5925F15, effective October 18, 2016. County has agreed to comply with the terms and conditions of that Agreement, which include compliance with all Fair Employment Practices and with all Nondiscrimination Assurances as are contained in said Master Agreement, including the addition of certain covenants as contained in the Grant Deed and Easement Deeds being conveyed by Seller, and as shown in Exhibits B, C, D, and E and the exhibits thereto, attached hereto and incorporated by reference herein.

7. WARRANTIES

Seller warrants that:

A. Seller owns the Property, free and clear of all liens, licenses, claims, encumbrances,

Seller 1/

easements, and encroachments on the Property from adjacent properties, encroachments by improvements on the Property onto adjacent properties, and rights of way of any nature, not disclosed by the public record.

- B. Seller has no knowledge of any pending litigation involving the Property.
- C. Seller has no knowledge of any violations of, or notices concerning defects or noncompliance with, any applicable code statute, regulation, or judicial order pertaining to the Property.
- D. All warranties, covenants, and other obligations described in this contract section and elsewhere in this Agreement shall survive delivery of the deeds.

8. MORTGAGES, DEEDS OF TRUST

Any or all monies payable under this Agreement, up to and including the total amount of unpaid principal and interest on notes secured by mortgages or deeds of trust, if any, and all other amounts due and payable in accordance with the terms and conditions of said trust deeds or mortgages shall, upon demands be made payable to the mortgagees or beneficiaries to furnish Seller with good and sufficient receipt showing said monies credited against the indebtedness secured by said mortgages or deeds of trust.

9. PRORATION OF TAXES

All real property taxes shall be prorated in accordance with Revenue and Taxation Code Section 4986 as of the Close of Escrow. Seller authorizes Escrow Holder to deduct and pay from the just compensation any amount necessary to satisfy any delinquent taxes due, together with penalties and interest thereon, which shall be cleared from the title to the

Seller 1

Property prior to Close of Escrow. Escrow Holder shall deduct and pay from the just compensation any pro-ration credits due to County for real property taxes and assessments directly to the County of El Dorado Tax Collector's Office in lieu of refunding such amounts to County through escrow.

10. ASSESSMENTS

It is agreed that Seller shall be responsible for the payment of any assessments, bonds, charges, or liens imposed upon the Property by any federal, state, or local government agency, Seller agrees to indemnify and hold County harmless from any claim arising there from. Seller authorizes Escrow Holder to deduct and pay from the just compensation any amount necessary to satisfy any delinquent assessments, bonds, charges, or liens, together with penalties and interest thereon, which shall be cleared from the title to the Property prior to Close of Escrow.

11. NO ENVIRONMENTAL VIOLATIONS

Seller represents that, to the best of Seller's knowledge, Seller knows of no fact or circumstance which would give rise to a claim or administrative proceeding that the Property is in violation of any federal, state, or local law, ordinance, or regulation relating to the environmental conditions on, under, or about the Property, including, but not limited to, soil and groundwater contamination.

12. POSSESSION

It is agreed and confirmed by the parties hereto that notwithstanding other provisions in this Agreement, the right to possession and use of the Acquisition Properties by the County or

Seller

County's contractors or authorized agents, for the purpose of performing activities related to and incidental to the construction of improvements for the Diamond Springs Parkway Phase-1B Project CIP No. 72334, inclusive of the right to remove and dispose of any existing improvements, shall commence upon the last date of execution of this Agreement by Seller and County. The amount of the just compensation shown in Section 2 herein includes, but is not limited to, full payment for such possession and use, including damages, if any, from said date.

13. WAIVER OF AND RELEASE OF CLAIMS

This Agreement is full consideration for all claims and damage that Seller may have relating to the public project for which the Acquisition Properties are conveyed and purchased, and Seller hereby waives any and all claims of Seller relating to said project that may exist on the date of this Agreement.

14. <u>COUNTERPARTS</u>

This Agreement may be executed in one or more counterparts, each of which shall be an original and all of which together shall constitute one and the same instrument.

15. <u>REAL ESTATE BROKER</u>

Seller has not employed a broker or sales agent in connection with the sale of the Acquisition Properties, and Seller shall indemnify, defend and hold the County free and harmless from any action or claim arising out of a claimed agreement by Seller to pay any commission or other compensation to any broker or sales agent in connection with this transaction.

Seller 7

16. ITEMS TO BE DELIVERED AT CLOSE OF ESCROW

- A. Seller shall execute and deliver to Escrow Holder the Grant Deed and Easement Deeds for the Acquisition Properties prior to the Close of Escrow, for delivery to the County at Close of Escrow.
- B. County shall deliver to Escrow Holder prior to the Close of Escrow, for delivery or disbursement at Close of Escrow, funds in an amount equal to those shown in Section 2, together with County's Certificate/s of Acceptance to be attached to and recorded with the Grant Deed and Easement Deeds.
- C. Escrow Holder shall:
 - (i) Record the Grant Deed and Easement Deeds for the Acquisition Properties described and depicted in Exhibit B, C, D, and E and the exhibits thereto, together with County's Certificate(s) of Acceptance.
 - (ii) Cause the policy of title insurance to be issued.
 - (iii) Deliver the just compensation to Seller.

17. TIME IS OF THE ESSENCE

Time is of the essence to this Agreement. This Agreement may not be extended, modified, altered, or changed except in writing signed by County and Seller.

18. BEST EFFORTS

County and Seller shall act in good faith and use their best efforts after the effective date hereof to ensure that their respective obligations hereunder are fully and punctually performed. County and Seller shall perform any further acts and execute and deliver any

Seller

other documents or instruments that may be reasonably necessary to carry out the provisions of this Agreement.

19. NOTICES

All communications and notices required or permitted by this Agreement shall be in writing and shall be deemed to have been given on the earlier of the date when actually delivered to Seller or County by the other or three (3) days after being deposited in the United States mail, postage prepaid, and addressed as follows, unless and until either of such parties notifies the other in accordance with this paragraph of a change of address:

- SELLER: Kathleen Bell 901 Shadow Hills Dr Grants Pass, OR 97526
- COUNTY: County of El Dorado Board of Supervisors Attention: Clerk of the Board 330 Fair Lane Placerville, CA 95667
- COPY TO: County of El Dorado Department of Transportation Attn: ROW Unit 2850 Fairlane Court Placerville, CA 95667

20. BINDING EFFECT

This Agreement shall be binding on and inure to the benefit of the parties to this Agreement,

their heirs, personal representatives, successors, and assigns except as otherwise provided in

this Agreement.

Seller

21. GOVERNING LAW

This Agreement and the legal relations between the parties shall be governed by and construed in accordance with the laws of the State of California.

22. <u>HEADINGS</u>

The headings of the articles and sections of this Agreement are inserted for convenience only.

They do not constitute part of this Agreement and shall not be used in its construction.

23. <u>WAIVER</u>

The waiver by any party to this Agreement of a breach of any provision of this Agreement shall not be deemed a continuing waiver or a waiver of any subsequent breach of that or any other provision of this Agreement.

24. ATTORNEY'S FEES

In any action or proceeding at law or in equity brought to enforce any provision of this Agreement, the prevailing party shall be entitled to all reasonable attorney's fees, costs, and expenses incurred in said action or proceeding.

25. LEASE WARRANTY PROVISION

Seller warrants that there are no oral or written leases on all or any portion of the property exceeding a period of one month.

26. CONSTRUCTION CONTRACT WORK

County or County's contractors or authorized agents shall, at the time of construction, perform the following construction work on the Seller's remaining property:

1. County or County's contractors or authorized agents shall relocate the existing fencing

Seller **1**

and gate/s along Throwita Way as necessary to construct the Project.

All work done under this Agreement shall conform to all applicable building, fire and sanitary laws, ordinances, and regulations relating to such work, and shall be done in a good and workmanlike manner. All structures, improvements or other facilities, when removed and relocated, or reconstructed by County, shall be left in as good a condition as found. Seller understands and agrees that after completion of the work described, said facilities, except utility facilities, will be considered Seller's sole property and Seller will be responsible for their maintenance and repair.

27. PERMISSION TO ENTER FOR CONSTRUCTION PURPOSES

Permission is hereby granted to County, the County's contractor or its authorized agent to enter Seller's Property, (Assessor's Parcel Number 051-250-033) where necessary, to perform the work as described in Section 26 of this Agreement.

28. EFFECTIVE DATE

This Agreement shall be subject to the approval of the County's Board of Supervisors after due notice and in accordance with the provisions of applicable law.

29. ENTIRE AGREEMENT

This Agreement constitutes the entire agreement between the parties pertaining to the subject matter hereof. No amendment, supplement, modification, waiver, or termination of this Agreement shall be binding unless executed in writing by the party to be bound thereby.

30. AUTHORIZED SIGNATURES

The parties to this Agreement represent that the undersigned individuals executing this

Seller

Agreement on their respective behalf are fully authorized to do so by law or other appropriate

instrument and to bind upon said parties the obligations set forth herein.

By:

SELLER: Kathleen Bell, who acquired title as Kathleen Stymeist, as her sole and separate property

Date:

By: Kathleen Bell

COUNTY OF EL DORADO:

Date: /

Brian K. Veerkamp, Chair Board of Supervisors

ATTEST: Clerk of the Board of Supervisors

By

Deputy Clerk



Update (Version 2) Order Number: P-382818

Exhibit "A" Legal Description

The land described herein is situated in the State of California, County of El Dorado, unincorporated area, described as follows:

A PORTION OF THE SOUTHWEST QUARTER OF SECTION 19, TOWNSHIP 10 NORTH, RANGE 11 EAST, MDB&M., DESCRIBED AS FOLLOWS:

PARCEL B AS SHOWN ON THAT CERTAIN MAP FILED IN THE OFFICE OF THE COUNTY RECORDER, COUNTY OF EL DORADO, STATE OF CALIFORNIA ON SEPTEMBER 17, 1981 IN BOOK 29 OF PARCEL MAPS AT PAGE 150.

APN: 051-250-033-000

Exhibit B

RECORDING REQUESTED BY AND WHEN RECORDED MAIL TO:

County of El Dorado Department of Transportation Attn: ROW Unit 2850 Fairlane Ct. Placerville, CA 95667

APN: Por. 051-250-033 Seller: Stymeist, K. Project: 72334

Mail Tax Statements to above. Exempt from Documentary Tax Transfer Per Revenue and Taxation Code 27383 Above section for Recorder's use

GRANT DEED

FOR VALUABLE CONSIDERATION, receipt of which is hereby acknowledged, Kathleen Bell, who acquired title as Kathleen Stymeist, as her sole and separate property, hereinafter referred to as "Grantor," grants to the COUNTY OF EL DORADO, a political subdivision of the State of California, in fee, all that certain real property situate in the unincorporated area of the County of El Dorado, State of California,

Described in Exhibit 'A' and depicted in Exhibit 'B' attached hereto and made a part hereof, which description is by this reference incorporated herein.

IN WITNESS WHEREOF, Grantor has herein subscribed its name on this _____ day of _____, 20____.

GRANTOR: Kathleen Bell, who acquired title as Kathleen Stymeist, as her sole and separate property

Kathleen Bell

(All signatures must be acknowledged by a Notary Public)

EXHIBIT 'A'

All that certain real property situate in the Southwest Quarter of Section 19, Township 10 North, Range 11 East, Mount Diablo Meridian, County of El Dorado, State of California, being a portion of Parcel B as shown on that certain Parcel Map filed in Book 29, Page 150 of Parcel Maps in the Official Records of El Dorado County more particularly described as follows:

BEGINNING at the Southwest corner of said Parcel; thence along the westerly line of said parcel North 16°26'02" West, 231.05 feet to the beginning of a non-tangent curve concave southerly, said curve has a radius of 235.00 feet; thence leaving said westerly line easterly along said curve through a central angle of 19°59'46" an arc distance of 82.01 feet, said curve being subtended by a chord which bears North 81°56'36" East, 81.60 feet; thence South 1°56'29" West, 3.10 feet; thence South 37°10'10" West, 47.44 feet; thence South 16°40'01" East, 86.27 feet to the beginning of a curve concave westerly, said curve has a radius of 1,018.62 feet; thence southerly along said curve through a central angle of 3°30'56" an arc distance of 62.50 feet, said curve being subtended by a chord which bears South 14°54'34" East, 62.49 feet; thence South 13°09'06" East, 15.55 feet to the beginning of a curve concave northeasterly, said curve has a radius of 29.88 feet; thence southeasterly along said curve through a central angle of 33°14'03" an arc distance of 17.33 feet, said curve being subtended by a chord which bears South 29°46'07" East, 17.09 feet; thence North 77°07'58" East, 36.97 feet to the beginning of a curve concave southerly, said curve has a radius of 330.00 feet; thence easterly along said curve through a central angle of 16°09'05" an arc distance of 93.03 feet, said curve being subtended by a chord which bears North 85°12'31" East, 92.72 feet to the southerly line of said Parcel; thence along said southerly line South 78°11'13" West, 171.58 feet to the POINT OF BEGINNING. Containing 11,609 square feet (0.27 acres) more or less.

-End of Description-

See Exhibit 'B' attached hereto and made a part hereof.

The Basis of Bearings of the above description is grid North and is identical to that shown on that certain Record of Survey filed in Book 31 of Surveys, page 143. Distances used in the above description are grid distances. Divide distances by 0.999855 to obtain ground level distances.

The purpose of the above description is to describe that portion of said parcel as a Right-of-Way for road purposes.

Joe Meeting

Joseph C. Neely, P.L.S. 9026 Associate Land Surveyor El Dorado County Department of Transportation

Date: 3/2/2020



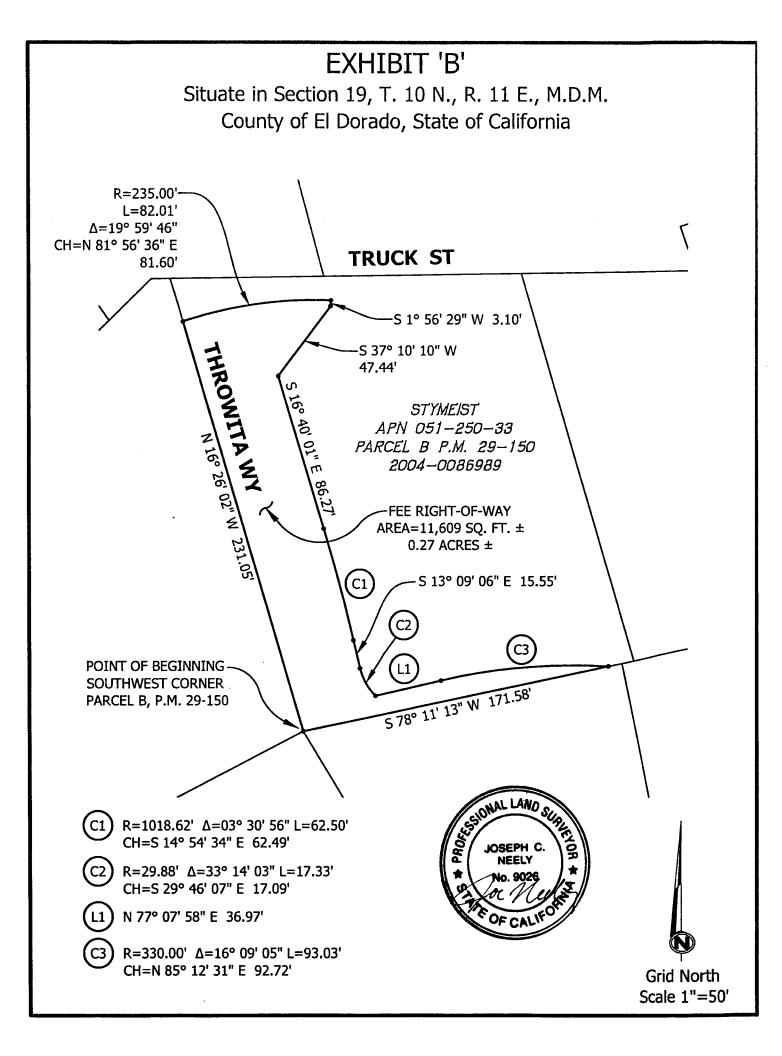


Exhibit C

RECORDING REQUESTED BY AND WHEN RECORDED MAIL TO:

County of El Dorado Department of Transportation Attn: ROW Unit 2850 Fairlane Ct. Placerville, CA 95667

APN: 051-250-033 Seller: Stymeist, K. Project: 72334

Mail Tax Statements to above. Exempt from Documentary Tax Transfer Per Revenue and Taxation Code 27383 Above section for Recorder's use

GRANT OF SLOPE AND DRAINAGE EASEMENT

FOR VALUABLE CONSIDERATION, receipt of which is hereby acknowledged, Kathleen Bell, who acquired title as Kathleen Stymeist, as her sole and separate property, hereinafter referred to as "Grantor," grants to the COUNTY OF EL DORADO, a political subdivision of the State of California, a slope and drainage easement for construction and maintenance of slope and drainage facilities together with any and all appurtenances appertaining thereto over, under, upon, and across a portion of all that certain real property situate in the unincorporated area of the County of El Dorado, State of California,

Described in Exhibit 'A2' and depicted in Exhibit 'B2' attached hereto and made a part hereof, which description is by this reference incorporated herein.

IN WITNESS WHEREOF, Grantor has herein subscribed its name on this _____ day of , 20

GRANTOR: Kathleen Bell, who acquired title as Kathleen Stymeist, as her sole and separate property

Kathleen Bell

(All signatures must be acknowledged by a Notary Public)

EXHIBIT 'A2'

All that certain real property situate in the Southwest Quarter of Section 19, Township 10 North, Range 11 East, Mount Diablo Meridian, County of El Dorado, State of California, being a portion of Parcel B as shown on that certain Parcel Map filed in Book 29, Page 150 of Parcel Maps in the Official Records of El Dorado County more particularly described as follows:

COMMENCING at the Southwest corner of said Parcel; thence North 64°08'29" East, 43.90 feet to the TRUE POINT OF BEGINNING and the beginning of a non-tangent curve concave northeasterly, said curve has a radius of 29.88 feet; thence northwesterly along said curve through a central angle of 33°14'03" an arc distance of 17.33 feet, said curve being subtended by a chord which bears North 29°46'07" West, 17.09 feet; thence North 13°09'06" West, 15.55 feet to the beginning of a curve concave westerly, said curve has a radius of 1.018.62 feet; thence northerly along said curve through a central angle of 3°30'56" an arc distance of 62.50 feet, said curve being subtended by a chord which bears North 14°54'34" West, 62.49 feet; thence North 16°40'01" West, 86.27 feet; thence North 37°10'10" East, 47.44 feet; thence North 88°20'20" East, 18.96 feet; thence South 1°39'40" East, 11.75 feet; thence South 79°45'36" West, 10.55 feet; thence South 37°10'10" West, 34.79 feet; thence South 16°40'01" East, 78.65 feet to the beginning of a curve concave westerly, said curve has a radius of 1,033.62 feet; thence southerly along said curve through a central angle of 3°30'56" an arc distance of 63.42 feet, said curve being subtended by a chord which bears South 14°54'34" East, 63.41 feet; thence South 45°05'39" East, 37.80 feet; thence South 77°07'58" West, 30.11 feet to the TRUE POINT OF BEGINNING. Containing 3,759 square feet (0.09 acres) more or less.

-End of Description-

See Exhibit 'B2' attached hereto and made a part hereof.

The Basis of Bearings of the above description is grid North and is identical to that shown on that certain Record of Survey filed in Book 31 of Surveys, page 143. Distances used in the above description are grid distances. Divide distances by 0.999855 to obtain ground level distances.

The purpose of the above description is to describe that portion of said parcel as easements for 1) slope and drainage purposes and 2) public utilities purposes.

Joe Keiling

Joseph C. Neely, P.L.S. 9026 Associate Land Surveyor El Dorado County Department of Transportation

Date: $lo \left(24 \right) \left(9 \right)$.____



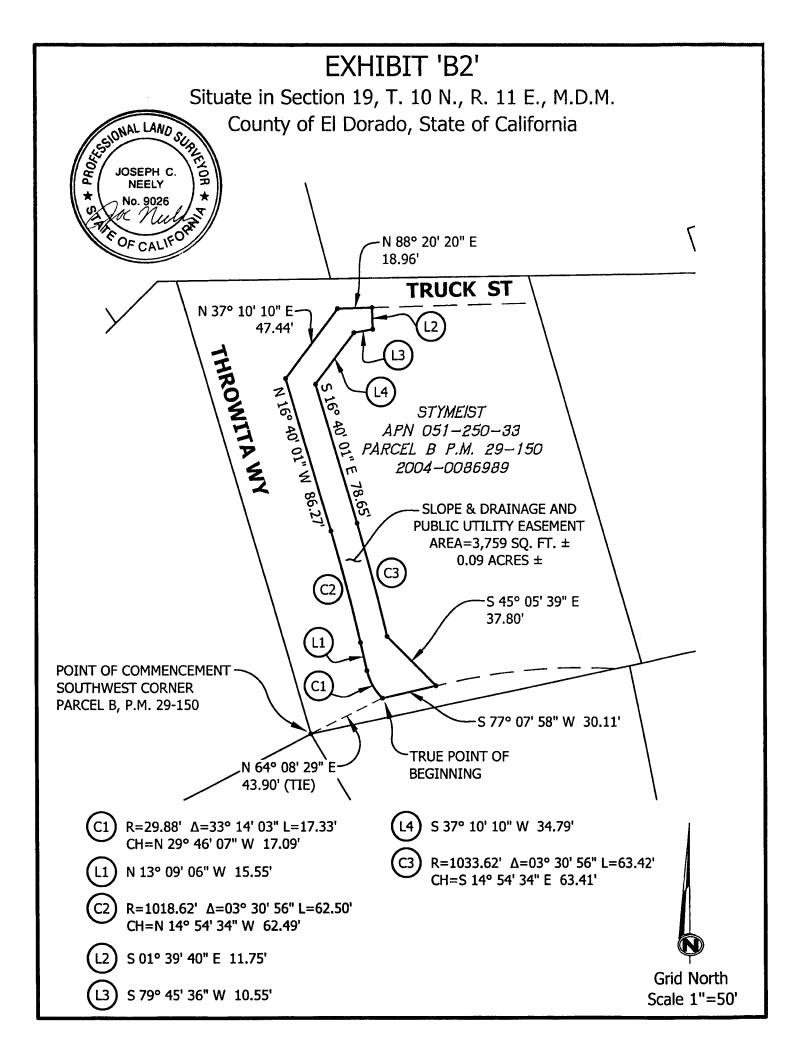


Exhibit D

RECORDING REQUESTED BY AND WHEN RECORDED MAIL TO:

County of El Dorado Department of Transportation Attn: ROW Unit 2850 Fairlane Ct. Placerville, CA 95667

APN: 051-250-033 Seller: Stymeist, K. Project #: 72334

Mail Tax Statements to above. Exempt from Documentary Tax Transfer Per Revenue and Taxation Code 27383

Above section for Recorder's use

GRANT OF PUBLIC UTILITY EASEMENT

FOR VALUABLE CONSIDERATION, receipt of which is hereby acknowledged, Kathleen Bell, who acquired title as Kathleen Stymeist, as her sole and separate property, hereinafter referred to as "Grantor," grants to the COUNTY OF EL DORADO, a political subdivision of the State of California, a public utility easement over, upon, under, and across a portion of all that certain real property situate in the unincorporated area of the County of El Dorado, State of California,

DESCRIBED IN EXHIBIT 'A2' AND DEPICTED IN EXHIBIT 'B2' ATTACHED HERETO AND MADE A PART HEREOF, WHICH DESCRIPTION IS BY THIS REFERENCE INCORPORATED HEREIN.

Said public utility easement shall include rights of way for water, sewer and gas, and for poles, guy wires, anchors, overhead and underground wires and conduits for electric, telephone and television cable services, with the right to trim and remove trees, tree limbs, and brush, together with any and all appurtenances appertaining thereto, over, under and across said parcel.

IN WITNESS WHEREOF, Grantor has herein subscribed its name on this _____ day of _____, 20___.

GRANTOR: Kathleen Bell, who acquired title as Kathleen Stymeist, as her sole and separate property

Kathleen Bell

EXHIBIT 'A2'

All that certain real property situate in the Southwest Quarter of Section 19, Township 10 North, Range 11 East, Mount Diablo Meridian, County of El Dorado, State of California, being a portion of Parcel B as shown on that certain Parcel Map filed in Book 29, Page 150 of Parcel Maps in the Official Records of El Dorado County more particularly described as follows:

COMMENCING at the Southwest corner of said Parcel; thence North 64°08'29" East, 43.90 feet to the TRUE POINT OF BEGINNING and the beginning of a non-tangent curve concave northeasterly, said curve has a radius of 29.88 feet; thence northwesterly along said curve through a central angle of 33°14'03" an arc distance of 17.33 feet, said curve being subtended by a chord which bears North 29°46'07" West, 17.09 feet; thence North 13°09'06" West, 15.55 feet to the beginning of a curve concave westerly, said curve has a radius of 1,018.62 feet; thence northerly along said curve through a central angle of 3°30'56" an arc distance of 62.50 feet, said curve being subtended by a chord which bears North 14°54'34" West, 62.49 feet; thence North 16°40'01" West, 86.27 feet; thence North 37°10'10" East, 47.44 feet; thence North 88°20'20" East, 18.96 feet; thence South 1°39'40" East, 11.75 feet; thence South 79°45'36" West, 10.55 feet; thence South 37°10'10" West, 34.79 feet; thence South 16°40'01" East, 78.65 feet to the beginning of a curve concave westerly, said curve has a radius of 1,033.62 feet; thence southerly along said curve through a central angle of 3°30'56" an arc distance of 63.42 feet, said curve being subtended by a chord which bears South 14°54'34" East, 63.41 feet; thence South 45°05'39" East, 37.80 feet; thence South 77°07'58" West, 30.11 feet to the TRUE POINT OF BEGINNING. Containing 3,759 square feet (0.09 acres) more or less.

-End of Description-

See Exhibit 'B2' attached hereto and made a part hereof.

The Basis of Bearings of the above description is grid North and is identical to that shown on that certain Record of Survey filed in Book 31 of Surveys, page 143. Distances used in the above description are grid distances. Divide distances by 0.999855 to obtain ground level distances.

The purpose of the above description is to describe that portion of said parcel as easements for 1) slope and drainage purposes and 2) public utilities purposes.

Joe Heiling

Joseph C. Neely, P.L.S. 9026 Associate Land Surveyor El Dorado County Department of Transportation

Date: ______ *lo* / 24 / 19



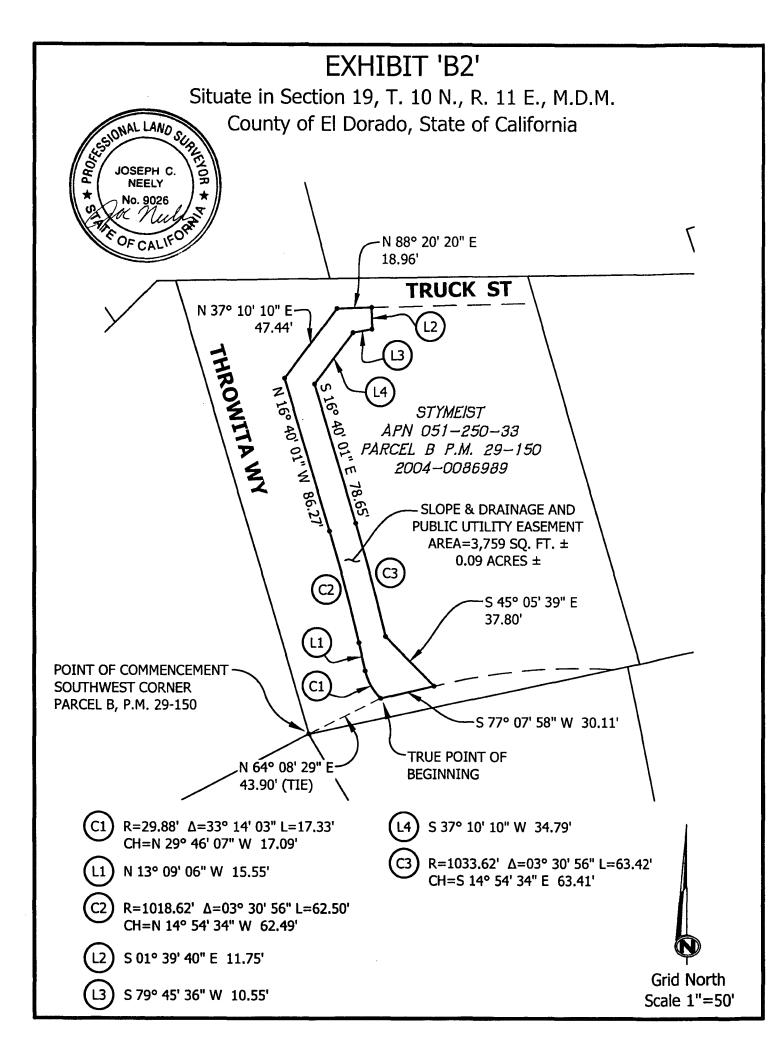


Exhibit E

RECORDING REQUESTED BY AND WHEN RECORDED MAIL TO:

County of El Dorado Department of Transportation Attn: ROW Unit 2850 Fairlane Ct. Placerville, CA 95667

APN: 051-250-033 Seller: Stymeist, K. Project #: 72334

Mail Tax Statements to above. Exempt from Documentary Tax Transfer Per Revenue and Taxation Code 27383 Above section for Recorder's use

GRANT OF TEMPORARY CONSTRUCTION EASEMENT

Kathleen Bell, who acquired title as Kathleen Stymeist, as her sole and separate property, hereinafter referred to as "Grantor," grants to the COUNTY OF EL DORADO, a political subdivision of the State of California, hereinafter referred to as "Grantee," a temporary construction easement over, upon, and across a portion of that real property in the unincorporated area of the County of El Dorado, State of California, described as:

See Exhibits 'A3' and 'B3' attached hereto and by reference is made a part hereof.

This temporary construction easement is granted under the express conditions listed below:

- In consideration of \$8,595.00 (eight thousand five-hundred ninety five dollars AND 00/100) and other good and valuable consideration, the receipt and sufficiency of which is hereby acknowledged, Grantor does hereby Grant to Grantee an easement for temporary construction over and across those identified portions of the Grantor parcel.
- 2. Grantor represents and warrants that they are the owner of the property described in Exhibit 'A3' and depicted on the map in Exhibit 'B3' attached hereto and made a part hereof, and that Grantor has the exclusive right to grant the temporary construction easement.
- 3. This temporary construction easement is necessary for the purpose of constructing the Diamond Springs Parkway Phase 1B Project CIP No. 72334 (Project). Specifically, this temporary construction easement shall allow Grantee or its agents, employees, and contractors the right of ingress and egress as may be reasonably necessary for construction purposes, inclusive of such repairs, replacements, and removals as may be from time to time required as well as for other purposes incidental to construction of the project. Stockpiling or parking of vehicles or equipment is allowed to take place in this area.
- 4. The Temporary Construction Easement is for a period of 84 months from the date

Exhibit E

of full execution. Construction is anticipated to take 84 months.

5. Grantee agrees to indemnify and hold harmless Grantor from and against any liability arising out of the entry onto the property by Grantee or its agents, employees, and contractors during the term of this temporary construction easement. In the event of property damage, Grantee, at its sole option, may either repair the damage or pay the estimated costs for the repair.

IN WITNESS WHEREOF, Grantor has herein subscribed its name on this _____ day of _____, 20____.

.

GRANTOR: Kathleen Bell, who acquired title as Kathleen Stymeist, as her sole and separate property

Kathleen Bell

(All signatures must be acknowledged by a Notary Public)

EXHIBIT 'A3'

All that certain real property situate in the Southwest Quarter of Section 19, Township 10 North, Range 11 East, Mount Diablo Meridian, County of El Dorado, State of California, being a portion of Parcel B as shown on that certain Parcel Map filed in Book 29, Page 150 of Parcel Maps in the Official Records of El Dorado County more particularly described as follows:

AREA 1:

COMMENCING at the Southwest corner of said Parcel; thence North 69°25'19" East, 73.56 feet to the TRUE POINT OF BEGINNING; thence North 45°05'39" West, 37.80 feet to the beginning of a non-tangent curve concave westerly, said curve has a radius of 1,033.62 feet; thence northerly along said curve through a central angle of 3°30'56" an arc distance of 63.42 feet, said curve being subtended by a chord which bears North 14°54'34" West, 63.41 feet; thence North 16°40'01" West, 78.65 feet; thence North 37°10'10" East, 24.77 feet; thence South 16°40'01" East, 93.27 feet to the beginning of a curve concave westerly, said curve has a radius of 1,053.62 feet; thence southerly along said curve through a central angle of 3°30'56" an arc distance of 64.65 feet, said curve being subtended by a chord which bears South 14°54'34" East, 64.64 feet; thence South 13°09'06" East, 32.08 feet to the TRUE POINT OF BEGINNING. Containing 3,321 square feet (0.08 acres) more or less.

TOGETHER WITH:

AREA 2:

COMMENCING at the Southwest corner of said Parcel; thence along the westerly line of said Parcel North 16°26'02" West, 231.05 feet to the TRUE POINT OF BEGINNING; thence along the westerly and northerly lines of said Parcel the following two (2) courses: 1) North 16°26'02" West, 24.20 feet; 2) North 89°08'07" East, 106.26 feet; thence leaving said northerly line South 0°51'53" East, 15.93 feet; thence South 88°20'20" West, 18.96 feet; thence North 1°56'29" East, 3.10 feet to the beginning of a non-tangent curve concave southerly, said curve has a radius of 235.00 feet; thence westerly along said curve through a central angle of 19°59'46" an arc distance of 82.01 feet, said curve being subtended by a chord which bears South 81°56'36" West, 81.60 feet to the TRUE POINT OF BEGINNING. Containing 1,657 square feet (0.04 acres) more or less.

-End of Description-

See Exhibit 'B3' attached hereto and made a part hereof.

The Basis of Bearings of the above description is grid North and is identical to that shown on that certain Record of Survey filed in Book 31 of Surveys, page 143.

Distances used in the above description are grid distances. Divide distances by 0.999855 to obtain ground level distances.

The purpose of the above description is to describe that portion of said parcel as a temporary easement for construction purposes.

Vor Keel

Joseph C. Neely, P.L.S. 9026 Associate Land Surveyor El Dorado County Department of Transportation

Date: 3/2/2020



