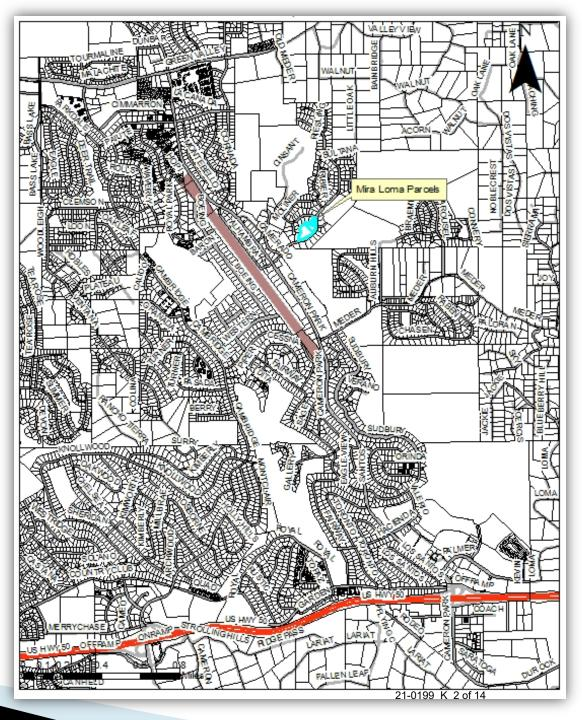
Mira Loma General Plan Amendment and Rezone Discussion

Rob Peters
Deputy Director of Planning
Planning and Building Department
County of El Dorado

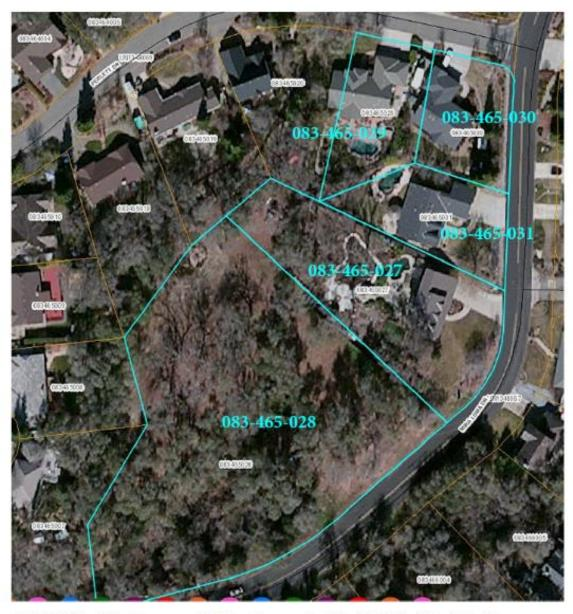


Vicinity Map



Map of parcels affected by Ordinance 4391

Affected Parcels



* APN 83-465-22 was split into 3 parcels: 83-465-29, -30, -31 after Ordinance 4391 was approved. 21-0199 K 3 of 14

1995 Rezone and General Plan Designation

- Rezoned the parcels from R2-PD (multifamily with PD combining zone) to R1(single-family)
- Recommended that the draft General Plan Land Use go from MFR to HDR.

1995 Parcel Split

- ▶ P94–0026 split parcel 83–456–22 into three parcels:
 - 83-456-29, -30, and-31
- Brings the total affected parcels to 5
- Processed concurrently with Rezone

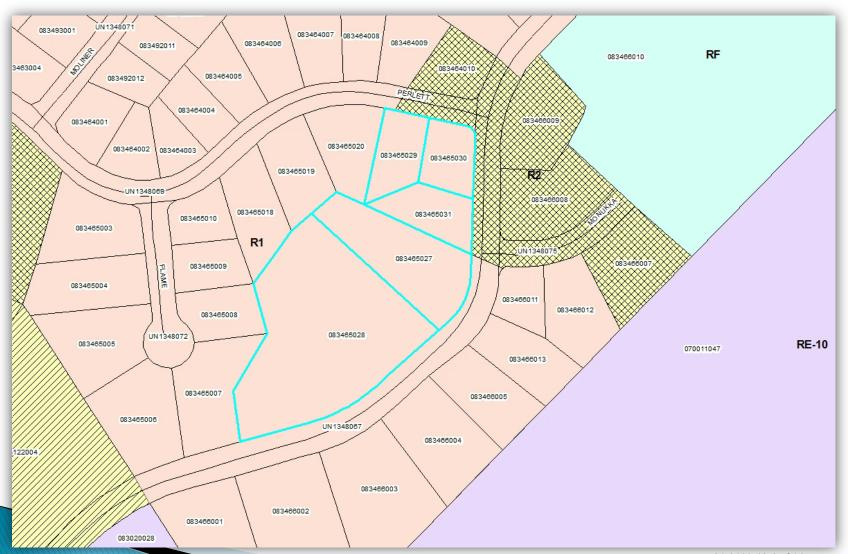
Post 2004 General Plan and Zoning

- When the 2004 General Plan is finally adopted the General Plan Land Use designation for all 5 parcels is MFR
- The corresponding zoning, as previously approved was R1
- The zoning was in conflict with the newly established General Plan Land Use designation.

2004 General Plan



Pre-2015 Zoning



2015 TPGA/ZOU

- Rezoned the property from R1 to RM
- Brought the five parcels zoning into consistency with the General Plan Land Use designation of MFR
- Created opportunity for multifamily development
- Created existing non-conforming residential land uses on 4 of the 5 parcels.

2015 General Plan



2015 Zoning

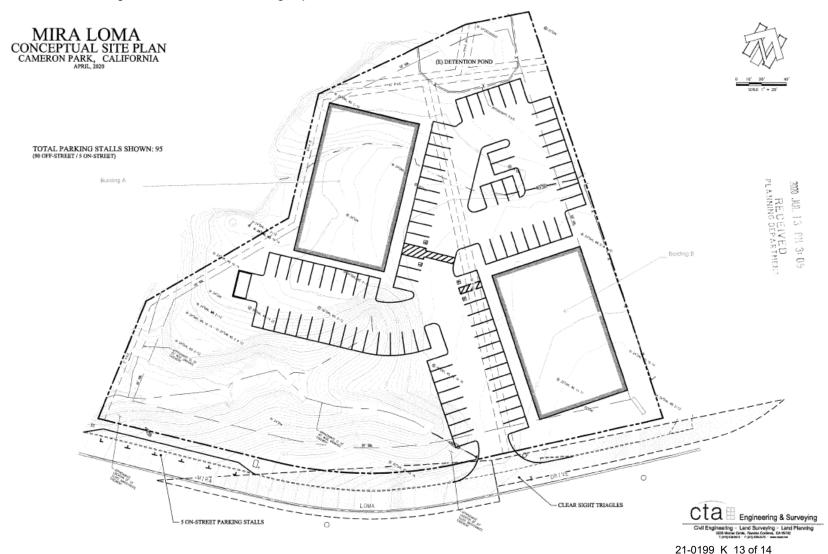


Pre-Application PA20-0003

- Proposes 46 units on 2.12 acres of land
- Consistent with MFR General Plan Land Use designation
- Consistent with current RM Zoning designation
- Consistent with Housing Element anticipated development for the site
- Conflicts with the intent of the late 1990s land use and zoning actions

PA20-0003 Site Plan

Exhibit D: Proposed Site Plan and Building Layouts



BOS Recommendation

- Provide staff with direction to:
 - Initiate a General Plan Amendment to change the General Plan Land Use designation from to MFR to HDR
 - Initiate a Rezone to change the zoning of the parcels from to RM to R1