APN: 051-250-023 Project #: 72334

Escrow #: P-365396

ACQUISITION AGREEMENT FOR PUBLIC PURPOSES

This Agreement ("Agreement") is made by and between THE COUNTY OF EL DORADO, a political subdivision of the State of California ("County"), and AmeriGas Propane, L.P., a Delaware limited partnership, who acquired title as, Cornerstone Propane Operating LLC, a Delaware limited liability company successor by merger to Cornerstone Propane, L.P. a Delaware limited partnership, referred to herein as ("Seller"), with reference to the following facts:

RECITALS

- A. Seller owns that certain real property located in an unincorporated area of the County of El Dorado, California, a legal description of which is attached hereto as Exhibit A (the "Property").
- B. Seller desires to sell and County desires to acquire for public purposes, a portion of the Property, in fee by Grant Deed as described and depicted in Exhibit B and the exhibits thereto, a Slope and Drainage Easement as described and depicted in Exhibit C and the exhibits thereto, a Public Utility Easement as described and depicted in Exhibit D and the exhibits thereto, and a Temporary Construction Easement as described and depicted in Exhibit E and the exhibits thereto, all of which are attached hereto and collectively referred to hereinafter as "the Acquisition Properties," on the terms and conditions herein set forth.

NOW, THEREFORE, in consideration of the mutual covenants and conditions herein contained, the parties hereto agree as follows:

Seller all

APN: 051-250-023 Project #: 72334

Escrow #: P-365396

AGREEMENT

1. ACQUISITION

Seller hereby agrees to sell to County and County, upon approval by Board of Supervisors,

hereby agrees to acquire from Seller, the Acquisition Properties, as described and depicted in

the attached Exhibits B, C, D, and E and the exhibits thereto. The terms of the Temporary

Construction Easement shall be the terms set forth in Exhibit E, which is attached hereto and

hereby incorporated by reference and made a part hereof. The Temporary Construction

Easement is for a period of 84 months from the date of full execution of this Agreement.

Construction is anticipated to take 84 months.

2. JUST COMPENSATION

The just compensation for the Acquisition Properties is in the amount of \$8,792 for the Fee

Title, \$21,504 for the Slope and Drainage and Public Utility Easement, and \$9,126 for the

Temporary Construction Easement, for a total amount of \$39,422 rounded to \$39,500.00

(thirty nine thousand five hundred dollars, exactly) which represents the total amount of

compensation to Seller.

3. ESCROW

The acquisition of the Acquisition Properties shall be consummated by means of Escrow No.

P-365396 which has been opened at Placer Title Company ("Escrow Holder"). This

Agreement shall, to the extent possible, act as escrow instructions. The parties shall execute

all further escrow instructions required by Escrow Holder. All such further escrow instructions,

however, shall be consistent with this Agreement, which shall control. The "Close of Escrow"

Selleragu

2

21-0055 B 2 of 27

APN: 051-250-023 Project #: 72334 Escrow #: P-365396

is defined to be the recordation of the Grant Deed and Easement Deeds from Seller to County

for the Acquisition Properties. Seller and County agree to deposit in escrow all instruments,

documents, and writings identified or reasonably required to close escrow. The escrow must

be closed no later than August 31, 2021, unless the closing date is extended by mutual

agreement of the parties pursuant to the terms of this Agreement.

4. ESCROW AND OTHER FEES

County shall pay:

A. The Escrow Holder's fees; and

B. Recording fees, if applicable; and

C. The premium for the policy of title insurance; and

D. Documentary transfer tax, if any; and

E. All costs of executing and delivering the Grant Deed and Easement Deeds; and

F. All costs of any partial reconveyances of deeds of trust, if any.

5. TITLE

Seller shall by Grant Deed and Easement Deeds convey to the County, the Acquisition

Properties free and clear of title defects, liens, encumbrances, taxes, and deeds of trust. Title

to the Acquisition Properties shall vest in the County subject only to:

A. Covenants, conditions, restrictions and reservations of record, if any; and

B. Easements or rights of way over the land for public or quasi-public utility or public

road purposes, as contained in Placer Title Company Preliminary Report Order

No.P-365396, dated July 30, 2020, if any; and

Seller (M)

3

21-0055 B 3 of 27

APN: 051-250-023 Project #: 72334

Escrow #: P-365396

C. Exceptions 1, 2, and 3 paid current and subject to items 4, 5, 6, 7, 8, and 9 as listed

in said preliminary title report.

Seller agrees all other exceptions to title will be removed prior to Close of Escrow. County will

obtain a California Land Title Association standard policy of title insurance in the amount of

the Purchase Price showing title vested in the County, insuring that title to the Acquisition

Properties is vested in County free and clear of all title defects, liens, encumbrances,

conditions, covenants, restrictions, and other adverse interests of record or known to Seller,

subject only to those exceptions set forth hereinabove.

6. AGREEMENT DECLARING RESTRICTIVE COVENANTS (ADRC)

Seller acknowledges that County will use federal/state/local funds for the acquisition of the

land rights for this Project. County has entered into a Master Agreement, Administering

Agency – State Agreement for Federal Aid Projects, Agreement No. 03-5925F15, effective

October 18, 2016. County has agreed to comply with the terms and conditions of that

Agreement, which include compliance with all Fair Employment Practices and with all

Nondiscrimination Assurances as are contained in said Master Agreement, including the

addition of certain covenants as contained in the Grant Deed and Easement Deeds being

conveyed by Seller, and as shown in Exhibits B, C, D, and E and the exhibits thereto,

attached hereto and incorporated by reference herein.

7. WARRANTIES

Seller warrants that:

A. Seller owns the Property, free and clear of all liens, licenses, claims, encumbrances,

Seller GAW

4

APN: 051-250-023 Project #: 72334 Escrow #: P-365396

easements, and encroachments on the Property from adjacent properties, encroachments by improvements on the Property onto adjacent properties, and rights of way of any nature, not disclosed by the public record.

- B. Seller has no knowledge of any pending litigation involving the Property.
- C. Seller has no knowledge of any violations of, or notices concerning defects or noncompliance with, any applicable code statute, regulation, or judicial order pertaining to the Property.
- D. All warranties, covenants, and other obligations described in this contract section and elsewhere in this Agreement shall survive delivery of the deeds.

8. MORTGAGES, DEEDS OF TRUST

Any or all monies payable under this Agreement, up to and including the total amount of unpaid principal and interest on notes secured by mortgages or deeds of trust, if any, and all other amounts due and payable in accordance with the terms and conditions of said trust deeds or mortgages shall, upon demands be made payable to the mortgagees or beneficiaries to furnish Seller with good and sufficient receipt showing said monies credited against the indebtedness secured by said mortgages or deeds of trust.

9. PRORATION OF TAXES

All real property taxes shall be prorated in accordance with Revenue and Taxation Code Section 4986 as of the Close of Escrow. Seller authorizes Escrow Holder to deduct and pay from the just compensation any amount necessary to satisfy any delinquent taxes due, together with penalties and interest thereon, which shall be cleared from the title to the

Seller O

APN: 051-250-023 Project #: 72334

Escrow #: P-365396

Property prior to Close of Escrow. Escrow Holder shall deduct and pay from the just

compensation any pro-ration credits due to County for real property taxes and assessments

directly to the County of El Dorado Tax Collector's Office in lieu of refunding such amounts to

County through escrow.

10. ASSESSMENTS

It is agreed that Seller shall be responsible for the payment of any assessments, bonds,

charges, or liens imposed upon the Property by any federal, state, or local government

agency, Seller agrees to indemnify and hold County harmless from any claim arising there

from. Seller authorizes Escrow Holder to deduct and pay from the just compensation any

amount necessary to satisfy any delinquent assessments, bonds, charges, or liens, together

with penalties and interest thereon, which shall be cleared from the title to the Property prior

to Close of Escrow.

11. NO ENVIRONMENTAL VIOLATIONS

Seller represents that, to the best of Seller's knowledge, Seller knows of no fact or

circumstance which would give rise to a claim or administrative proceeding that the Property is

in violation of any federal, state, or local law, ordinance, or regulation relating to the

environmental conditions on, under, or about the Property, including, but not limited to, soil

and groundwater contamination.

12. POSSESSION

It is agreed and confirmed by the parties hereto that notwithstanding other provisions in this

Agreement, the right to possession and use of the Acquisition Properties by the County or

Seller gun

6

21-0055 B 6 of 27

APN: 051-250-023 Project #: 72334 Escrow #: P-365396

County's contractors or authorized agents, for the purpose of performing activities related to

and incidental to the construction of improvements for the Diamond Springs Parkway Phase

1B Project CIP No. 72334, inclusive of the right to remove and dispose of any existing

improvements, shall commence upon the last date of execution of this Agreement by Seller

and County. The amount of the just compensation shown in Section 2 herein includes, but is

not limited to, full payment for such possession and use, including damages, if any, from said

date.

13. WAIVER OF AND RELEASE OF CLAIMS

This Agreement is full consideration for all claims and damage that Seller may have relating to

the public project for which the Acquisition Properties are conveyed and purchased, and

Seller hereby waives any and all claims of Seller relating to said project that may exist on the

date of this Agreement.

14. COUNTERPARTS

This Agreement may be executed in one or more counterparts, each of which shall be an

original and all of which together shall constitute one and the same instrument.

15. REAL ESTATE BROKER

Seller has not employed a broker or sales agent in connection with the sale of the Acquisition

Properties, and Seller shall indemnify, defend and hold the County free and harmless from

any action or claim arising out of a claimed agreement by Seller to pay any commission or

other compensation to any broker or sales agent in connection with this transaction.

16. ITEMS TO BE DELIVERED AT CLOSE OF ESCROW

Seller ir

7

21-0055 B 7 of 27

APN: 051-250-023 Project #: 72334

Escrow #: P-365396

A. Seller shall execute and deliver to Escrow Holder the Grant Deed and Easement

Deeds for the Acquisition Properties prior to the Close of Escrow, for delivery to the

County at Close of Escrow.

B. County shall deliver to Escrow Holder prior to the Close of Escrow, for delivery or

disbursement at Close of Escrow, funds in an amount equal to those shown in Section

2, together with County's Certificate/s of Acceptance to be attached to and recorded

with the Grant Deed and Easement Deeds.

C. Escrow Holder shall:

(i) Record the Grant Deed and Easement Deeds for the Acquisition Properties

described and depicted in Exhibit B, C, D, and E and the exhibits thereto.

together with County's Certificate(s) of Acceptance.

(ii) Cause the policy of title insurance to be issued.

(iii) Deliver the just compensation to Seller.

17. TIME IS OF THE ESSENCE

Time is of the essence to this Agreement. This Agreement may not be extended, modified,

altered, or changed except in writing signed by County and Seller.

18. BEST EFFORTS

County and Seller shall act in good faith and use their best efforts after the effective date

hereof to ensure that their respective obligations hereunder are fully and punctually

performed. County and Seller shall perform any further acts and execute and deliver any

other documents or instruments that may be reasonably necessary to carry out the provisions

Seller www

8

APN: 051-250-023 Project #: 72334 Escrow #: P-365396

of this Agreement.

19. NOTICES

All communications and notices required or permitted by this Agreement shall be in writing and shall be deemed to have been given on the earlier of the date when actually delivered to Seller or County by the other or three (3) days after being deposited in the United States mail, postage prepaid, and addressed as follows, unless and until either of such parties notifies the other in accordance with this paragraph of a change of address:

SELLER: AmeriGas Propane

PO BOX 858

Valley Forge, PA 19482

COUNTY: County of El Dorado

Board of Supervisors

Attention: Clerk of the Board

330 Fair Lane

Placerville, CA 95667

COPY TO: County of El Dorado

Department of Transportation

Attn: ROW Unit 2850 Fairlane Court Placerville, CA 95667

20. BINDING EFFECT

This Agreement shall be binding on and inure to the benefit of the parties to this Agreement, their heirs, personal representatives, successors, and assigns except as otherwise provided in this Agreement.

Seller MV

APN: 051-250-023 Project #: 72334

Escrow #: P-365396

21. GOVERNING LAW

This Agreement and the legal relations between the parties shall be governed by and

construed in accordance with the laws of the State of California.

22. <u>HEADINGS</u>

The headings of the articles and sections of this Agreement are inserted for convenience only.

They do not constitute part of this Agreement and shall not be used in its construction.

23. WAIVER

The waiver by any party to this Agreement of a breach of any provision of this Agreement

shall not be deemed a continuing waiver or a waiver of any subsequent breach of that or any

other provision of this Agreement.

24. ATTORNEY'S FEES

In any action or proceeding at law or in equity brought to enforce any provision of this

Agreement, the prevailing party shall be entitled to all reasonable attorney's fees, costs, and

expenses incurred in said action or proceeding.

25. LEASE WARRANTY PROVISION

Seller warrants that there are no oral or written leases on all or any portion of the property

exceeding a period of one month.

26. CONSTRUCTION CONTRACT WORK

County or County's contractors or authorized agents shall, at the time of construction, perform

the following construction work on the Seller's remaining property:

1. County or County's contractors or authorized agents shall relocate and replace any

Seller Ceffe

10

APN: 051-250-023 Project #: 72334 Escrow #: P-365396

chain-link fencing removed (specifically along the southern portion of the Property) that

is in conflict with the proposed Acquisitions/Project. Fencing will be replaced with like-

kind materials and quality of workmanship.

All work done under this Agreement shall conform to all applicable building, fire and sanitary

laws, ordinances, and regulations relating to such work, and shall be done in a good and

workmanlike manner. All structures, improvements or other facilities, when removed and

relocated, or reconstructed by County, shall be left in as good a condition as found. Seller

understands and agrees that after completion of the work described, said facilities, except

utility facilities, will be considered Seller's sole property and Seller will be responsible for their

maintenance and repair.

27. PERMISSION TO ENTER FOR CONSTRUCTION PURPOSES

Permission is hereby granted to County, the County's contractor or its authorized agent to

enter Seller's Property, (Assessor's Parcel Number 051-250-023) where necessary, to

perform the work as described in Section 26 of this Agreement.

28. EFFECTIVE DATE

This Agreement shall be subject to the approval of the County's Board of Supervisors after

due notice and in accordance with the provisions of applicable law.

29. ENTIRE AGREEMENT

This Agreement constitutes the entire agreement between the parties pertaining to the subject

matter hereof. No amendment, supplement, modification, waiver, or termination of this

Agreement shall be binding unless executed in writing by the party to be bound thereby.

Seller and

11

21-0055 B 11 of 27

APN: 051-250-023 Project #: 72334 Escrow #: P-365396

30. <u>AUTHORIZED SIGNATURES</u>

The parties to this Agreement represent that the undersigned individuals executing this Agreement on their respective behalf are fully authorized to do so by law or other appropriate instrument and to bind upon said parties the obligations set forth herein.

SELLER: AmeriGas Propane, L.P., a Delaware limited partnership, who acquired title as, Cornerstone Propane Operating LLC, a Delaware limited liability company successor by merger to Cornerstone Propane, L.P. a Delaware limited partnership

Date: 12-18-20	Ву:	Signature Skilly	-
		Ann P. Kelly Print Name Vice President-Finance and Chief F.	- 세네 inancial Office
		Title	-
COUNTY OF EL DORADO:			
Date:	Ву:	, Chair Board of Supervisors	
ATTEST: Clerk of the Board of Supervisors			
Ву:		_	
Deputy Clerk			

Commonwealth of Pennsylvania }	
County of Montgomery }	
This record was acknowledged before me on _ by Ann P. Kelly as the Vice President-Finance represents that she is authorized to act on beh Delaware limited partnership.	ce and Chief Financial Officer, who
(Stamp)	
Commonwealth of Pennsylvania - Notary Seal Sharon McGrenrey, Notary Public Montgomery County My commission expires March 16, 2021 Commission number 1107978 Member, Pennsylvania Association of Notaries	Signature of Notarial Officer Sharon MCGrencey Printed or typed name of Notarial Officer Notary Public Title of Officer
My commission expires: $3-16-21$	

Order Number: P-365396

Exhibit "A" Legal Description

A PORTION OF LOT 5, SECTION 19, TOWNSHIP 10 NORTH, RANGE 11 EAST, M.D.M., MORE PARTICULARLY DESCRIBED AS FOLLOWS:

PARCEL 11 AS SHOWN ON THAT CERTAIN PARCEL MAP FILED IN THE OFFICE OF THE COUNTY RECORDER OF EL DORADO COUNTY, STATE OF CALIFORNIA, ON NOVEMBER 15, 1978, IN BOOK 22 OF PARCEL MAPS, AT PAGE 28.

APN: 051-250-023-000

Exhibit B

RECORDING REQUESTED BY AND WHEN RECORDED MAIL TO:

County of El Dorado Department of Transportation Attn: ROW Unit 2850 Fairlane Ct. Placerville, CA 95667

APN: Por. 051-250-023

Seller: AmeriGas Propane, L.P.

Project: 72334

Title

Mail Tax Statements to above. Exempt from Documentary Tax Transfer Per Revenue and Taxation Code 27383 Above section for Recorder's use

GRANT DEED

FOR VALUABLE CONSIDERATION, receipt of which is hereby acknowledged, AmeriGas Propane, L.P., a Delaware limited partnership, who acquired title as, Cornerstone Propane Operating LLC, a Delaware limited liability company successor by merger to Cornerstone Propane, L.P. a Delaware limited partnership, hereinafter referred to as "Grantor," grants to the COUNTY OF EL DORADO, a political subdivision of the State of California, in fee, all that certain real property situate in the unincorporated area of the County of El Dorado, State of California,

Described in Exhibit 'A' and depicted in Exhibit 'B' attached hereto and made a part hereof, which description is by this reference incorporated herein.

IN WITNESS	S WHEREOF , Grantor has herein subscribed its name on this day of, 20
GRANTOR:	AmeriGas Propane, L.P., a Delaware limited partnership, who acquired title as, Cornerstone Propane Operating LLC, a Delaware limited liability company successor by merger to Cornerstone Propane, L.P. a Delaware limited partnership
Signature	
Print Name	

EXHIBIT 'A'

All that certain real property situate in Lot 5 of Section 19, Township 10 North, Range 11 East, Mount Diablo Meridian, County of El Dorado, State of California, being a portion of Parcel 11 as shown on that certain Parcel Map filed in Book 22, Page 28 of Parcel Maps in the Official Records of El Dorado County more particularly described as follows:

BEGINNING at the Southwest corner of said Parcel; thence along the westerly line of said Parcel North 5°17'30" West, 16.57 feet; thence leaving said westerly line South 84°02'49" East, 176.12 feet to the easterly line of said Parcel; thence along the easterly and southerly lines of said Parcel the following two (2) courses: 1) South 5°06'08" East, 8.87 feet; 2) North 86°31'18" West, 174.75 feet to the POINT OF BEGINNING. Containing 2,198 square feet (0.05 acres) more or less.

-End of Description-

See Exhibit 'B' attached hereto and made a part hereof.

The Basis of Bearings of the above description is grid North and is identical to that shown on that certain Record of Survey filed in Book 31 of Surveys, page 143. Distances used in the above description are grid distances. Divide distances by 0.999855 to obtain ground level distances.

The purpose of the above description is to describe that portion of said parcel as a Right-of-Way for road purposes.

JOSEPH C. NEELY

No. 9026

FOFCALIF

Joseph C. Neely, P.L.S. 9026 Associate Land Surveyor

Joe Neely

El Dorado County

Department of Transportation

Date: 6/24/19

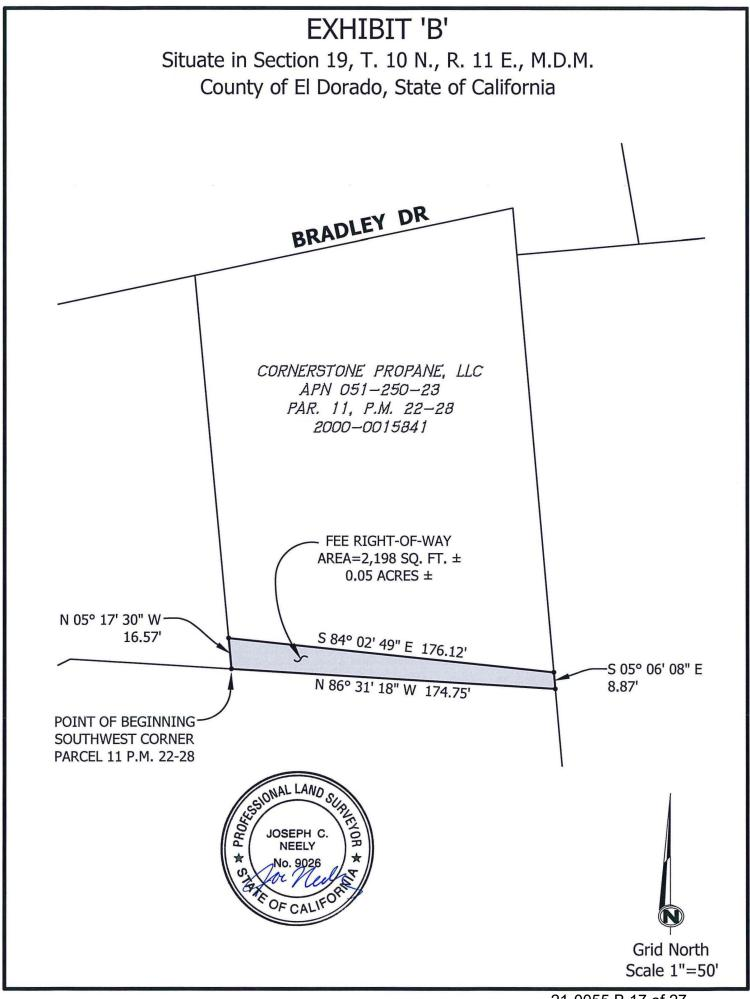


Exhibit C

RECORDING REQUESTED BY AND WHEN RECORDED MAIL TO:

County of El Dorado Department of Transportation Attn: ROW Unit 2850 Fairlane Ct. Placerville, CA 95667

APN: 051-250-023

Seller: AmeriGas Propane, L.P.

Project #: 72334

Title

Mail Tax Statements to above. Exempt from Documentary Tax Transfer Per Revenue and Taxation Code 27383 Above section for Recorder's use

GRANT OF SLOPE AND DRAINAGE EASEMENT

FOR VALUABLE CONSIDERATION, receipt of which is hereby acknowledged, AmeriGas Propane, L.P., a Delaware limited partnership, who acquired title as, Cornerstone Propane Operating LLC, a Delaware limited liability company successor by merger to Cornerstone Propane, L.P. a Delaware limited partnership, hereinafter referred to as "Grantor," grants to the COUNTY OF EL DORADO, a political subdivision of the State of California, a slope and drainage easement for construction and maintenance of slope and drainage facilities together with any and all appurtenances appertaining thereto over, under, upon, and across a portion of all that certain real property situate in the unincorporated area of the County of El Dorado, State of California,

Described in Exhibit 'A2' and depicted in Exhibit 'B2' attached hereto and made a part hereof, which description is by this reference incorporated herein.

IN WITNESS WHEREOF, Granto, 20	r has herein subscribed its name on this day of
title as, Cornerstone Propane Op	L.P., a Delaware limited partnership, who acquired perating LLC, a Delaware limited liability company stone Propane, L.P. a Delaware limited partnership
Signature	_
Print Name	_

EXHIBIT 'A2'

All that certain real property situate in Lot 5 of Section 19, Township 10 North, Range 11 East, Mount Diablo Meridian, County of El Dorado, State of California, being a portion of Parcel 11 as shown on that certain Parcel Map filed in Book 22, Page 28 of Parcel Maps in the Official Records of El Dorado County more particularly described as follows:

COMMENCING at the Southwest corner of said Parcel; thence along the westerly line of said Parcel North 5°17'30" West, 16.57 feet to the TRUE POINT OF BEGINNING; thence continuing along said westerly line North 5°17'30" West, 32.75 feet; thence leaving said westerly line South 84°02'49" East, 176.23 feet to the easterly line of said Parcel; thence along said easterly line South 5°06'08" East, 32.73 feet; thence leaving said easterly line North 84°02'49" West, 176.12 feet to the TRUE POINT OF BEGINNING. Containing 5,659 square feet (0.13 acres) more or less.

-End of Description-

See Exhibit 'B2' attached hereto and made a part hereof.

The Basis of Bearings of the above description is grid North and is identical to that shown on that certain Record of Survey filed in Book 31 of Surveys, page 143. Distances used in the above description are grid distances. Divide distances by 0.999855 to obtain ground level distances.

The purpose of the above description is to describe that portion of said parcel as easements for 1) slope and drainage purposes and 2) public utilities purposes.

JOSEPH JOSEPH

Joseph C. Neely, P.L.S. 9026 Associate Land Surveyor

for Muly

El Dorado County

Department of Transportation

Date: (0/24/19

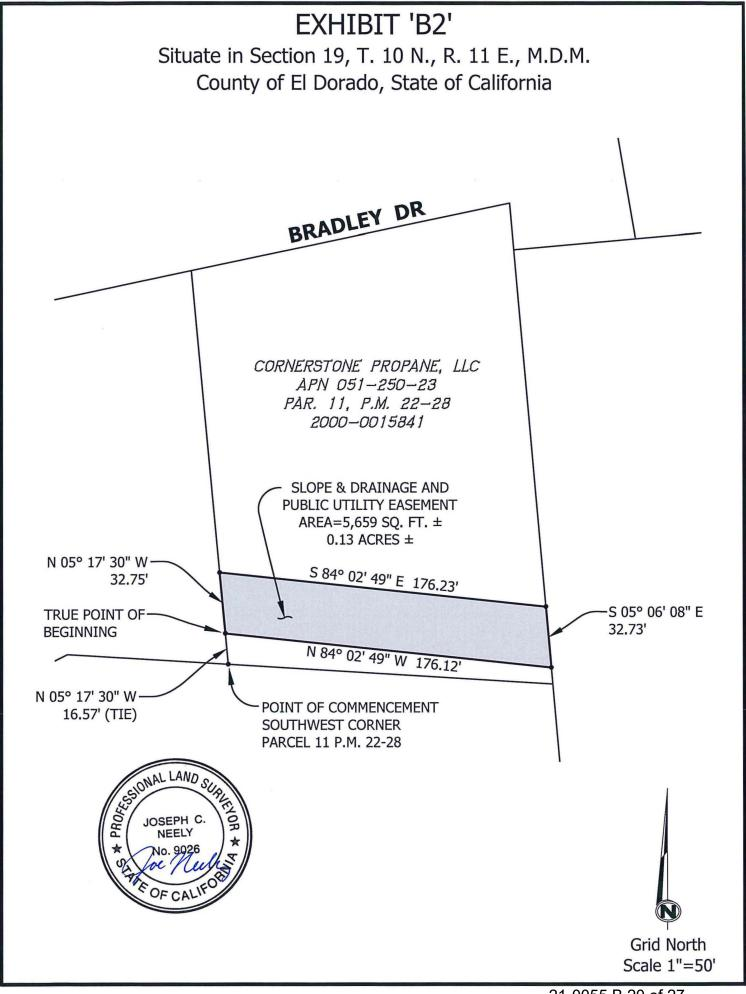


Exhibit D

RECORDING REQUESTED BY AND WHEN RECORDED MAIL TO:

County of El Dorado
Department of Transportation
Attn: ROW Unit
2850 Fairlane Ct.
Placerville. CA 95667

APN: 051-250-023

Seller: AmeriGas Propane, L.P.

Project #: 72334

Title

Mail Tax Statements to above. Exempt from Documentary Tax Transfer Per Revenue and Taxation Code 27383 Above section for Recorder's use

GRANT OF PUBLIC UTILITY EASEMENT

FOR VALUABLE CONSIDERATION, receipt of which is hereby acknowledged, AmeriGas Propane, L.P., a Delaware limited partnership, who acquired title as, Cornerstone Propane Operating LLC, a Delaware limited liability company successor by merger to Cornerstone Propane, L.P. a Delaware limited partnership, hereinafter referred to as "Grantor," grants to the COUNTY OF EL DORADO, a political subdivision of the State of California, a public utility easement over, upon, under, and across a portion of all that certain real property situate in the unincorporated area of the County of El Dorado, State of California,

DESCRIBED IN EXHIBIT 'A2' AND DEPICTED IN EXHIBIT 'B2' ATTACHED HERETO AND MADE A PART HEREOF, WHICH DESCRIPTION IS BY THIS REFERENCE INCORPORATED HEREIN.

Said public utility easement shall include rights of way for water, sewer and gas, and for poles, guy wires, anchors, overhead and underground wires and conduits for electric, telephone and television cable services, with the right to trim and remove trees, tree limbs, and brush, together with any and all appurtenances appertaining thereto, over, under and across said parcel.

WHEREOF , Grantor has herein subscribed its name on this day o, 20	of
AmeriGas Propane, L.P., a Delaware limited partnership, who acquired title as, Cornerstone Propane Operating LLC, a Delaware limited liability company successor by merger to Cornerstone Propane, L.P. a Delaware limited partnership	е
	AmeriGas Propane, L.P., a Delaware limited partnership, who acquired title as, Cornerstone Propane Operating LLC, a Delaware limited liability company successor by merger to Cornerstone Propane, L.P. a Delaware

(A Notary Public Must Acknowledge All Signatures)

EXHIBIT 'A2'

All that certain real property situate in Lot 5 of Section 19, Township 10 North, Range 11 East, Mount Diablo Meridian, County of El Dorado, State of California, being a portion of Parcel 11 as shown on that certain Parcel Map filed in Book 22, Page 28 of Parcel Maps in the Official Records of El Dorado County more particularly described as follows:

COMMENCING at the Southwest corner of said Parcel; thence along the westerly line of said Parcel North 5°17'30" West, 16.57 feet to the TRUE POINT OF BEGINNING; thence continuing along said westerly line North 5°17'30" West, 32.75 feet; thence leaving said westerly line South 84°02'49" East, 176.23 feet to the easterly line of said Parcel; thence along said easterly line South 5°06'08" East, 32.73 feet; thence leaving said easterly line North 84°02'49" West, 176.12 feet to the TRUE POINT OF BEGINNING. Containing 5,659 square feet (0.13 acres) more or less.

-End of Description-

See Exhibit 'B2' attached hereto and made a part hereof.

The Basis of Bearings of the above description is grid North and is identical to that shown on that certain Record of Survey filed in Book 31 of Surveys, page 143. Distances used in the above description are grid distances. Divide distances by 0.999855 to obtain ground level distances.

The purpose of the above description is to describe that portion of said parcel as easements for 1) slope and drainage purposes and 2) public utilities purposes.

JOSEPH JOSEPH

Joseph C. Neely, P.L.S. 9026 Associate Land Surveyor

for Muly

El Dorado County

Department of Transportation

Date: (0/24/19

Page 1 of 1

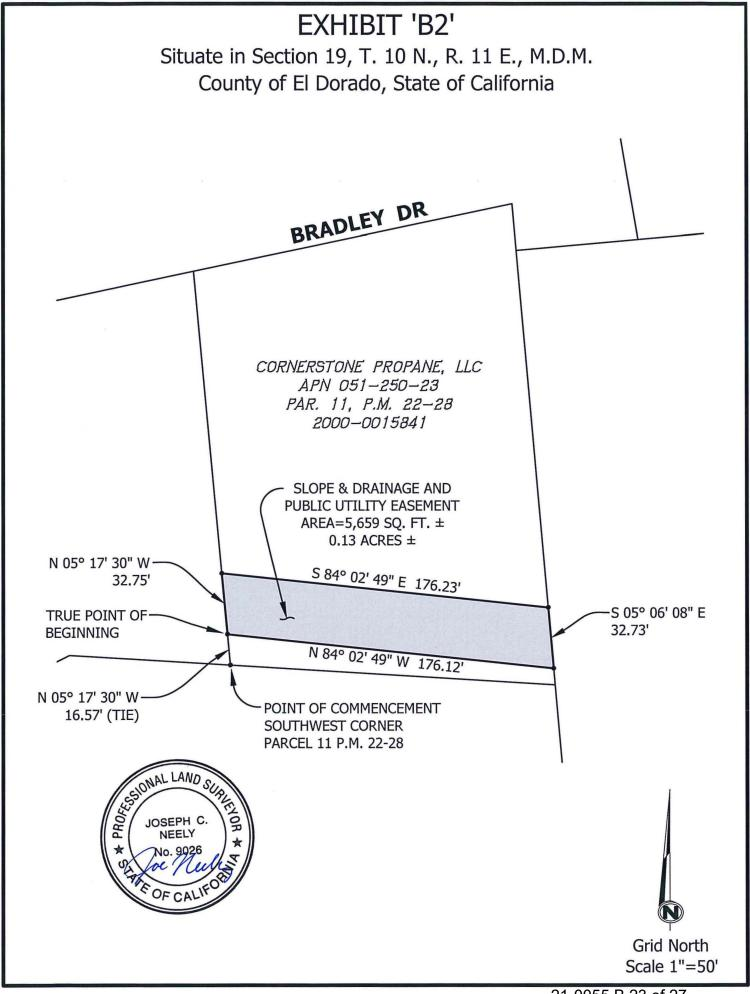


Exhibit E

RECORDING REQUESTED BY AND WHEN RECORDED MAIL TO:

County of El Dorado Department of Transportation Attn: ROW Unit 2850 Fairlane Ct. Placerville, CA 95667

APN: 051-250-023

Seller: AmeriGas Propane, L.P.

Project #: 72334

Mail Tax Statements to above. Exempt from Documentary Tax Transfer Per Revenue and Taxation Code 27383

Above section for Recorder's use

GRANT OF TEMPORARY CONSTRUCTION EASEMENT

AmeriGas Propane, L.P., a Delaware limited partnership, who acquired title as, Cornerstone Propane Operating LLC, a Delaware limited liability company successor by merger to Cornerstone Propane, L.P. a Delaware limited partnership, hereinafter referred to as "Grantor," grants to the COUNTY OF EL DORADO, a political subdivision of the State of California, hereinafter referred to as "Grantee," a temporary construction easement over, upon, and across a portion of that real property in the unincorporated area of the County of El Dorado, State of California, described as:

See Exhibits 'A3' and 'B3' attached hereto and by reference is made a part hereof.

This temporary construction easement is granted under the express conditions listed below:

- 1. In consideration of \$9,126.00 (nine thousand one hundred twenty six dollars AND 00/100) and other good and valuable consideration, the receipt and sufficiency of which is hereby acknowledged, Grantor does hereby Grant to Grantee an easement for temporary construction over and across those identified portions of the Grantor parcel.
- 2. Grantor represents and warrants that they are the owner of the property described in Exhibit 'A3' and depicted on the map in Exhibit 'B3' attached hereto and made a part hereof, and that Grantor has the exclusive right to grant the temporary construction easement.
- 3. This temporary construction easement is necessary for the purpose of constructing the Diamond Springs Parkway Phase 1B Project CIP No. 72334 (Project). Specifically, this temporary construction easement shall allow Grantee or its agents, employees, and contractors the right of ingress and egress as may be reasonably necessary for construction purposes, inclusive of such repairs, replacements, and removals as may be from time to time required as well as for other purposes incidental to construction of the project. Stockpiling or parking of vehicles or equipment is allowed to take place in this area. Included within this temporary construction easement is the right of ingress and egress of Grantee, its

- agents, employees, and contractors for warranty repairs and the correction of defects in the work within the first year following completion of construction. This right during the one-year warranty period survives the expiration of this easement.
- 4. The Temporary Construction Easement is for a period of 84 months from the date of full execution. Construction is anticipated to take 84 months. This Easement also covers a one-year warranty period.
- 5. Grantee agrees to indemnify and hold harmless Grantor from and against any liability arising out of the entry onto the property by Grantee or its agents, employees, and contractors during the term of this temporary construction easement. In the event of property damage, Grantee, at its sole option, may either repair the damage or pay the estimated costs for the repair.

IN WITNESS	S WHEREOF, Grantor I	nas herein subscribed its	s name on this	day of
GRANTOR:	title as, Cornerstone	.P., a Delaware limited Propane Operating LLC by merger to Cornersto nership	C, a Delaware limite	ed liability
Signature				
Print Name				

(All signatures must be acknowledged by a Notary Public)

EXHIBIT 'A3'

All that certain real property situate in Lot 5 of Section 19, Township 10 North, Range 11 East, Mount Diablo Meridian, County of El Dorado, State of California, being a portion of Parcel 11 as shown on that certain Parcel Map filed in Book 22, Page 28 of Parcel Maps in the Official Records of El Dorado County more particularly described as follows:

COMMENCING at the Southwest corner of said Parcel; thence along the westerly line of said Parcel North 5°17'30" West, 49.32 feet to the TRUE POINT OF BEGINNING; thence continuing along said westerly line North 5°17'30" West, 20.39 feet; thence leaving said westerly line South 84°02'49" East, 176.30 feet to the easterly line of said Parcel; thence along said easterly line South 5°06'08" East, 20.38 feet; thence leaving said easterly line North 84°02'49" West, 176.23 feet to the TRUE POINT OF BEGINNING. Containing 3,525 square feet (0.08 acres) more or less.

-End of Description-

See Exhibit 'B3' attached hereto and made a part hereof.

The Basis of Bearings of the above description is grid North and is identical to that shown on that certain Record of Survey filed in Book 31 of Surveys, page 143. Distances used in the above description are grid distances. Divide distances by 0.999855 to obtain ground level distances.

The purpose of the above description is to describe that portion of said parcel as a temporary easement for construction purposes.

JOSEPH JOSEPH

Joseph C. Neely, P.L.S. 9026 Associate Land Surveyor

for Neils

El Dorado County

Department of Transportation

Date: 10/24/19

