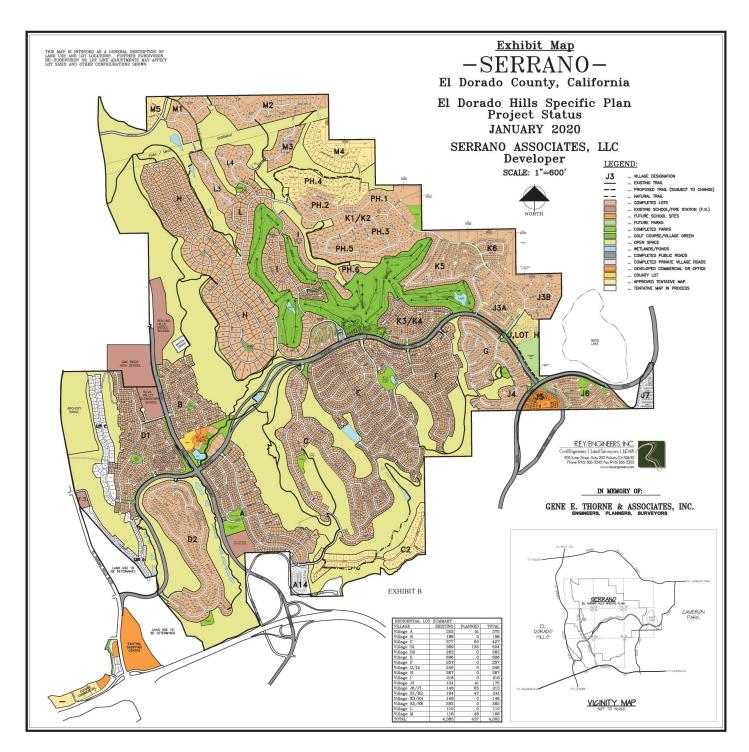
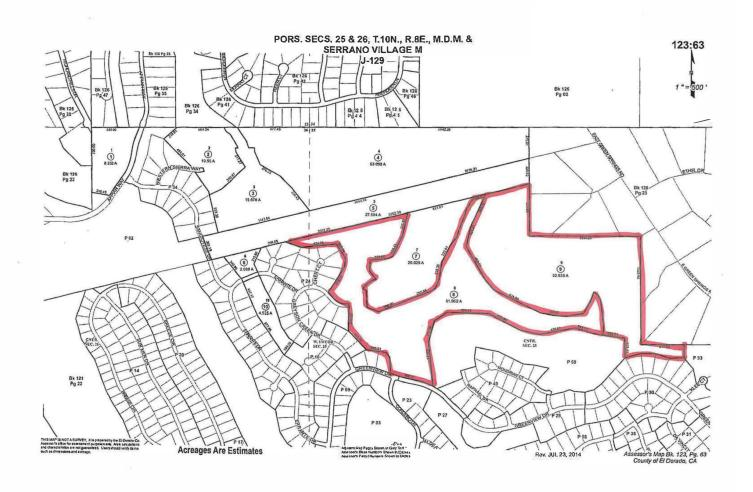


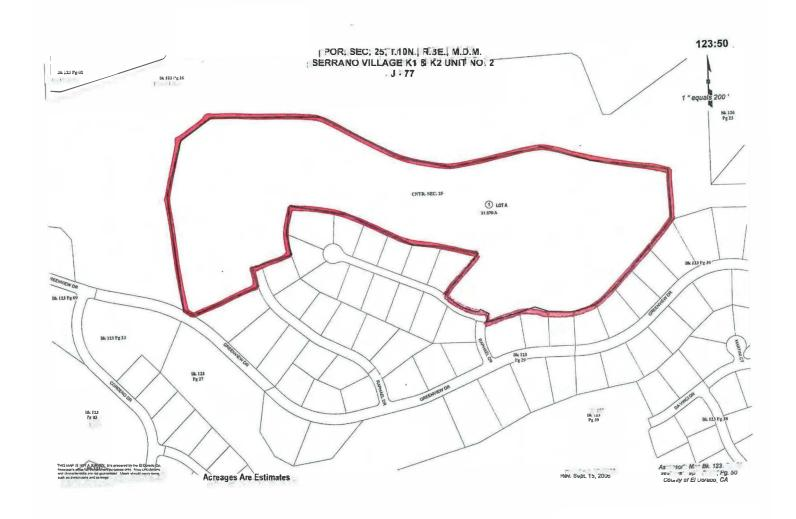
TM-F21-0005 Exhibit A: Location/Vicinity Map



TM-F21-0005 Exhibit B: Serrano Map



TM-F21-0005 Exhibit C: Assessor's Parcel Map



TM-F21-0005 Exhibit C: Assessor's Parcel Map

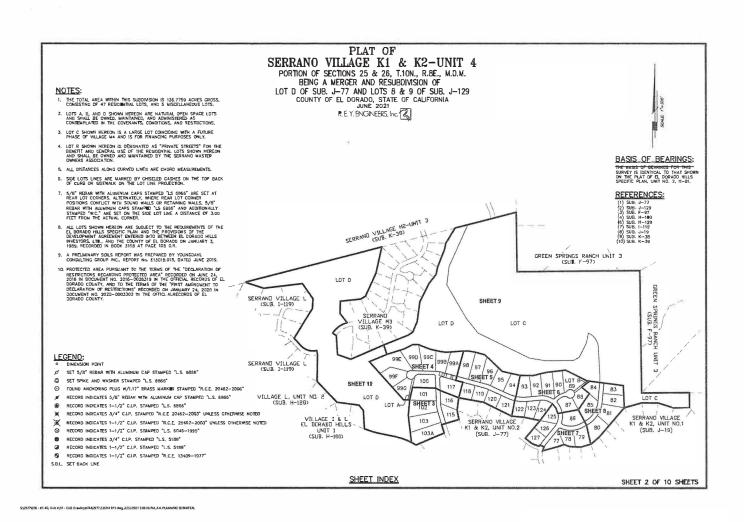
PLAT OF SERRANO YILLAGE KI & K2—UNIT 4 PORTION OF SECTIONS 25 & 25, TION, R.E., MAN. BEEN A MERCES RAY RESIDENCIAL COUNTY OF LOCAL PROPERTY OF SECTION 25 & 25, TION, R.E., MAN. BEEN A MERCES RAY RESIDENCIAL RESIDENCIAL PROPERTY OF SECTION 25 & 25, TION, R.E., MAN. BEEN A MERCES RAY RESIDENCIAL RESIDENCIAL PROPERTY OF SECTION 25 & 25, TION, R.E., MAN. BEEN A MERCES RAY RESIDENCIAL RESIDENCIAL PROPERTY OF SECTION 25 & 25, TION, R.E., MAN. BEEN A MERCES RAY RESIDENCIAL RESIDENCIAL PROPERTY OF SECTION 25 & 25, TION, R.E., MAN. BEEN A MERCES RAY RESIDENCIAL PROPERTY OF SECTION 25 & 25, TION, R.E., MAN. BEEN A MERCES RAY RESIDENCIAL PROPERTY OF SECTION 25 & 25, TION, R.E., MAN. BEEN A MERCES RAY RESIDENCIAL PROPERTY OF SECTION 25 & 25, TION, R.E., MAN. BEEN A MERCES RAY RESIDENCIAL PROPERTY OF SECTION 25 & 25, TION, R.E., MAN. BEEN A MERCES RAY RESIDENCIAL PROPERTY OF SECTION 25 & 25, TION, R.E., MAN. BEEN A MERCES RAY RESIDENCIAL PROPERTY OF SECTION 25 & 25, TION, R.E., MAN. BEEN A MERCES RAY RESIDENCIAL PROPERTY OF SECTION 25 & 25, TION, R.E., MAN. BEEN A MERCES RAY RESIDENCIAL PROPERTY OF SECTION 25 & 25, TION, R.E., MAN. BEEN A MERCES RAY RESIDENCIAL PROPERTY OF SECTION 25 & 25, TION, R.E., MAN. BEEN A MERCES RAY RESIDENCIAL PROPERTY OF SECTION 25 & 25, TION, R.E., MAN. BEEN A MERCES RAY RESIDENCIAL PROPERTY OF SECTION 25 & 25, TION, R.E., MAN. BEEN A MERCES RAY RESIDENCIAL PROPERTY OF SECTION 25 & 25, TION, R.E., MAN. BEEN A MERCES RAY RESIDENCIAL PROPERTY OF SECTION 25 & 25, TION, R.E., MAN. BEEN A MERCES RAY RESIDENCIAL PROPERTY OF SECTION 25 & 25, TION, R.E., MAN. BEEN A MERCES RAY RESIDENCIAL PROPERTY OF SECTION 25 & 25, TION, R.E., MAN. BEEN A MERCES RAY RESIDENCIAL PROPERTY OF SECTION 25 & 25, TION, R.E., MAN. BEEN A MERCES RAY RESIDENCIAL PROPERTY OF SECTION 25 & 25, TION, R.E., MAN. BEEN A MERCES RAY RESIDENCIAL PROPERTY OF SECTION 25 & 25, TION, R.E., MAN. BEEN A MERCES RAY RESIDENCIAL PROPERTY OF SECTION 25 & 25, TION, R.E., MAN. BEEN A MERCES RAY RESIDENCIAL PROPERTY OF			
SERVEY OF THE RUBBLE, THE STANDER PRICE ADMINIST OF INCIDENCE AND STREET IN THE SERVEY OF THE STANDER PRICE ADMINIST OF THE SERVEY OF A PRICE AND STREET OF THE SERVEY OF	REPER TO DOCUMENT #	SERRANO VILLAGE K1 & K2-UNIT 4 PORTION OF SECTIONS 25 & 26, T.10N., R.BE., M.D.M. BEING A MERGER AND RESUBDIVISION OF LOT D OF SUB. J-77 AND LOTS 8 & 9 OF SUB. J-129 COUNTY OF EL DORADO, STATE OF CALIFORNIA SEPTEMBER 2021	I MANE EXAMINED THE MAP. THE SUBDIMISON AS SMOON IS SUBSTANTALLY THE SAME AS IT APPEARED ON THE TENTION MAP, IF RECURED, AND MAY PAPPINED ALERATIONS REPEREY. ALL PROVISIONS OF DAPPER 2 OF THE SUBDIMISON MAP ACT MAY BE ADDITIONALLY FROM THE SUBDIMISON MAP ACT MAY BE ADDITIONALLY CONSIDER. HAVE BEEN COMPUED WITH, I AM SATISFED THAT THE MAP IS TECHNOLIZED, HAVE BEEN COMPUED WITH, I AM SATISFED THAT THE DATE. PREFER IN MOSPACION LS. 7189 CREATIVES.
LIGHER, FOR BOOK AND SECRET HAVE TROUBLES AND APPROVALLA WAS SECRET TO THAT CONTROLLED AND APPROVALLA WAS SECRET TO THAT CONTROLLED AND APPROVALLA SECRETARY TO THAT CONTROLLED AND APPROVALLA WAS SECRETARY TO THAT CONTROLLED AND APPROVAL AND APPROVALLA SECRETARY TO THAT CONTROLLED AND APPROVAL AND AP	BEHALF OF THE PUBLIC, THE FOLLOWING EASEMENTS FOR THOSE CERTAIN COMPANIES AND PUBLIC CHTMISS MICHAY ME INFORMS SERVICES WHERES, COUNTIES AND PUBLIC CONTINUES THAT THE FORM THE SERVICE WHERES, COUNTIES AND PUBLIC AND ADDRESS OF THE SERVICE WHERES, COUNTIES AND ADDRESS OF THE SERVICE WHERE ADDRESS OF THE SERVICE WHERE AND ADDRESS OF THE COUNTIES AREAS, THE SERVICE WHERE ADDRESS OF THE SERVICE WHERE ADDRESS OF THE SHORT AND ADDRESS OF THE COUNTIES AND THE SERVICE OF THE SERVICE WHERE ADDRESS OF THE SERVICE WHEN ADDRESS O	THIS MAP MES PERPARD BY ME OF LONDER MY DIRECTION AND IS TAKED UPON A PILLD SURVEY IN CONFORMANCE MY THE REQUIREMENTS OF THE SUBMISSION MAP ACT AND LOOAL ORDINANCE AT THE REQUIRE OF SERVIAND ASSOCIATES, LLC, IN APPRIL 2020. I THE ADDRESS OF SERVIAND ASSOCIATES, LLC, IN APPRIL 2020. I THE CHARACTER AND WILL OCCUPY THE POSTIONS INDICATED BY DECUMENTS MELL BE OF THE CHARACTER AND WILL DOCUMENT THE THE CHARACTER AND WILL BE SUPPRICENT TO LEARN LIFE WIS SUPPLIED TO THE CHARACTER AND WILL BE SUPPLIED THE CHARACTER AND WILL BE SUPPLIED THE	DEPUTY SURVEYOR COUNTY OF LODARDO, CALIFORNIA COUNTY TAX COLLECTOR'S STATEMENT: 1, K.C. COLDMAN, HERBRY STATE, THAT, ACCORDING TO THE RECORDS OF THIS OFFICE, THESE ARE NO LIBENS AGAINST THE SUBBUNDRON OF MAY PART THEREOF FOR LUNEAGE THATES, EXCEPT TAXES OR SPECIAL, ASSESSMENTS NOT YET PATABLE, PROVIDED THAT THE FIRAL MAP IS ACCEPTED FOR RECORD AND FILED PRIOR TO THE NEXT SUCCEEDING LID ONTE.
E POSTAL DESERVANT IN IN CAST PRICE AND ALCOHAT TO ALL STREET MORTH-OF-WAY. EXCEPT AS TERMS AND CAST FROM ABOVE ALL OTTERS MADE ARE REVEVOCABLE AND SHALL FROM THE APPROVALE AND SHALL FROM THE APPROVALE ONLY. SERRAND ASSOCIATES, LLC. A DOLLAR SECONDAY OF THE APPROVALE DISTRICT OF THE STATE OF THE APPROVALE DISTRICT OF THE STATE OF THE APPROVALS HAVE BEEN SATISFIED. BY	D. EASEMENTS FOR DIAMMAG. AND APPINTENANT DRAINAGE STRUCTURES AND FIPES WITHIN THE DRAINAGE ESEMENTS BROWN REPECT AND DOOR, HAND AND ONE, HAND THE PROPERTY OF	BRIAN THONNET L.S. 6588 BRIAN THONNET L.S. 6588	R.E. COLEMAN TAX COLLECTOR COUNTY OF EL DORADO, CALIFORNIA BY: DEPUTY
THE. A NOTARY PUBLIC OR OTHER OFFICER COMPLETING THIS CERTIFICATE WEBTERS ONLY THE IDENTITY OF THE OWN OF THE DORAND, CALFORNIA COUNTY OF IL DORAND, CALFORNIA BEYONE ACCOUNTY OF IL DORAND, CALFORNIA COUNTY OF ILD DORAND, CALFORNIA	EXCEPT AS SET FORTH ABOVE ALL OFFERS MADE ARE IRREVOCABLE AND SMALL REMAIN OPEN IN PERFECUTIVE DESITIE A RECEION OF SUCH OFFER BY THE APPLICABLE DNITY, SERRANO ASSOCIATES, LLC A DELAWARE LIMITED LABILITY COMPANY BY: PARKET REVELEQUENCE COMPANY A CALIFORMA CORPORATION MARKETON WILDER	I, IFFANY SCHILD, HEIBEY STAIT, THAT THE STHAL IMP CONFORUS SUBSTANTIALLY TO THE TRAINING MAP OF THE SUBDRISHOON APPOINCED ON MAINTY 2E, 2006 BY THE BOARD OF SUPERVISORS AND ANY APPROVED ALTERATORS THERDY AND THAT ALL CONCERNORS IMPOSED UPON SAID APPROVALS HAVE BEDY SATISFIED.	I, KIM DAMSON, MENEBY STATE THAT THE BOARD OF SUPERVISORS, BY COURT OF SUPERVISORS, BY COURT OF SUPERVISORS OF
COUNT OF S IA MORRY S. CARRY REFERENCE THAT E THAT ALL. THE EQUIPED CONSTRUCTION PLANS ON BEFORE ME, A NOTARY PUBLIC PERSONALLY APPEARED POR ON EACH STATE THAT ALL. THE EQUIPED CONSTRUCTION PROCESSARY AGRINANCE SHOWN PROCESSARY AGRINANCE SHOWN PROCESSARY AGRINANCE SHOWN PROCESSARY AGRINANCE SHOWN PROCESSARY AGRINANCE AND SUBSTRICT TO SECURE PROCESSARY AGRINANCE AND SHOWN PROCESSARY AGRINANCE AND SUBSTRICT TO SHOW PROCESSARY AGRINANCE SHOWN PROCESSARY AGRICANCE SHOWN PROCESSARY AGRICANCE SHOWN PROCESSARY AGRICANCE SHOWN PROCESSA	A NOTARY PUBLIC OR OTHER OFFICER COMPLETING THIS CREMENCATE WERRIES ONLY THE ODENITY OF THE NOTABLE AND SHORE THE ODENIES TO SHAPE THE ODENIES TO SHAPE THE ODENIES TO SHAPE THE ODENIES TO SHAPE THE ODENIES THAT ODENIES THE ODENIES THAT ODENIES THE ODENIES THAT ODENIES THE ODENIES THAT OFFI THAT OFFI THAT OFFI THAT OFFI THAT OFFI THAT ODENIES THAT OFFI TH	TREANY SCHAID DIRECTORS, PLANNING AND BUILDING DEPARTMENT COUNTY OF EL DORADO, CALIFORNIA COUNTY OF EL DORADO, CALIFORNIA	CLERK OF THE BOARD OF SUPERVISIONS COUNTY OF EL DORADO, CALFRINIA BY:
WITNESS MY MAND AND OFFICIAL SEAL COUNTY OF EL DORADO, CAUFORNIA COUNTY OF EL DORADO, CAUFORNIA COUNTY OF EL DORADO, CAUFORNIA OFFICIAL SEAL SIGNATURE: BY: OFFUTY OFF	COUNTY OF BOTONE ME. BEFORE ME. BEFORE ME. PERSONALLY APPEARED OF SAMESACIONY EMPERACE TO BE THE PERSON(S). MICH PROVIDED TO ME ON THE BEST TO THE WITHOUT STAND ACCOMMENDED TO ME WITHOUT SAME AND ACCOMMENDED TO ME WITHOUT STAND ACCOMMENDED TO ME WITHOUT SAME IN MEASURE AND ACCOMMENDED TO ME WITHOUT SAME IN MEASURE MEASURE AND AND THAT BY MEASURES SCALARDER(S) ON THE INSTRUMENT, THE PERSON(S) OR THE ENTITY ON BEHALF OF MEASURE AND THE PERSON(S) ACTED, DECENTED THE INSTRUMENT.	I. MOREN S. CASER, HEREBY STATE THAT ALL THE REQUIRED CONSTRUCTION PLANS AND SPECIAL ROOM STATE APPROVED AND THAT HE SIEROWINGSH HAS DECORDED THE NECESSARY AGREEMENT AND SUBMETTED THE REQUIRED SECURITY TO SECURE COMPLETION OF THE REQUIRED IMPROVEMENTS FOR THE SUBDIMSON.	PILED THIS DAY OF 20 AT, IN BOOKOF MAPS, AT PAGE, DOCUMENT NO
TMOI-13778 APPROVED JANUARY 28, 2006 EDSTING ASSESSOR'S PARCE, NO.'s: 123-500-001, 123-630-008, & 123-630-009 SHEELT I'UP' TO SHEELTS	WITNESS MY HAND AND OFFICIAL SEAL SCONTRIBE: PRINCIPAL PURCE OF HUSINESS; COUNTY OF INT COMMISSION EXPRESS.	COUNTY OF IL DORADO, CALIFORNIA	COUNTY RECORDER, CLERK COUNTY OF EL DORADO, CALIFORNIA BY:
	TMOI-1377R APPROVED JANUARY 28, 2006	EXISTING ASSESSOR'S PARCEL NO's.: 123-500-001, 123-630-008, & 123-630-009	SHEEL I UF TO SHEELS

E1-R2, Unix 410 - CAD Decempy(YAN,28T7.236FM R19.deg, 12/23/2020 1.0059 PA, 15T SARAUITAL, REYIS(D

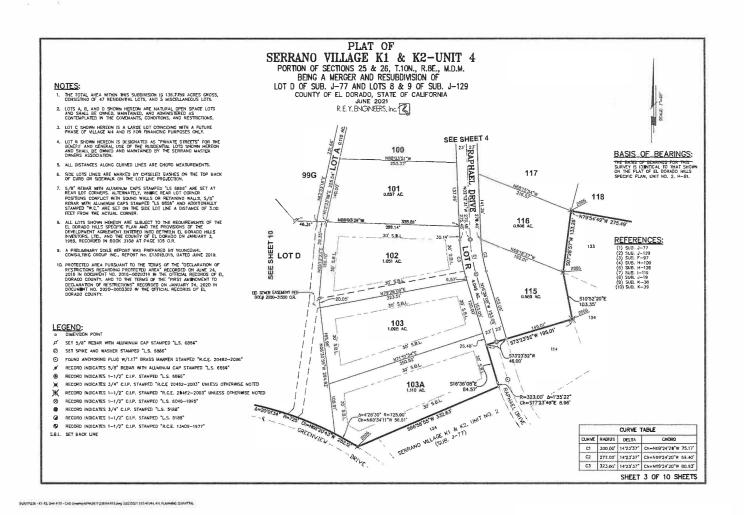
TM-F21-0005 Exhibit D: Final Map for Serrano Village K1 & K2, Unit 4

NOTICE OF RESTRICTION TO NOTICE OF RESTRIC			
BENNET OF SER REALIZE. SEE FLANDING SERVICENCE OF MARKET SERVICENCE AND PROCESS. A PUBLIC UNITED SERVICENCE SERVICENCE AND SE	RETER TO DOCUMENT #FOR NOTICE OF RESTRICTION RELATING TO LOT C. OWNER'S STATEMENT: THE UNDESTORAL UNMESS OF RECORD THE INTEREST, HEREBY CONSENT TO THE PREPARATION AND FILIDE OF THIS FINAL MAY, AND HEREBY CONSENT TO THE PREPARATION AND FILIDE OF THIS FINAL MAY, AND HEREBY MAKE AN PREPOCEABLE OFFITE OF BURGLANDIN NIET, FOR ROAD AND PUBLIC UTILITIES PROPUSES OF THAT APPREEDING THE THE OWNERS AND THE CONNITY OF EL DOMAGO DATED ARREPENT SETWENT HE UNDESCENDED OWNERS AND THE CONNITY OF EL DOMAGO DATED THE OWNERS AND THE CONNITY OF EL DOMAGO DATED THE OWNERS AND THE CONNITY OF EL DOMAGO DATED THE OWNERS AND THE CONNITY OF EL DOMAGO DATED THE OWNERS AND THE CONNITY OF EL DOMAGO DATED THE OWNERS AND THE CONNITY OF EL DOMAGO DATED THE OWNERS AND THE CONNITY OF EL DOMAGO DATED THE OWNERS AND THE CONNITY OF EL DOMAGO DATED THE OWNERS AND THE CONNITY OF EL DOMAGO DATED THE OWNERS AND THE CONNITY OF EL DOMAGO DATED THE OWNERS AND THE CONNITY OF ELDOMAGO DATED THE OWNERS AND THE OWNERS	SERRANO VILLAGE K1 & K2-UNIT 4 PORTION OF SECTIONS 25 & 26, T.10N., R.8E., M.D.M. BEING A MERGER AND RESUBDINSION OF LOT D OF SUB, J-77 AND LOTS 8 & 9 OF SUB. J-129 COUNTY OF EL DORADO, STATE OF CALIFORNIA	I HAVE EARANIED THE MARP, THE SUBDIVISION AS SHOWN IS SUBSTANTIALLY THE SAME AS IT APPEADED ON THE TENTAKE MAP, IF RECURED, AND MAY PERFORM DA ALL-PROVISIONS OF CHAPTER 2 OF THE SUBDIVISION MAY ACT TENTATIVE MAY IF REQUEST, HAVE BEEN COMPILED WITH, I AM SATISFIED THAT THE MAP IS TECHNICALLY CORRECT. DATE: FRUIT T. MOSSIAMERS LS. 7885 FRUIT T. MOSSIAMERS LS. 7885
LONGER, OF TOOL AND THE THE MOST TOWN AND STREET TOWN AS CONTROL TO THE CONTROL OF THE STREET TOWN AS CONTROL TO THE CONTROL OF THE STREET TOWN ASSOCIATED. D. ELEMENTS FOR DEALING AND ADDRESS OF THE STREET TOWN AS CONTROL TO THE CONTROL OF THE STREET TOWN ASSOCIATED. D. ELEMENTS FOR DEALING AND ADDRESS OF THE STREET TOWN AS CONTROL TO THE CONTROL OF THE STREET TOWN ASSOCIATED. D. ELEMENTS FOR DEALING AND ADDRESS ASSOCIATED TO THE CONTROL OF THE STREET TOWN ASSOCIATED. D. ELEMENTS FOR DEALING AND ADDRESS ASSOCIATED. D. E. POSTAL RESPONSE AS CONTROL AS CONTROL TO THE CONTROL OF THE STREET TOWN ASSOCIATED. D. E. POSTAL RESPONSE AS CONTROL OF THE MOST ASSOCIATED. D. E. POSTAL RESPONSE AS CONTROL OF THE MOST ASSOCIATED. D. POSTAL RESPONSE AS CONTROL OF THE ADDRESS ASSOCIATED. D. POSTAL RESPONSE AS CONTROL OF THE ADDRESS ASSOCIATED. D. POSTAL RESPONSE AS CONTROL OF THE ADDRESS ASSOCIATED. D. POSTAL RESPONSE AS CONTROL OF THE ADDRESS ASSOCIATED. D. POSTAL RESPONSE AS CONTROL OF THE ADDRESS ASSOCIATED. D. POSTAL RESPONSE AS CONTROL OF THE ADDRESS ASSOCIATED. D. POSTAL RESPONSE AS CONTROL OF THE ADDRESS ASSOCIATED. D. POSTAL RESPONSE AS CONTROL OF THE ADDRESS ASSOCIATED. D. POSTAL RESPONSE ASSOCIATED. D. POSTAL RESPONS	THE UNDERSONED DIMERS ALSO HEREWS OFFER TO THE COUNTY OF EL DORADO, ON BEHALF OF THE PUBLIC, THE FOLIUME CASSENITS FOR THISSE CETAIN COMPANIES AND PUBLIC ENTITIES MICH MEDITIES EXPLOSES. A PUBLIC UNITIES AND PROVIDES FOR UNDERSONED MIRES, CONDUITS AND PPELINES AND APPLIEDMENT FOR UNDERSONED MIRES AND APPLIEDMENT FOR UNDERSONED AND APPLIEDMENT FOR UNDERSONED AND APPLIEDMENT FOR UNDERSONED AND APPLIEDMENT FOR UNDERSONED AND APPLIEDMENT FOR HER FOR HERE OF THE PROVIDE FIREMENT (15-20) PEET OF EACH LOT SHOWN HEREON AND THE PROVIDED AND AND THE PROVIDED AND THE PUBLIC HEREOF OFFERED FOR DOLCATION AND THE PUBLIC AND THE PUBLIC AND THE PUBLIC AND THE LOTS, COMMON AREAS, AND LOT A FOR THE PUBLIC AND THE LOTS, COMMON AREAS, AND LOT A FOR THE PUBLIC SECOND OF THE LOTS, COMMON AREAS, AND LOT A FOR THE PUBLIC SECOND OF THE LOTS, COMMON AREAS, AND LOT A FOR THE PUBLIC SECOND OF THE LOTS, COMMON AREAS, AND LOT A FOR THE PUBLIC SECOND OF THE LOTS, COMMON AREAS, AND LOT A FOR THE PUBLIC SECOND OF THE LOTS, COMMON AREAS, AND LOT A FOR THE PUBLIC SECOND OF THE LOTS.	THES MAP MAS PERSARD DY ME OR UNDER MY DIRECTION AND IS BASED MEON A PINED SURVEY IN CONFIDENMENT WITH THE PRODUCTIONSTS OF THE SUBMISSION MAP ACT AND LOCAL ORIGINANCE AT THE REDUCTS OF SERVIAND ASSOCIATES, LLC, IN APPRIL 2020, I LOCAL ORIGINANCE AT THE REDUCTS OF SERVIAND ASSOCIATES, LLC, IN APPRIL 2020, I APPRIVATE LITERATURY MAP AND THAT THE MORNINGHTS MILE DE OTHE CHARACTER AND WILL OCCUPY THE POSITIONS INDICATED BY DECOMPER 2021 AND THAT SAID MONUMENTS MILL BE SYPTIGENT TO THAT SHE THE SURVEY OF DE RETRIANZED.	DEPUTY SURVEYOR COUNTY OF LODGROU, CAUFGRINA COUNTY TAX COLLECTOR'S STATEMENT: I, K.E. COLLINA, HERBY STATE, THAT, ACCORDING TO THE RECORDS OF THIS OFFICE, IT ALE COLLINA, HERBY STATE THAT, ACCORDING TO THE RECORDS OF THIS OFFICE, STATE, COLLIN, HINDEPARA, TO LODGE THAT STATE STATE THAT STATE THAT STATE OFFI COLLINATION STATE THAT STATE STATE STATE OFFI COLLINATION OF THE STATE THAT STATE STATE STATE OFFI STATE THE PHAY, MAP IS ACCEPTED FOR RECORD AND FILED PRIOR TO THE NEXT SUCCEEDING LEN DATE.
EXERPT AS SET FORM ABOVE ALL OFFERS MOC ARE IRREPOVACIONE AND SMALL REMAIN OPEN IN REPORTUTY CERPTIF A SECTION OF SUCH OFFER BY THE APPLICABLE CHITTY. SERRANO ASSOCIATES, LLC OF CLAMPEL LIMITED LUBBUITY COMPANY A CLUFFORM CONFORMANY A CLUFFORMANY A CLUF	D. EASUBLITE FOR ROMANGE, AND APPUNITUANT DRIMANGE STRUCTURES AND PIPES WHITHIN THE DRIMANGE EASUBLITES SHOWN HERDER AND STROM AND ONE HATE (7-1/2) FEET ON EACH SDG OF ALL NATURAL, OR CONSTRUCTED DRIAWAGE WAYS WHICH CHEST WITHIN THE SUBMISSION, SUBJECT TO THAT CERTAIN ARREPMENT BETWEEN THE (INDERSINGED OWNER AND EL DORADO COUNTY DATED 20. RECORDED AT DOCUMENT ON THE COMPONATED BY REFERENCE IN THIS OWNERS STATEMENT AS IF SET FORTH IN FULL.	BHAN THOUNKET LS. EBGE # MA. 6865	R.E. COLEMAN TAX COLFETOR COUNTY OF E DORADD, CALFORNIA BY: DEPUTY
A NOTARY PUBLIC OF OTHER OFFICE COUPLETING THIS CORTIFICATE VARIES ONLY THE REPORT OF THE COUNTY OF EL DORADO, CALFORNIA NOTARY ACKNOWLED COMENT STATE OF	DICEPT AS SET FORTH ABOVE ALL OFFERS MADE ARE INTERCOCABLE AND SHALL RELAIN OFFEN IN PERFECTIVIT CESTIFE A RELECTION OF SUCH OFFER BY THE APPLICABLE ENTITY, SERRANO ASSOCIATES, LLC A SELAMATE LIMITED LIABULITY COMPANY BY. PARKET DEVICEMENT DEVICEMENT COMPONITY A CALIFORNIA COMPONITION MANAGEM SHEETER	I, TIFFAMY SCHAID, METERY STATE THAT THES FINAL LAB CONFORMS SUSTAINTIALLY TO THE TRIANTIVE LAB OF THIS INSURPRISH APPOVED ON JAMAIST 26, 2006 BY THE BOARD OF SUPERVISORS AND MAY APPROVED ALTERATIONS THEREOF AND THAT ALL COMDITIONS IMPOSED UPON SAID APPROVALS HAVE BEEN SATISFIED.	ORDER ON DISCOVERY AND ACCEPTS ON BEHALF OF PRIMES PUBLIC DUTTIES HALL MAP OF THIS SUDDIVISION AND ACCEPTS ON BEHALF OF PUBLIC POPULATION, STANDARDS, THE EASEMENTS AS SHOWN RECOM AND AS OFFICED FOR BEDEATION, EXCEPT DRIMAGE EASEMENTS AND LOT IN WHICH ARE HEREDY REJECTED.
COUNTY OF NOME AS DEFORE VI. A NOTARY PUBLIC WHO PROVID TO USE ON THE PASS OF SATISFACTORY EXPERTED. THE PRESSURE WHO PROVID TO USE ON THE PASS OF SATISFACTORY EXPERTED. THE PRESSURE WHO PROVID THE COUNTY OF TH	A NOTARY PUBLIC OR OTHER OFFICER COMPLETING THIS CERTIFICATE VESIFIES ONLY THE IDENTITY OF THE MONOMOULA WORKS THE IDENTITY OF THE MONOMOULA WORKS THE MONOTHER HOLD REPORT OF THE MONOTHER TRUITMUNITIES, ACCURACY, OR WARSTY OF THAT OCCURENT.	TIFFANY SCHMID DIRECTOR, PLANNING AND BUILDING DEPARTMENT PRINCIPAL PLANNER	COUNTY OF EL DORADO, CALIFORNIA
L CERIFY UNDER DEMANY OF PREAJBY MIDRET THE LANS OF THE STATE OF AUDREW'S: GABER RCE 45187 WITHESS MY HAND AND OFFICIAL SEAL COUNTY OF EL DORADO, CAUFORNIA SIGNATURE: WITHESS MY HAND AND OFFICIAL SEAL COUNTY OF EL DORADO, CAUFORNIA DEPUTY OF COMPRISON DIFFES.	COUNTY OF \$155 ON A MOTARY PUBLIC	T. ANDREYS. CARRA MECRO STATE THAT FALL THE RECORRED CONSTRUCTION FLANS AND SECRETATIONS WERE REPORTED AND HATTHE SUBDIVINES HAS EXECUTED THE NECESSARY AGREEMENT AND SLIBMITTED THE REQUIRED SEQURITY TO SEQURE COMPLETION OF THE REQUIRED IMPROVEMENTS FOR THE SUBDIVISION.	FILED THIS DAY OF
TMD1-1377R APPROVED JANUARY 25, 2006 EXISTING ASSESSOR'S PARCEL NO's: 123-500-001, 123-630-008, & 123-830-009 SHEET 1 OF 10 SHEETS	I CERTIFY UNDER PERMATY OF PERMAYS WINDER THE LANS OF THE STATE OF CALIFORNIA THE FORECOUNG PERMAGNACH IN STRUE AND CORRECT, WITNESS MY HAND AND OFFICIAL SEAL. SIGNATURE: PRINCIPAL PLACE OF BUSINESS: COUNTY OF	COUNTY ENGINEER	COUNTY OF EL DORADO, CALIFORNIA BY:
	TMD1-1377R APPROVED JANUARY 26, 2006	EXISTING ASSESSOR'S PARCEL NO'n: 123-500-001, 123-630-006, & 123-630-009	SHEET 1 OF 10 SHEETS

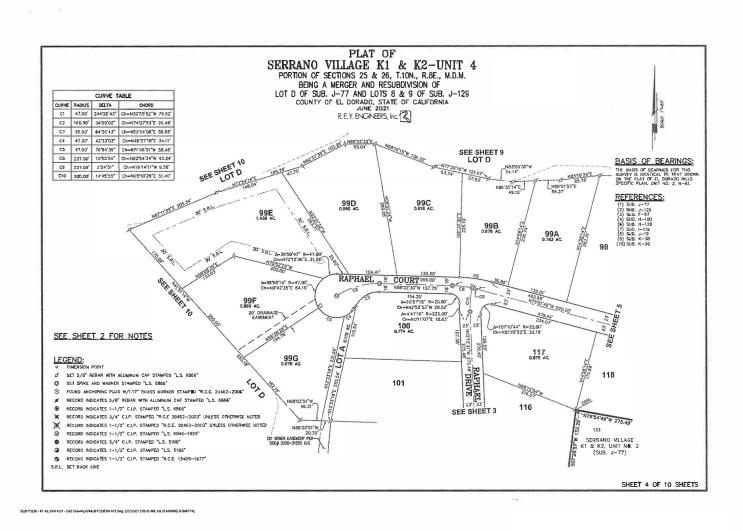
TM-F21-0005 Exhibit D: Final Map for Serrano Map K1 & K2, Unit 4



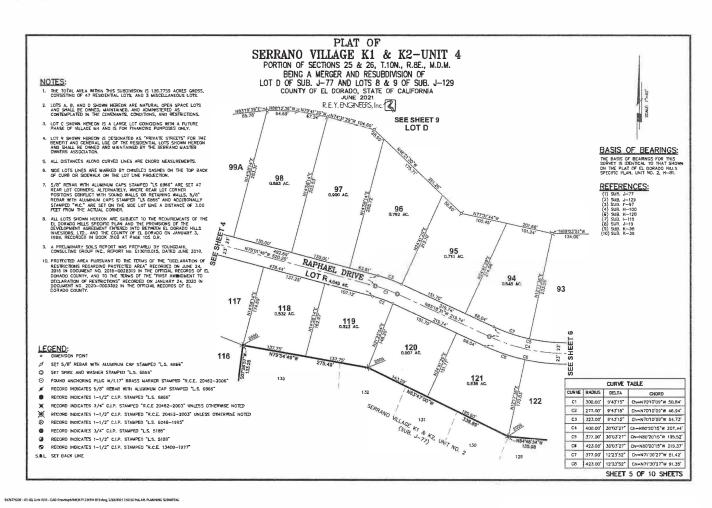
TM-F21-0005 Exhibit D: Final Map for Serrano Village K1 & K2, Unit 4



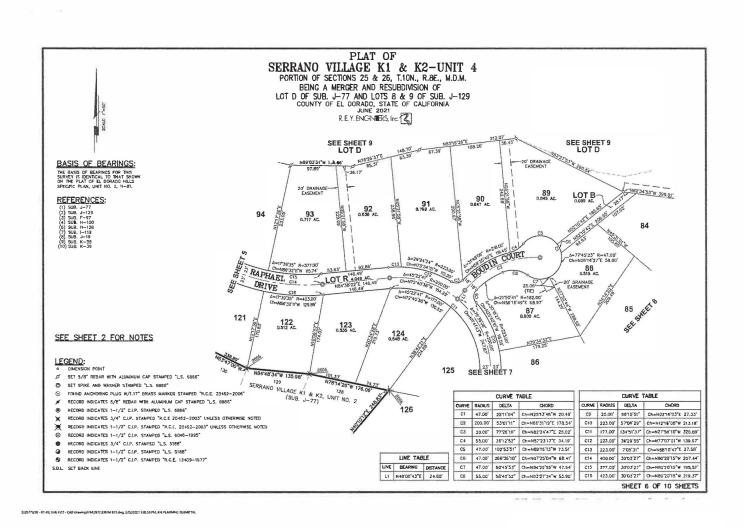
TM-F21-0005 Exhibit D: Final Map for Serrano Village K1 & K2, Unit 4



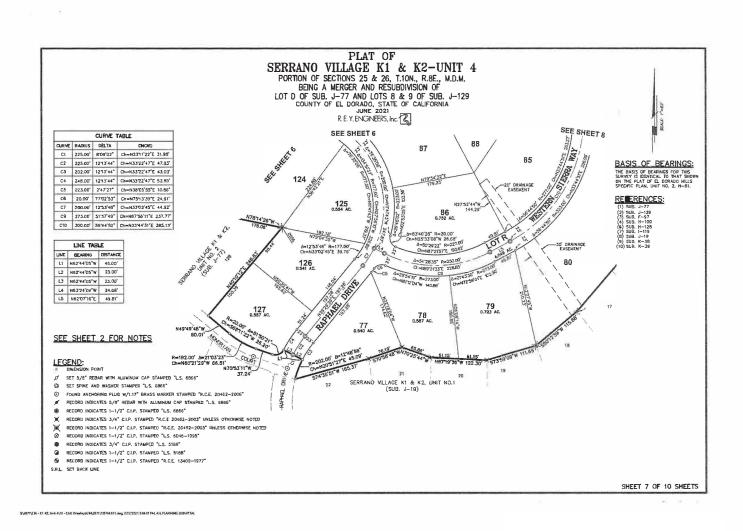
TM-F21-0005 Exhibit D: Final Map for Serrano Village K1 & K2, Unit 4



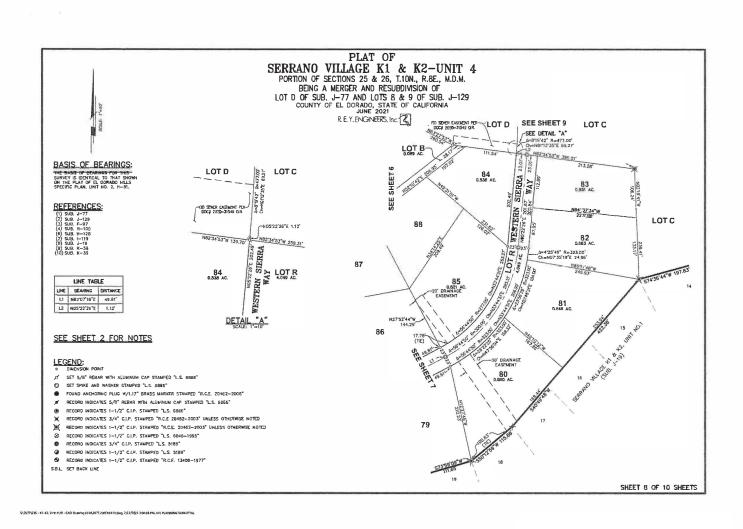
TM-F21-0005 Exhibit D: Final Map for Serrano Village K1 & K2, Unit 4



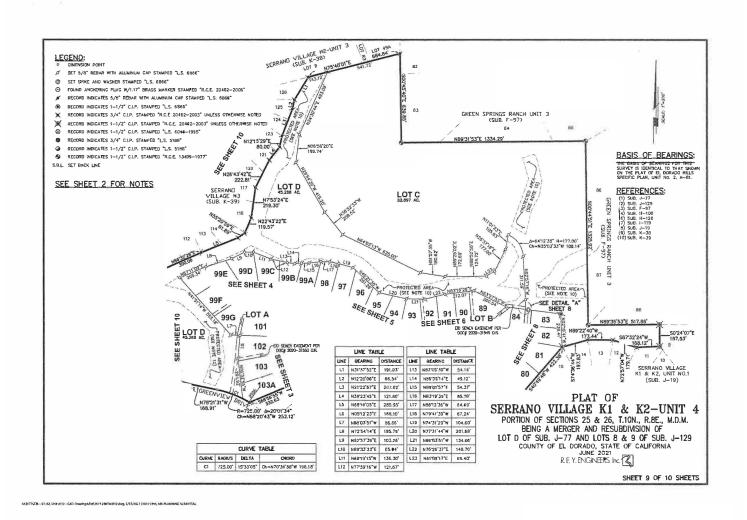
TM-F21-0005 Exhibit D: Final Map for Serrano Village K1 & K2, Unit 4



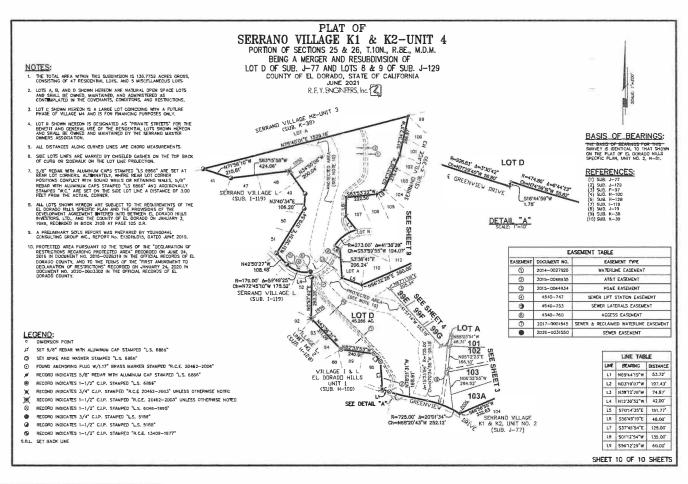
TM-F21-0005 Exhibit D: Final Map for Serrano Village K1 & K2, Unit 4



TM-F21-0005 Exhibit D: Final Map for Serrano Village K1 & K2, Unit 4

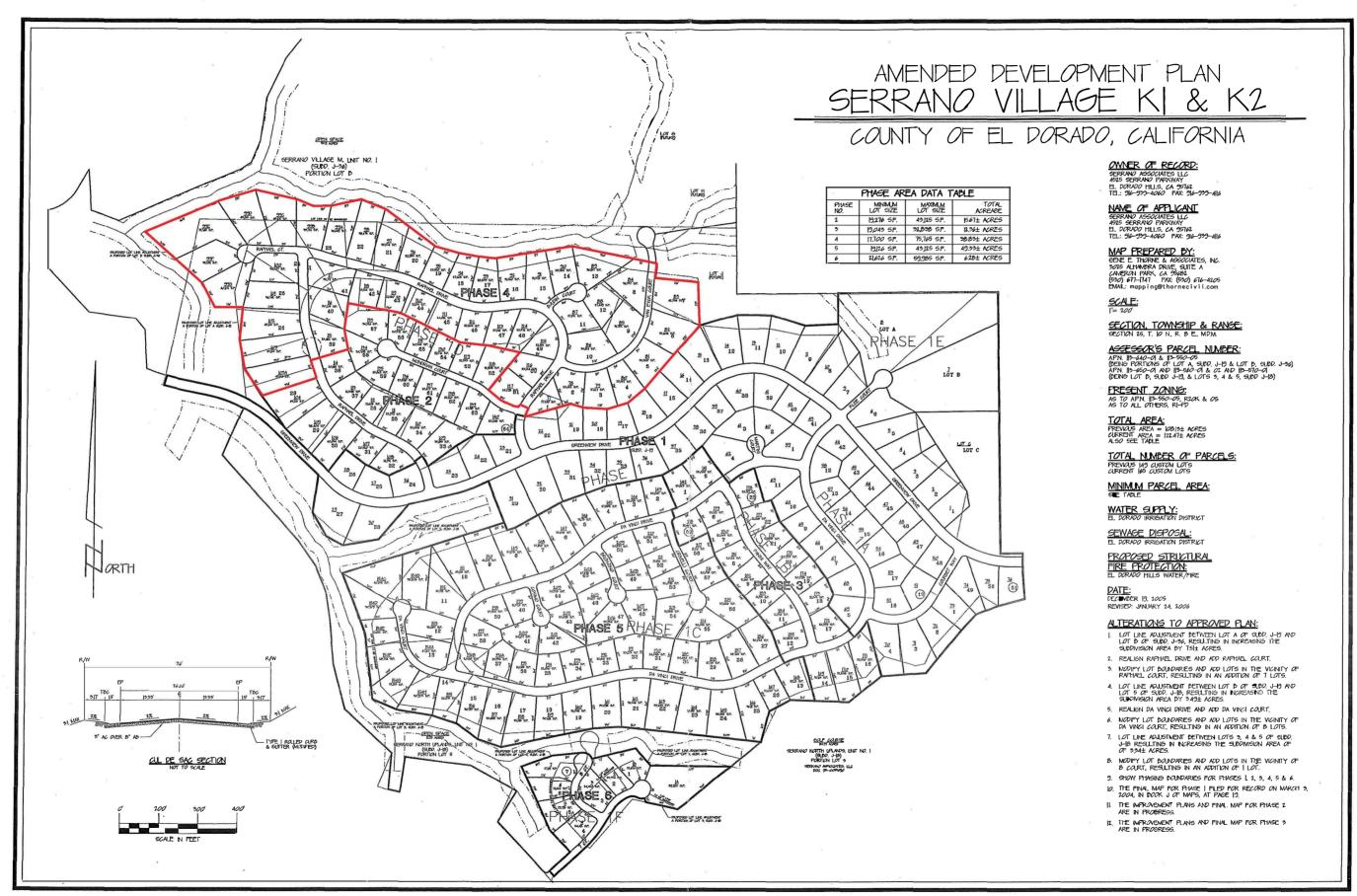


TM-F21-0005 Exhibit D: Final Map for Serrano Village K1 & K2, Unit 4



28774216 - K1-K2, Unit 41/0 - GAD Disserings/FR42617-236FM R1916-15 2/22/2021 3:36415 PM, AN, PLANNING SUBMITTAL

TM-F21-0005 Exhibit D: Final Map for Serrano Village K1 & K2, Unit 4



TM-F21-0005 Exhibit E: Tentative Map (TM01-1377) for Serrano Village K1/K2, Unit 4

Exhibit F

VERIFICATION OF FINAL MAP CONFORMANCE WITH CONDITIONS OF APPROVAL

Final Map TM-F21-0005 – Serrano Village K1 & K2, Unit 4

TM01-1377R- As approved by the Planning Commission January 26, 2006

Conditions of Approval

Department of Transportation (DOT)

1. All roads shall be constructed in conformance with the Design and Improvement Standards Manual with the following specifications:

Road	Standar d Plan	Road Width*	Right-of-Way Width	Exceptions/Special Notes
Greenview Drive	Std Plan 101B	40-ft. (50° R/W), plus utility/slope easements	50-feet plus utility / slope easements	Type 1 rolled curb & gutter* with 4-ft. sidewalks
Courbet Way, Da Vinci Drive, Pannini Way, Raphael Drive	Std Plan 101B	36-ft. (46' R/W), plus utility/slope easements	46-feet plus utility / slope easements	Type 1 rolled curb & gutter*
Martini Court, Crivelli Court, Bronzino Court, Cosimo Court, Mondrian Court, Boudin Court, Klee Court, Van Eyck Court, 7 Court, 8 Court, Da Vinci Court, Raphael Court	Std Plans 101B & 114	28-ft. (36' R/W), plus utility/slope easements	36-feet plus utility/slope easements	Cul-de-sac to be installed. No sidewalks. Type 1 rolled curb.

^{*}Type 2 vertical curb & gutter adjacent to park site and open space
All road widths in the above table are measured from curb face to curb face

Where constrained by topography, sidewalks may be located outside of the right-of-way and meander as a means to provide interest and variety in alignment. The alignment and

design of the sidewalks shall be reviewed and approved by DOT prior to the filing of the final map. Sidewalks shall be connected to any walk/trial systems in the project open space areas. Pedestrian easements shall be provided where necessary.

Staff Verification: Condition Satisfied. The lots within this subdivision are constructed pursuant to the improvement plans for Serrano Village K1 & K2 Unit 4 as approved by the County Engineer on June 11, 2020.

2. An irrevocable offer of dedication, in fee, for the required rights-of-way (R/W) as indicated above, shall be made for the proposed roads, with slope easements where necessary. Said offer shall be rejected at the time of the Final Map. The offer shall be subject to that agreement between Serrano and the County, recorded as document 98-0015833-00 on March 26, 1998. Subject to the above agreement, all roads are offered in fee to the Master Owner's Association simultaneously with the filing of the Final Subdivision Map.

Staff Verification: Condition Satisfied. The applicant has provided for the Offer of Dedication on Sheet One of the Final Map.

3. An irrevocable offer of dedication, in fee, for the required rights-of-way (R/W) of 47-feet in radius, shall be made for the proposed cul-de-sac bulbs, with slope easements where necessary. Said offer shall be rejected at the time of the final map. The offer shall be subject to that agreement between Serrano and the County, recorded as document 98-0015833-00 on March 26, 1998. Subject to the above agreement, all roads are offered in fee to the Master Owner's Association simultaneously with the filing of the Final Subdivision Map.

Staff Verification: Condition Satisfied. The applicant has provided for the Offer of Dedication on Sheet 1 of the Final Map.

4. The Master Covenants, Conditions and Restrictions (CC&Rs) shall provide that no parking shall be permitted within cul-de-sac bulbs which have a radius to curb-face which is less than County standards and shall provide for enforcement of such provisions. Additionally, the CC&Rs shall include a provision for off-street parking to compensate for lack of parking normally provided within the cul-de-sac. The CC&Rs shall contain a provision that lots fronting on a cul-de-sac bulb shall either provide a three-car driveway or provide sufficient depth of driveway (18-feet per parking stall) to accommodate longitudinal and/or lateral parking for three spaces.

Staff Verification: Condition Satisfied. The applicant recorded the Serrano Master CC&Rs on August 24, 1995. This provision is met within the current established CC&Rs, noted in Article 8: Parking Requirements.

5. A Vehicular Access Restriction for lots contiguous to Greenview Drive shall be shown on the final map(s) for those corner lots having access to intersecting minor roadways.

- Staff Verification: This condition is not applicable to this phase of development given that no lots front along Greenview Drive.
- 6. Bus turnouts shall be constructed at locations required by El Dorado Transit and the appropriate school district.
 - Staff Verification: Condition Satisfied. No bus turnouts are required for this phase of development. The lots within this subdivision are constructed pursuant to the improvement plans for Serrano Village K1 & K2 Unit 4 as approved by the County Engineer on June 11, 2020.
- 7. A final drainage plan shall be prepared in accordance with the County of El Dorado Drainage Manual, subject to review and approval by DOT. Drainage facilities shall be designed and shown on the project improvement plans consistent with the final drainage plan and the El Dorado Hills Specific Plan Master Drainage Study. The developer shall install said drainage facilities with the respective phase of construction, or as specified in the final drainage plan.
 - Staff Verification: Condition Satisfied. The lots within this subdivision are constructed pursuant to the improvement plans for Serrano Village K1 & K2 Unit 4 as approved by the County Engineer on June 11, 2020.
- 8. Cross lot drainage shall be avoided wherever possible. The CC&Rs for Village K1 & K2 shall include a requirement for a grading and drainage plan to be submitted for review and approval of the Architectural Control Committee of the Master or Village Homeowners' association at the time of building permit application. The CC&Rs shall require all "downhill" lots must be designed to accept any drainage from uphill lots and the Master or Village Homeowners' Association shall enforce this condition.
 - Staff Verification: Condition Satisfied. The CC&Rs were recorded on August 24, 2995. Drainage requirements are stated in Article Nine of the CC&Rs and in the Serrano El Dorado Owner's Association Design Guidelines.
- 9. Drainage Maintenance shall be the responsibility of the Master Owner's Association. Therefore, all easements for drainage facilities shall first be offered to the County of El Dorado with rejection; the offer shall be subject to that agreement between Serrano and the County recorded as document 98-0015834-00 on March 26, 1998. Pursuant to the terms of said agreement, upon rejection by the County, all drainage easements will be subsequently offered to the Master Owner's Association simultaneously with the filing of the Final Subdivision Map.
 - Staff Verification: Condition Satisfied. Easements for drainage are included as Note D on Sheet One of the Final Map. An Irrevocable Offer for Drainage (IOD) easement has been submitted to the Planning Department with the Final Map.

10. Prior to the recordation of a final map in Village K1 & K2, the CC&Rs shall be submitted to the Planning Director to ensure that: the responsibilities for drainage maintenance are specified; that procedures and responsibilities for site plan and architectural review in compliance with the requirements of the Design Guidelines, Appendix B of the Specific Plan are provided; and that the CC&Rs contain other provisions as specified by conditions of this map.

Staff Verification: Condition Satisfied. The CC&Rs were recorded on August 24, 1995. Requirements for architectural review and drainage are set forth in Article Nine of the CC&Rs and in the Serrano El Dorado Owners' Association Design Guidelines.

11. The final map shall show all drainage easements consistent with the County of El Dorado Drainage Manual, the project final drainage plan, and the project improvement plans.

Staff Verification: Condition Satisfied. The lots within this subdivision are constructed pursuant to the improvement plans for Serrano Village K1 & K2 Unit 4 as approved by the County Engineer on June 11, 2020.

12. The developer shall enter into an Improvement Agreement with the County and provide security to guarantee performance of the Improvement Agreement as set forth within the County of El Dorado Major Land Division Ordinance.

Staff Verification: Condition Satisfied. The applicant has provided the Improvement Agreement and security to the satisfaction of County Counsel.

13. The Final Grading Plan shall comply with the provisions of the Grading Ordinance pertaining to terracing on slopes exceeding 25-feet in height, including accessibility, intervals, and cross section geometry.

Staff Verification: Condition Satisfied. The lots within this subdivision are constructed pursuant to the improvement plans for Serrano Village K1 & K2 Unit 4 as approved by the County Engineer on June 11, 2020.

14. Erosion control and drainage design from residential areas into the open space areas and shall employ natural appearing methods. The use of native plant materials is required where re-vegetation is proposed.

Staff Verification: Condition Satisfied. The lots within this subdivision are constructed pursuant to the improvement plans for Serrano Village K1 & K2 Unit 4 as approved by the County Engineer on June 11, 2020.

15. Should asbestos-containing rock be exposed during grading, construction of roads, excavation for underground facilities, building foundations or any construction related activity, County Ordinance No. 4548 shall apply.

Staff Verification: Condition Satisfied. Contingency measures for encountering asbestos-containing rock are included on the Improvement Plans (Note 18, General Notes). A Fugitive Dust Plan was accepted and approved by Air Quality Management District (AQMD) on June 27, 2019.

Fire Department

16. The potable water system for the purpose of fire protection for this residential development shall provide a minimum fire flow of 1,500 gpm with a minimum residual pressure of 20 psi for two-hour duration. This fire flow rate shall be in excess of the maximum daily consumption rate for this development. A set of engineering calculations reflecting the fire flow capabilities of the system shall be supplied to the fire department for review and approval. This requirement is based on a single family dwelling 4,800-square-feet or less in size. Any home larger than 4,800-square-feet shall be required to provide the fire flow for the square footage of that dwelling or shall be fire sprinklered in accordance with NFPA 13 D and Fire Department Requirements.

Staff Verification: Condition Satisfied. The lots within this subdivision are constructed pursuant to the improvement plans for Serrano Village K1 & K2 Unit 4 as approved by El Dorado Hills Fire Department (Fire Department) on June 10, 2020.

- 17. This development shall install Mueller Dry Barrel fire hydrants conforming to El Dorado Irrigation District specifications for the purposes of providing water for fire protection. The spacing between hydrants in this development shall not exceed 500-feet on center. The exact location of each hydrant shall be determined by the Fire Department.
 - Staff Verification: Condition Satisfied. The lots within this subdivision are constructed pursuant to the improvement plans for Serrano Village K1 & K2 Unit 4 as approved by the Fire Department on June 10, 2020.
- 18. To enhance the night-time visibility, each hydrant shall be painted with safety white enamel and marked in the roadway with a blue reflective marker as specified by the fire department and Fire Safe Regulations.
 - Staff Verification: Condition Satisfied. The lots within this subdivision are constructed pursuant to the improvement plans for Serrano Village K1 & K2 Unit 4 as approved by the Fire Department on June 10, 2020.
- 19. In order to provide this development with adequate fire and emergency medical response during construction, all access roadways and fire hydrant systems shall be installed and in service prior to framing of any combustible members as specified by the Fire Department Standard 103.
 - Staff Verification: Condition Satisfied. The lots within this subdivision are constructed pursuant to the improvement plans for Serrano Village K1 & K2 Unit 4 as approved by the Fire Department on June 10, 2020.

20. A secondary access road, providing permanent or temporary looped circulation for each phase of development, must be constructed prior to the first building permit being issued for any residential structure except where the issuance of building permits is for model homes, which shall be unoccupied. Such looped circulation shall be subject to the approval of, or may be modified by the El Dorado Hills Fire District.

Staff Verification: Condition Satisfied. The lots within this subdivision are constructed pursuant to the improvement plans for Serrano Village K1 & K2 Unit 4 as approved by the Fire Department on June 10, 2020.

21. The lots that are one acre and greater shall be provided with a minimum setback requirement of 30-feet, as required by the Fire Safe Regulations.

Staff Verification: Condition Satisfied. The final map provides for the 30-foot setbacks on Lots 99E, 102, 103, and 103A.

22. This village shall comply with all requirements as set forth in the Serrano Wildfire Management Plan.

Staff Verification: Condition Satisfied. The Fire Department and Cal Fire approved a Wildland Fire Safe Plan for the Serrano community in May 2019.

23. Open space Lot E of Subdivision J-36 and Lot 5 of Subdivision J-18 have no access for emergency personnel and equipment to suppress a wildland fire within this area. The applicant shall be required to provide access from the street right-of-way consisting of an aggregate base surface generally behind, but not necessarily adjacent to, Lots 84, 89 through 99G, and 102 and 103A no later than occupancy of the first home in Phase 4, and Lots 150 through 152, 154B through 154H, and 155 through 160 no later than occupancy of the first home in Phase 5 in accordance with Fire Department requirements. The developer or developer's successor in interest to the open space lots shall be responsible for the on-going maintenance of the access.

Staff Verification: The developer has acknowledged this condition. This condition will be verified at the building permit stage.

24. Any fencing installed at the common border with Wildland Open Space Areas shall be constructed of non-combustible fencing. If fencing is installed between Wildland Open Space Areas and Lots 94, 98, 99D, 154D, and 154H, the non-combustible fencing shall have a three-foot wide gate located in accordance with Fire Department requirements to allow emergency access into the open space area and shall be equipped with a Knox Lock. Lot owners are responsible to supply the Knox lock and install the fencing and emergency gate at the time of construction of a home on the lot. Lot owners shall be responsible for any repairs to the gate or Knox lock, enforceable through the Serrano Owners' Association.

Staff Verification: Condition Satisfied. The Serrano Wildland Fire Safe Plan requires non-combustible fencing adjacent to the natural open space areas. The requirement for a gate to the open space equipped with a Knox Lock has been omitted by the Fire Department in a letter to the Developer dated March 26, 2013.

25. The driveways serving this project shall be designed to a maximum of 20-percent grade as required by the Uniform Fire Code.

Staff Verification: The developer has acknowledged this condition. This condition will be verified at the building permit stage.

26. This development shall be conditioned to develop and implement a Wildland Fire Safe Plan that is approved by the Fire Department.

Staff Verification: Condition Satisfied. The Fire Department and Cal Fire approved a Wildland Fire Safe Plan for the Serrano community in May 2019.

27. This development shall be prohibited from installing any type of traffic calming device that utilizes a raised bump section of roadway.

Staff Verification: Condition Satisfied. The lots within this subdivision are constructed pursuant to the improvement plans for Serrano Village K1 & K2 Unit 4 as approved by the Fire Department on June 10, 2020.

El Dorado County Air Quality Management District (AQMD)

28. Project construction will involve grading and excavation operations, which will result in a temporary negative impact on air quality with regard to the release of particulate matter (PM10) in the form of dust, District Rules 223 and 223.1 and 223.2, which address the regulations and mitigation measures for fugitive dust emissions and asbestos emission, shall be adhered to during the construction process. Mitigation measures for the control of fugitive dust and asbestos shall comply with the requirements of Rules 223, 223.1, and 223.2, whichever rule is appropriate. In addition, the appropriate Fugitive Dust Prevention (FDP) Application or Asbestos Dust Mitigation Plan (ADMP) Application shall be submitted to and approved by the District prior to start of project construction.

Staff Verification: Condition Satisfied. A FDP was approved by AQMD on June 27, 2019. Developer and Contractor acknowledge the need to comply with Rules 223, 223.1, and 223.2 concerning fugitive dust and asbestos.

29. Project construction may involve road development and shall adhere to District 224 Cutback and Emulsified Asphalt Paving Materials and the county ordinance concerning asbestos dust.

Staff Verification: Condition Satisfied. The Developer and Contractor acknowledge the condition.

30. Burning of wastes that result from Land Development Clearing must be permitted through the District. Only vegetative waste materials may be disposed of using an open outdoor fire.

Staff Verification: The developer and contractor acknowledge this condition. The project has not and will not involve the burning of wastes.

31. The District's goal is to strive to achieve and maintain ambient air quality standards established by the United States Environmental Protection Agency and the California Air Resources Board and to minimize public exposure to toxic or hazardous air pollutants and air pollutants that create unpleasant odors. The following are measures used to reduce impacts on air quality from equipment exhaust emissions:

Heavy Equipment and Mobile Source Mitigation Measures.

Use low-emission on-site mobile construction equipment.

Maintain equipment in tune per manufacturer specifications.

Retard diesel engine injection timing by two to four degrees.

Use electricity from power poles rather than temporary gasoline or diesel generators.

Use reformulated low-emission diesel fuel.

Use catalytic converters on gasoline-powered equipment.

Substitute electric and gasoline-powered equipment for diesel powered equipment where feasible.

Do not leave inactive construction equipment idling for prolonged periods (i.e., more than two minutes).

Schedule construction activities and material hauls that affect traffic flow to off-peak hours.

Configure construction parking to minimize traffic interference.

Develop a construction traffic management plan that includes, but is not limited to: Providing temporary traffic control during all phases of construction activities to improve traffic flow; Rerouting construction trucks off congested streets; and provide dedicated turn lanes for movement of construction trucks and equipment on and off-site.

Staff Verification: The developer and contractor acknowledge this condition.

32. Prior to construction/installation of any new point source emissions units or non-permitted emission units (i.e., gasoline dispensing facility, boilers, internal combustion engines, etc.), authority to construct applications shall be submitted to the District. Submittal of applications shall include facility diagram(s), equipment specifications and emission factors.

Staff Verification: The developer and contractor acknowledge this condition.

Planning Services

- 33. A final subdivision map shall not be recorded until an El Dorado Irrigation District (EID) Water Meter Award Letter of similar document has been issued for all of the lots included in the final map, and a copy filed with the Planning Services.
 - Staff Verification: Condition Satisfied. The EID Water Meter Award Letter has been secured for this subdivision. The project has been granted 18.8 Equivalent Dwelling Units (EDU's) of water, 28.2 EDU's of recycled water, and 47 EDU's of wastewater. Therefore, each of the lots will be adequately served by water and wastewater utilities as provided by EID.
- 34. The applicable conditions of the development plan shall be satisfied prior to recordation of the final map.
 - Staff Verification: Condition Satisfied. The number of lots within this phase (47-lots) is consistent with the approved tentative map. No modifications are being proposed in conjunction with this phase.
- 35. Prior to final map approval, an acoustical analysis shall be conducted and submitted by a qualified acoustical consultant to the Planning Services which identifies that recommended measures to shield noise to outdoor activity areas of affected lots have been employed as per Policy 6.5.1.1 of the General Plan.
 - Staff Verification: This condition is not applicable to this phase of development. Due to its location within the confines of the custom area, there are no lots within this phase that would be exposed to transportation-generated noise levels requiring mitigation, and an acoustical analysis is deemed to be not necessary.
- 36. Residential lots located on the border of the Green Springs Ranch shall not exceed a 3:1 ratio of lot frontage to lot depth, as noted in the County Design and Improvement Standards Manual.
 - Staff Verification: This condition is not applicable to this phase of development. There are no lots bordering Green Springs Ranch within this phase.
- 37. Where the subdivider is required to make improvements on land which neither the subdivider not the County has sufficient title or interest to make such improvements, prior to filing of any final map or parcel map, the subdivider shall submit to the Planning Director for approval.
 - a) A legal description prepared by a civil engineer or land surveyor of the land necessary to be acquired to complete the off-site improvements.
 - b) Improvement plans prepared by a civil engineer of the required off-site improvements.

c) An appraisal prepared by a professional appraiser of the cost of land necessary to complete the off-site improvements.

Prior to the filing of the final map, the subdivider shall enter into an agreement pursuant to Government Code Section 66462.5 to complete the required off-site improvements including the full costs of acquiring any real property interests necessary to complete the required improvements.

In addition to the agreement, the subdivider shall provide a cash deposit, letter of credit, or other acceptable surety in an amount sufficient to pay such costs including legal costs subject to the approval of County Counsel.

Staff Verification: Condition Satisfied. All off-site improvements required to accommodate this phase are in place.

<u>Conditions</u> – Development Plan for Serrano Village K1 & K2

1. The Development Plan permits the following:

A tentative subdivision map creating 165 residential lots, ranging in size from 17,700-square-feet to 59,985-square-feet, golf course lots totaling 0.29-acre, and open space lots totaling 44.59-acres.

Staff Verification: Condition Satisfied. The number of lots within this phase (47-lots) is consistent with the approved tentative map.

2. Minor modifications to the planned development shall be reviewed by the Deputy Director of Planning and then placed on the Planning Commission consent agenda to be reviewed as necessary.

Staff Verification: Condition Satisfied. No minor modifications are being proposed in conjunction with this phase.



		DETTE	
This serves as an award for:	DS0821-20	6	Date: 08/05/2021
SUBDIVISION	☐ PARCEL S	PLIT	OTHER
APPLICANT/S NAME AND ADDI	RESS	PROJECT N	AME, LOCATION & APN
Serrano Associates, LLC	!	<u>Serrano V</u>	illage K1/K2 Unit 4
4525 Serrano Parkway, S	uite 100	north of	Greenview Dr, EDH
El Dorado Hills, Ca 957	62	Mother APN	:_123-500-001 and a
		portion c	of 123-630-008
This METER AWARD LETTER is Note : If the agent is making the app			,
SUBDIVISION - Applicant	has met the follow	ing requireme	ents:
1. District has approved the fir	nal Facility Plan Re	port.	
2. Applicant submits verification	on of a valid Tenta	tive Parcel Ma	up from the County/City.
 Applicant has satisfied all a requirements. 	applicable engineer	ring, environm	nental, right-of-way, and bonding
 Applicant has paid all appl Segregation Fees if applicab 		vastewater fee	es, connection charges, and Bond
5. Applicant has satisfied all o	ther District require	ements.	
PARCEL SPLIT - Applican	at has met the follow	wing requirem	ents for a Parcel Split:
1. Applicant submits Facility I	mprovement Letter	r.	
2. Applicant completes Water	Service Applicatio	n form.	
3. Applicant submits verificati	on of a valid Tenta	tive Parcel Ma	ap from the County/City.
4. Applicable water/wastewater	er connection fees p	oaid.	
5. Applicant pays Bond Segre	gation Fees; if appl	icable.	
6. Bond Requirements (e.g. Pe	erformance/Guaran	tee) have been	met if applicable.
The District hereby grants this av	vard for:		
WATER: 18.8 EDUs (Equivalent I	Owelling Unit).		
RECYCLED WATER: 28.2 EDUs	(Equivalent Dwell	ing Unit).	
WASTEWATER: 47 EDUs (Equiv	alent Dwelling Uni	it).	
Project No. / Work Order No: Service Purchase Project No.:	3248DEV 3541SP	908274	
Please Note: Building Permits will not be installed until the final map assigned and a release has been obta notify the District upon final map. ***********************************	has been approved ined from EID Insp	d, new parcel a pection. It is the	numbers and addresses have been e property owner's responsibility to
Applicant has read the above information	n and acknowledges r	eceipt of a copy	of this Meter Award Letter.
Manatonard		Sport	Lest .
Owner/Applicant Signature	De	velopment Sei	rvices

TM-F21-0005 Exhibit G: Meter Award Letter for Serrano Village K1 & K2, Unit 4