2021 REDISTRICTING

El Dorado County Public Meeting #3 October 14, 2021 6:00 PM


WELCOME!

OUR AGENDA FOR TODAY:

- Introduction: What is redistricting?
- Process Overview: Timeline for drawing a new map
- 4 Map Alternatives
- Questions/Discussion

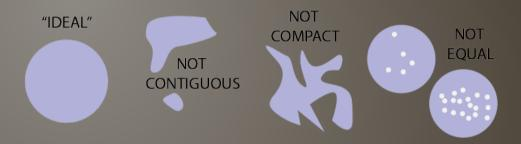
WHAT IS REDISTRICTING?

- The United States Constitution requires a count every ten (10) years of everyone residing in the United States.
- After the Census, district boundaries are redrawn to ensure that districts are substantially equal in population.
- In El Dorado County, this process is conducted for Board of Supervisors Districts – those that represent you locally.



MAPPING FACTORS IN ORDER OF PRIORITY:

- 1. Geographic contiguity
- 2. Geographic integrity of neighborhoods and local communities of interest.
- 3. Geographic integrity of cities or census-designated places.
- 4. Natural and artificial barriers, including streets and boundaries of the county when practicable.
- Boundaries should be easily identifiable and understandable by residents, and bounded by natural and artificial barriers.
- 6. Geographical compactness.

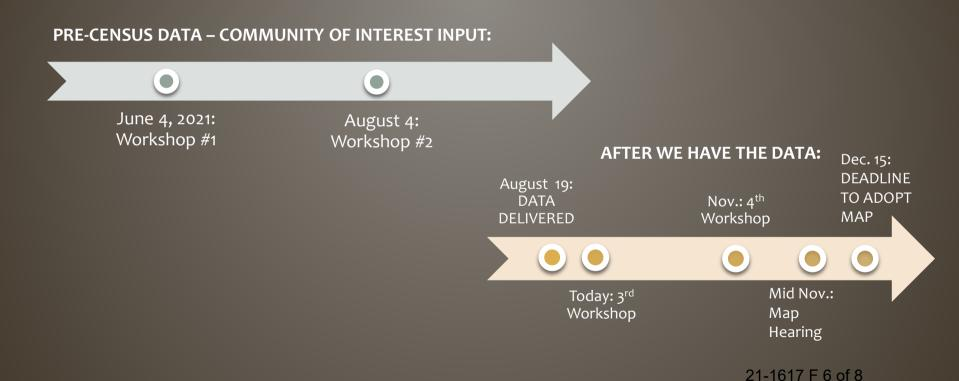


OTHER RULES:

- District boundaries must comply with the United States Constitution, the California Constitution, and the federal Voting Rights Act of 1965.
- Lines CANNOT be drawn for the purpose of favoring or discriminating against a political party.
- Additional criteria can be considered, as long as they are not in conflict with or outweigh the criteria required by the State and Federal laws.



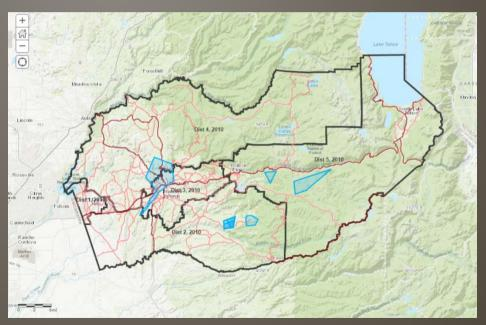
PROCESS TIMELINE



MAP ALTERNATIVES

Map Demonstration:

- 1. City Based Map
- 2. CSD Based Map
- Communities of Interest Based Map
- 4. Community Region Based Map



PUBLIC INPUT AND DISCUSSION

